

Council

Members of the council are hereby summoned to attend the meeting of the council to be held in the council chamber, City Hall, Norwich, on

Tuesday, 12 March 2024

19:30

Agenda Page nos 1 **Lord Mayor's announcements** 2 **Declarations of interest** (Please note that it is the responsibility of individual members to declare an interest prior to the item if they arrive late for the meeting) 3 **Public questions/petitions** To receive questions / petitions from the public which have been submitted in accordance with the council's constitution. 5 - 20 4 **Minutes** To approve the accuracy of the minutes of the meeting held on 21 February 2024.

5 Questions to cabinet members

(A copy of the questions and replies will be available on the council's website prior to the meeting)

6 Corporate Plan 2024-2029

21 - 102

Purpose - To consider the new draft corporate plan 2024-2029.

7 Adoption of the Greater Norwich Local Plan

103 - 208

	Purpose - To consider the outcome of the examination into the Greater Norwich Local Plan (GNLP) and to adopt the Greater Norwich Local Plan.	
8	Pay Policy Statement 2024-25	209 - 222
	Purpose - To approve the council's pay policy statement for 2024/25.	
9	Treasury Management Quarter 3 Review Report 2023-24	223 - 232
	Purpose - This report sets out the Council's Treasury Management performance for the first nine months of the financial year to 31 December 2023.	
10	Funding Approval for Three Carbon Reduction Projects	233 - 238
	Purpose - This report advises the council on actions undertaken to deliver on the climate agenda. It keeps members appraised on the recently submitted bid to improve the energy efficiency of the council's housing stock. Also due to recent news of a successful solar panel bid and the identification of opportunities to obtain grant funding for an energy heat network business case, delegated authority is being sought to progress with the development of the business case during the pre-election period.	
11	Adjustment to the 2024-2025 budget and capital programme	239 - 242
	Purpose - To consider approving adjustment to the 2024-2025 budget and capital programme.	
12	Motions	
	To consider motions for which notice has been given in accordance with the council's constitution.	
12(a)	Motion - Scrap CIL ECR for private developers	243 - 244
12(b)	Motion - Multi-faith working	245 - 246
12(c)	Motion - Anglia Square (To follow)	
12(d)	Motion - Democratic models of governance	247 - 248
12(e)	Motion - Norwich Nature Networks	249 - 252
12(f)	Motion - The future of Anglia Square (To follow)	

Sam Von

Sameera Khan

Interim Head of Legal and Procurement (Monitoring Officer)

For further information please contact:

Lucy Palmer, democratic team leader t: (01603) 989515 e: lucypalmer@norwich.gov.uk

Democratic services City Hall, Norwich, NR2 1NH www.norwich.gov.uk

Date of publication: Monday, 04 March 2024

Information for members of the public

Members of the public and the media have the right to attend meetings of full council, the cabinet and committees except where confidential information or exempt information is likely to be disclosed, and the meeting is therefore held in private.

For information about attending or speaking at meetings, please contact the committee officer above or refer to the council's website



If you would like this agenda in an alternative format, such as a larger or smaller font, audio or Braille, or in a different language, please contact the committee officer above.



Item MINUTES

Budget Council

19:30 to 21:50 21 February 2024

Present: Councillors Ackroyd (Deputy Lord Mayor), Calvert, Carrington, Catt,

Champion, Davis, Driver, Everett, Fox, Francis, Fulton-McAlister, Galvin, Giles, Hampton, Hoechner, Huntley, Jones, Kendrick, Kidman,

Lubbock, Maguire, Oliver, Osborn, Packer, Padda, Peek, Price, Prinsley, Sands (M), Sands (S), Schmierer, Stonard, Stutely, Thomas

(Va), Thomas (Vi), Worley and Young.

Apologies: Councillors Wright (Lord Mayor) and Haynes

1. Lord Mayor's Announcements

There were no Lord Mayor's announcements.

2. Declarations of Interest

Councillors Calvert, Driver, Kendrick, Kidman, Peek, Price, Oliver and Stonard declared pecuniary interests in item 6 (below), the council's provisional 2024 -2025 budget and medium-term financial strategy and had received full dispensations from the monitoring officer to remain in the room for the discussion and vote on the item.

3. Questions from the public / petitions

The Deputy Lord Mayor announced one public question had been received within the provisions of Part 3 of the council's constitution.

Question 1 – Communal heat pumps

Ms Morwenna Hitch, asked the cabinet member for climate change the following question:

"As part of work to decarbonise properties owned and managed by the council, will communal heat pumps be considered for areas where multiple residential properties on the same road are owned by the council?"

Councillor Hampton, the cabinet member for climate change, gave the following response:

"The council is committed to decarbonising the homes that it manages and already has sought to replace failed gas and solid fuel heating appliances with low-carbon alternatives where they are suitable for the property type.

A number of factors influence the type of low-carbon systems that are installed, these include:

- The number, location and tenure of homes.
- The expected remaining life of the home.
- The suitability of the property for installation of larger heat emitters, pipework and a heat interface unit.
- The available space for the communal heating arrangements and the level of resilience required to provide continuous heat.
- The condition and remaining life of existing heating equipment.

Hybrid systems are currently being installed in a number of homes, where the domestic hot water has been decarbonised through the installation of an air source heat pump water heater, with space heating now provided through efficient electric heating. The council will continue to engage with manufacturers and monitor the availability and reliability emerging technologies to ensure we provide affordable, low-carbon heat in the homes that we manage."

Ms Hitch confirmed that she did not have a supplementary question.

4. Minutes

RESOLVED to approve the minutes of the meeting held on 30 January 2024.

5. Local Council Tax Reduction Scheme 2024-2025

Councillor Giles moved and Councillor Carrington seconded, the recommendations as set out in the report.

Following further debate, it was:

RESOLVED, unanimously,

To:

- 1) retain a maximum 100 per cent Local Council Tax Reduction Scheme (LCTRS) for working age recipients.
- 2) make the following changes to the LCTRS for 2024/25 by continuing with the 2023/24 scheme with the following annual modifications:
 - a) to uprate the relevant applicable amounts for 2024/25 and future years by the preceding September Consumer Price Inflation figure;
 - b) to make changes for working-age customers which align with pensioner prescribed changes annually for 2024/25 and future years;
 - c) to change the scheme annually in accordance with any Prescribed Regulation changes;

- d) to retain the £3 + or tolerance level for changes in income for 2024/25 and future years;
- e) to uprate the level of income brackets used to decide non-dependant deductions and level of non-dependant deductions by the preceding September CPI figure;
- f) to increase the level of income brackets used to decide entitlement to second adult reduction by the preceding September CPI figure; and
- g) to retain the maximum household capital limit of £16,000 for 2024/25 and future years.

6. The Council's Provisional 2024-2025 Budget and Medium Term Financial Strategy

(Councillors Calvert, Driver, Kendrick, Kidman, Peek, Price, Oliver and Stonard had declared interests in this item.)

Councillor Kendrick moved and Councillor Jones seconded the recommendations as set out in the report.

The below amendment had been received from Councillor Osborn which was accepted by the proposer, and circulated before the meeting:

		Description	Additions £000	Reductions £000
1.	Affordable warmth and climate emergency (HRA revenue)	The cross party scrutiny review 'Warm, low bills, no carbon: a plan for Norwich's council homes' of 23/11/23 identified 21 proposed actions for the council to consider in order to progress towards its stated policy intention of net zero from its own activities by 2030 and net zero for Norwich by 2050. The actions proposed by the cross-party scrutiny task and finish group are designed to future-proof council housing stock, and to help reduce council tenants' energy bills.	160	160
		We have noted and welcome the additional resources of £160k for climate change, on an on-going basis which was set out in the administration's General Fund budget proposals.		
		We also welcome the oral update given to cabinet in response to the task and finish group recommendations by Cllr. Jones and Cllr. Hampton which set out their broad		

	Description	Additions £000	Reductions £000
	agreement to many of the measures proposed.		
	However, we do not believe that the additional resources in the administration's budget provides sufficient targeted resources to deliver the improvements necessary for the council's own housing stock, which can provide benefits for tenants by reducing their energy bills.		
	We are proposing that a sum of £160k on an ongoing basis is also made available from HRA resources to support the implementation of measures in the same or similar way as envisaged for the General Fund. We would also encourage that for both the General Fund and the HRA resources there is a focus on leveraging additional funding to support these costs. Providing this additional capacity will also mean that the Environmental Strategy team has more capacity to tackle carbon emissions across the city, not just in the council's housing stock.		
	We have confirmed with the Director of Housing and Communities and the Council's Interim CFO that permanent budget provision can be identified within the HRA to support this level of expenditure.		
2. Four yearly elections cycle (General Fund revenue)	The Council currently elects in thirds, meaning that for 3 years, the council will hold an election in each ward for one of three seats. In the fourth year, County Council elections take place. In addition, the Council runs general elections, referenda and the Police and Crime Commissioner Elections on behalf of third parties.		
	An increase in postal votes and venue hire rates has been noted. Postage and printing costs were a particular challenge in 2023 due to increasing size of poll cards and inflationary uplifts in costs - some of these costs can be seen in the budget growth for elections staff and postage within the administration's budget.		

Description	Additions £000	Reductions £000
However, the Council can make savings if it were to switch to 4 yearly elections.		
On the assumption that elections for other bodies would take place in years other than the NCC elections or be fully funded, the estimated cost of an all-out NCC election is £300k and this cost can be spread over a four-year period using the existing elections reserve (i.e. c£75k per annum)		
The current budget provision for elections, is c£165k. and therefore overall an annual saving in the region of c£90k is possible by maintaining an ongoing budget of £75k per annum which is placed into the reserve; in years when an election occurs 75% of the costs can be drawn from the reserve and combined with that years base budget this will provide a budget of £300k to meet the estimated cost of the election.		
To the extent that there are unforeseen additional expenditures for example if there were to be a need for by election in any particular year this could be met from within the overall elections reserve or as a call on the council's general contingency.		
On the advice of the Monitoring Officer, we understand that to move to a 4-yearly election cycle, the Full Council would need to separately resolve to do so outside of the budget setting meeting and then undertake a boundary review which would need to be concluded in sufficient time before the election. The law does not allow the first year of a District moving to a 4 yearly election cycle to take place in the same year as County Council elections, so the first opportunity to do this would be in 2026.		
We therefore propose that Council agrees to consider the case for moving to four yearly elections at a future meeting convened solely for that purpose in accordance with the Local Government and Public Involvement in Health act 2007 (S33)		

		Description	Additions £000	Reductions £000
3.	3. Community Centres energy efficiency measures (General	Community Centres are owned by the city council but operated and managed by community groups that meet their own energy costs. These centres provide essential community-based services and activities for residents.	400	(200)
	Fund capital)	Recent increases in utility costs have impacted these groups' ability to maintain cost effective services and have potentially put at risk some of those vital services.		
		We believe that the council should assist in reducing the liabilities faced by these groups and, at the same time, contribute to the achievement of the net zero goal for the council's own properties and activities by 2030.		
This could be a range of improtent the installation dependent on the state of the could be a range.	This could be achieved by implementing a range of improved insulation measures or the installation of alternative energy sources dependent on the centre's energy efficiency characteristics.			
	We believe that a capital budget of £400k would provide an initial investment to implement both alternative methods of improving energy efficiency but also provide a trial for the use of Community Municipal Investment Bonds (CMIB). In 2023 the Green Finance Institute presented to the Scrutiny Committee and described how a CMIB worked; they advised of other council's that had successfully adopted them and advised that a small trial scheme would be a good place to test the appetite for such a scheme in Norwich.			
		presented to the Scrutiny Committee and described how a CMIB worked; they advised of other council's that had successfully adopted them and advised that a small trial scheme would be a good place to test the appetite for such a scheme in		
		We believe that the community groups utilising the community centres will be strong partners and advocates for measures which ultimately will improve the energy efficiency of the council's assets and at the same time reduce their own running costs to support their on-going viability. This will support diverse populations, diverse activities and ultimately also encourage		

Description	Additions £000	Reductions £000
adoption of low carbon systems, allowing the council to become a leader in this field in communities. Fuel costs look set to rise and the council will have to continue to replace heating systems as they become obsolete, so this also represents a saving.		
We have initially assumed therefore that half of the cost could be met by investigating and launching a CMIB for Norwich as has been adopted by several other councils. The remaining 50% (£200k) would be met from the council's capital resources. The council's interim CFO has confirmed that there are capital resources available to support this match funding if approved. The exact phasing of that expenditure to be determined and added to the capital programme once the business case has been prepared and the timeframe for issuance of a CMIB determined.		

The following amendment was received from Councillor Lubbock, and had been circulated before the meeting, and had also been accepted by the proposer:

	Description	Additions £000	Reductions £000
1. Provision of visitor and other information (General Fund revenue)	which consumers access visitor information have changed dramatically One-off		
	Whilst the Internet is the primary medium for gathering information previsit, one size does not fit all - some studies have shown that tourists perceive information coming from other tourists as being more trustworthy, while others have shown that both official channels and user generated content have a similar influence on tourists'		
	decisions. It is also clear that tourists plan their trips less, postpone decisions until they are on the trip and look for more information at destinations. Therefore, the success of destinations will depend on their ability to provide the information that tourists need at any moment by adopting the most appropriate tools.	100 Permanent FYE	Additional savings 40 Budget growth
	We understand that Visitor Information Centres (VIC) have a number of fixed cost elements and also that there may be opportunities for some supplementary income streams such as in-centre advertising or concessions to offset costs. However, VICs can be a		Income from advertising

Description	Additions £000	Reductions £000
source of civic pride and can also deliver significant value to communities.		
The need to deliver dynamic information in-destination is also something highlighted by residents and others to promote Norwich as a place of cultural interest and excellence; we are proposing that an options appraisal is carried out to inform the most appropriate way of delivering, in conjunction with partners, an efficient and effective information service appealing across a broad range of audiences.		
In discussion with the council's interim CFO an estimated provision of £5k has been identified from one-off reserves to undertake a business case aimed at understanding the content that is required to appeal to visitors and maximise the benefits gained as well as identifying sources of income from sponsorship or advertising to partly support the on-going costs of this activity.		
Additional on-going costs will be met through the identification of additional permanent savings and the use of the additional grant received at the final settlement.		

The below amendment was received from Councillor Davis, which had been circulated before the meeting, and had also been accepted by the proposer:

	Description	Additions £000	Reductions £000
1. Reduction in temporary accommodati on costs (one-off feasibility study from general fund reserves and	The costs of placing people in temporary accommodation continues to rise and put pressure on the council's limited resources. The quality of some temporary accommodation and the impact that poor quality accommodation can have on the quality of life and life chances of those placed there also cannot be underestimated. One of the ways that these issues can be	10 One off	
then potential capital investment)	addressed is through the council providing its own accommodation to reduce the costs of private sector temporary accommodation or other expensive placements such as B&B or hotels.		
	There are several approaches that the council could take to acquiring suitable accommodation for temporary accommodation for example through the purchase of modular accommodation which can be obtained to Passivhaus standards and placed on land owned by the council on a meanwhile basis or through the purchase of street properties where they provide value for money.		
	To ensure that the most appropriate approach is adopted it is proposed that an initial feasibility study is commissioned from one-off resources and that this is used to inform a business case for the development of options. The business case should set out a timeline and action plan.		
	It is also felt that this area should be the subject of a scrutiny review who could explore the wider issues associated with temporary accommodation and make recommendations for cost effective solutions considering the feasibility work commissioned including the action plan.		
	The review should consult with and seek the views of councillors, service users and		

	Description	Additions £000	Reductions £000
	organisations within Pathways and the Financial Inclusion Consortium to the scrutiny review of temporary accommodation.		
	The council's interim CFO has confirmed that one-off resources for a feasibility study can be met from reserves and any future capital investment would be subject to the approval of a full business case which would identify funding options.		
2. Licensing services (General Fund	Licensing and enforcement activities maintain the safety of consumers including those who use bars, restaurants live in HMO's or use taxis to name a few.	150 One-off	
revenue)	We would like to explore ways in which licensing and enforcement activity can be increased to improve the safety of and reassure consumers.		
	However, we do understand that the digitalisation of regulatory services, which is currently being undertaken, is expected to identify opportunities for efficiencies and that further work will be necessary to identify actions which could also improve the performance and capacity of those services.		
	We are therefore proposing that one-off resources of £150,000 are made available to take forward some immediate work in this area and to understand the impact of the actions already in train.		
	We also believe that when this work has concluded this could be an area where a scrutiny review could add further insight.		
	As part of the scrutiny review councillors, private hire operators, Hackney drivers and licensed premises managers/staff should be consulted and asked to input on any licensing or other policy changes that might be helpful.		

	Description	Additions £000	Reductions £000
3. Income generation from wedding venue hire (General Fund revenue)	We are aware that the council is exploring the best way to maximise the benefits from all its assets. We believe that there are income generating opportunities that can be obtained from further hiring of spaces and providing supporting services across a range of city council assets; such opportunities could for example include wedding services. We would propose that a small sum is made available to specifically explore the opportunities for commercial activities as a strand of the asset reviews being undertaken and to gauge the interest in those services to give them the best chance of success. The council's interim CFO has confirmed that one-off resources for a feasibility study can be met from reserves and that activities which generate sufficient income to recover costs and deliver additional revenue can be taken forward on a case-by-case basis.	5 One off	

Following debate, it was:

RESOLVED, with all 37 members present voting in favour (Councillors Ackroyd, Calvert, Carrington, Catt, Champion, Davis, Driver, Everett, Fox, Francis, Fulton-McAlister, Galvin, Hampton, Hoechner, Huntley, Jones, Kendrick, Kidman, Lubbock, Maguire, Oliver, Osborn, Packer, Padda, Peek, Price, Prinsley, Sands (M), Sands (S), Schmierer, Stonard, Stutely, Thomas (Va), Thomas (Vi), Worley and Young) to:

A) To approve Cabinet's recommendations of 7 February 2024 for the 2024/25 financial year:

General Fund

- 1) The council's net revenue budget requirement as £24.232m for the financial year 2024/25 including the budget allocations to services shown in and the growth proposals set out in Section 2.
- 2) An increase to Norwich City Council's element of the council tax of 2.99%, meaning that that the Band D council tax will be set at £297.22 (Section 2, paragraph 2.15) with the impact of the increase for all bands shown in Section 2,

Appendix 2 (D).

- 3) The prudent minimum level of reserves for the council as £5.4 million (Section 2, paragraph 2.35).
- 4) The following additional Council Tax premiums be applied as soon as practicable (Section 2, paragraphs 2.21-2.25) in line with the Levelling Up and Regeneration Act 2023:
 - 100% premium for second homes with effect from 1 April 2025,
 - 100% premium for properties which have been empty and unfurnished for a period of between 1 and 5 years from 1 April 2024.
- 5) Delegation to the chief finance officer (S151 Officer) in consultation with the portfolio holder for resources inclusion of any minor changes consequent on the final local government settlement or additional grant allocations.
- 6) Delegate to the chief finance officer (S151 Officer) the approval of technical virements for general fund, housing revenue account and capital budgets, to make budget transfers where there is no underlying change in the budget intention.

Housing Revenue Account

- 7) The proposed Housing Revenue Account gross expenditure budget of £72.867m and gross income budgets of £82.969m for 2024/25 (Section 3, paragraph 43).
- 8) The use of £10.045m of the £10.102m estimated surplus HRA general reserves to make a revenue budget contribution towards funding the 2024/25 HRA capital programme (Section 3, paragraph 43).
- 9) A 7.7% increase in dwelling rents for 2024/25, in accordance with the government's Rent Standard. This will result in an average weekly rent increase of £6.91 for Norwich social housing tenants (Section 3, paragraphs 48 to 55).
- 10) That garage rents increase by 7.7%, based on CPI in September 2023 plus 1% (Section 3, paragraph 53).
- 11) That the setting of tenants' service charges is delegated to the Executive Director of Housing & Community Safety in consultation with the portfolio holder for Housing after engagement with tenant representatives (Section 3, paragraph 54)
- 12) The prudent minimum level of Housing Revenue Account reserves as £5.8m (Section 3, paragraph 70 and table 3.4).

Capital and Commercial Strategy

13) The proposed general fund capital programme 2024/25 to 2028/29 (2024/25: £31.139m; 5 years: £47.108m) and its method of funding as set out in Section 4,

- table 4.2, table 4.4 and Appendix 4 (B).
- 14) The proposed HRA capital programme 2024/25 to 2028/29 (2024/25: £41.107m; 5 years: £180.500m) and its method of funding as set out in Section 4, table 4.2, table 4.5 and Appendix 4 (B).
- 15) The capital strategy, as required by CIPFA's Prudential Code.
- 16) Delegating to Cabinet, approval to include in the capital programme, additional capital schemes funded wholly by grant where it meets the Council's aims.
- 17) Delegating to the chief finance officer in consultation with the executive director of development and city services, approval of adjustments to the 2024/25 and future capital programmes to reflect the funding requirements of projects funded from the Towns' Deal.

Treasury Management Strategy

- 18) The borrowing strategy 2024/25 through to 2028/29 (Section 5, paragraphs 5.25 to 5.29).
- 19) The capital and treasury prudential indicators and limits for 2024/25 through to 2028/29 contained within Section 5 including the Authorised Borrowing Limit for the council.
- 20) The Minimum Revenue Provision (MRP) policy statement contained in Appendix 5 (Section 5)
- 21) The (financial) Investment Strategy 2024/25 including changes to counterparty limits.

Summary of key financial indicators

- 22) Indicators for 2024/25 through to 2028/29 as contained in section 5
- **B)** To approve amendments recommended by Cabinet at the meeting on 7 February 2024:
- 23)Increase the funding for the play area improvement programme by £1.1m over the period 2024/25 to 2026/27.
- 24) Increase the funding in 2024/25 for the improvement of the changing pavilions at Eaton Park by £0.3m.
- 25) Increase the funding for Sloughbottom park by £0.85m.
- C) To approve that the total of all the precepts of the collection fund is calculated in accordance with Sections 32-36 of the Local Government Finance Act 1992 as amended by the Localism Act 2011(as shown in Annex B) taking into account precepts notified by Norfolk County Council and the Office of the Police & Crime

Commissioner for Norfolk.

- **D)** To approve the budget amendments:
- 26) The addition of £160,000 to the 2024/25 HRA revenue budget on an on-going basis to address climate change needs within the HRA.
- 27) The Council agrees to consider an option to move to four yearly elections at a future council meeting convened solely for that purpose.
- 28) The inclusion of £400,000 to the council's general fund capital programme (2024 2029) to support investment in energy efficiency measures in the council's community centres. Funding for half of the cost to be generated through the issuance of Community Municipal Investment Bonds.
- 29)The development of a visitor information business case to inform future provision. The business case to be funded from £5,000 of one-off resources with on-going provision of £100,000 being added to the 2024/25 general fund revenue budget to support and implement the outcomes from the business case.
- 30) The use of £10,000 of one-off resources for a feasibility study to inform future capital investment in measures to reduce the on-going costs of temporary accommodation. Measures would be subject to the approval of a full business case including the identification of funding options.
- 31)The use of £150,000 of one-off resources are made available to support increased licensing and enforcement activity.
- 32) The use of £5,000 of one-off resources for a feasibility study to inform opportunities for income generation opportunities from the use of city hall or other suitable venues including in particular the provision of wedding services.
- 33)To ask the Scrutiny Committee to include a review of Temporary Accommodation in their work programme.

(The Lord Mayor closed the meeting

LORD MAYOR





Committee name: Council

Committee date: 12/03/2024

Report title: Corporate Plan 2024-2029

Portfolio: Councillor Stonard, Leader of the Council

Report from: Interim Executive Director of Housing and Community Safety

Wards: All Wards

OPEN PUBLIC ITEM

Purpose

To consider the new draft corporate plan 2024-29.

Recommendation:

It is recommended that council agree 'We are Norwich' – the draft corporate plan 2024-29 – and that it is formally adopted.

Policy framework

The council has five corporate priorities, which are:

- People live independently and well in a diverse and safe city.
- Norwich is a sustainable and healthy city.
- Norwich has the infrastructure and housing it needs to be a successful city.
- The city has an inclusive economy in which residents have equal opportunity to flourish.
- Norwich City Council is in good shape to serve the city.

This report incorporates the ambition of all of the above under a new set of priorities that have emerged following a full and extensive period of consultation with both internal and external stakeholders: They are:

- A Prosperous Norwich
- A Fairer Norwich
- A Climate Responsive Norwich
- A Future-Proof Norwich
- An Open and Modern Council

Report details

- 1. This report seeks council agreement to 'We are Norwich' the draft corporate plan 2024/29 and its full adoption as the vision, priorities and outcomes to be achieved for and by Norwich City Council over the next five years. The plan "We are Norwich" is attached at appendix 1; a working draft of priorities which will inform the business planning process is shown at appendix 2; data and evidence about Norwich which supports the plan's context is at appendix 3; an Equality Impact Assessment (EQIA) is at appendix 4; an Engagement Report summarising the consultation process and the feedback received is at appendix 5; and the independent consultant's summary of findings from our engagement with residents and stakeholders is at appendix 6.
- 2. The plan was considered by your scrutiny committee on Thursday 29 February and at cabinet on 6 March. As the deadline for submission of papers for cabinet and for today's council meeting occurred prior to the scrutiny meeting and cabinet meeting respectively, it has not been possible to include recommendations from either in today's papers. Rather, recommendations will be tabled at your meeting today.
- 3. To assist with the development of the plan and to bring independence to the consultation process, we worked with strategy experts Inner Circle Consulting (ICC) and public engagement specialists Collaborate CIC to carry out the considerable independent public and stakeholder consultation that underpins the plan.
- 4. A number of key objectives have guided the development of the plan. These include the ambition to create a plan that:
 - Responds to the ambitions and feedback of the people of Norwich.
 - Is accessible to the people of Norwich.
 - Provides a clear vision and priorities understood by residents, partners and our workforce.
 - Enables the council to adapt to changing circumstances, while remaining focused on the outcomes it needs to achieve.
- 5. Supporting the above, a programme of consultation took place across Norwich during November and December 2023 (this is detailed in items 20 to 43). Over 900 individuals and organisations were engaged as part of the process, including Norwich residents and tenants' groups, councillors and officers, voluntary sector and community organisations, and local businesses and business networks.
- 6. A specific focus of the consultation was to hear from those priority groups identified in the council's new Equality, Diversity and Inclusion Strategy, for example, by focusing street engagement interviews in the Mile Cross and Earlham areas and holding roundtable sessions and one-to-one interviews with voluntary and community organisations representing relevant groups.
- 7. The draft corporate plan's contents are wholly developed from the priorities and challenges raised during the engagement process.

- 8. The extent of this consultation and its predominance in informing the plan's content was purposeful, driven by an ambition for the people of Norwich to engage with the plan and shape the future; to inspire collegiate and collaborative working as the plan is realised (with stakeholders and local communities); and to deliver a plan that the council's workforce understands and through which they feel empowered and enabled.
- 9. As such, the plan focusses on the outcomes the council and Norwich communities want to achieve. Outputs which describe how the council will achieve those outcomes will be considered under the business planning process and be informed by the working draft of priorities shown at appendix 2. Business planning components of the plan will sit in a separate document. The process is outlined in items 15-19.
- 10. This approach has enabled a plan that can be better understood by those we work with and for, as well as those who work for us.

The draft plan

- 11. In their consideration of the new draft plan as it appears at appendix 1, members are asked to note that:
 - This version of the plan may be subject to change following the recommendations of your scrutiny committee and cabinet, and any comments received at your meeting today.
 - Some pages of the plan will feature photographs of people from across the city and council, with the aim of helping the people of Norwich "see and feel" the city represented in the plan.
 - The version presented in appendix 1 is not designed the layout and formatting are simply to aid understanding. The final plan will be a fully designed document.
 - Accessible formats of the plan including an easy-read version will be developed following agreement of the plan. The plan will also be made available in other languages when requested (using the protocols currently deployed to do this).
- 12. As indicated above, the strength of this new plan is the engagement of Norwich communities in its development. This has included some priorities being highlighted that are not a direct responsibility of the council.
- 13. Rather than focus only on areas where the council is the primary service supplier, the plan proposes that it should use its strong advocacy, influencing, convening and enabling powers to help deliver all of the outcomes the people of Norwich want to see.
- 14. This will require a fully collaborative approach, identifying mutual benefit and interest to foster buy-in and investment, as well as deploying council assets and powers to engage relevant delivery agents. We will work through and with our many partners to achieve this, including the voluntary and community sector, businesses and across the wider public sector system.

Business planning

- 15. As above, the corporate plan (appendix 1) is outcome focussed and does not include detail on activities and outputs. A business plan will be developed, and it is within this that these will be detailed and worked through.
- 16. The planning process for this will be in three parts:
 - The identification and establishment of the internal infrastructure required to support delivery of the corporate plan over the next five years.

This is likely to include areas such as improvements to our use of data, and to how we hear, and use, the views of our communities to inform decision making, enhancing support for service improvement in identified areas and investment in services where needed.

The identification of this internal infrastructure is underway. Recruitment, budgetary and other internal processes will need to be completed before solutions may be embedded.

ii) Cross council work, led by the Senior Leadership Team, to identify the key areas of work required to effectively deliver the outcomes set out in the corporate plan.

This will be undertaken via cross-service workshops based around each corporate plan priority, and smaller task-and-finish groups focused on grouped outcomes. The process will be supported by training on outcome-based planning – supporting colleagues to think differently about how best our services can deliver our priorities – and through challenge from colleagues and partners.

The aim is to develop an agreed set of priority work areas to deliver the outcomes of the plan, but the process will also form part of our work to develop our culture to become an open and modern council, helping colleagues to better understand the needs of residents and the city, and to value partner and colleague input; as well as to recognise the role of partners in our delivery, joining up better across our service areas, and being empowered to take decisions.

Sessions will be held across all directorate areas to explore current resource allocation, seeking to realign resources with the outcomes of the cross-service workshops. This work will inform the budget process for 2025/26 and the rest of the MTFS period.

iii) The development of a new performance framework which effectively measures our progress towards the outcomes set out in the corporate plan and supports internal performance management.

Based on analysis of best practice, we anticipate that the performance framework will look quite different to the current approach. Work is underway to design our preferred route, and the work set out in point (ii) above will inform the content of the new structure.

The new performance framework will be incrementally realised through a phased approach that sees it adopted in stages. This will allow for the framework to be piloted and tested before it goes 'live' and allow for development of the business plan.

We will continue to report against the existing framework until the new one is finalised.

- 17. The process set out above will produce an annual business plan and performance framework for the council covering the corporate plan period 2025-2029, with clear priorities and good quality, regular measurement of progress. Year one (2024/25) will be a transitional one, between the reporting framework we have currently, and the new model.
- 18. The new processes will bring clarity to service areas to enable work and resource planning and will support our aim to manage budgets against corporate priorities; they will also allow sufficient flexibility for the council to influence and/or adjust plans throughout the period if external circumstances change.
- 19. The business plan and performance framework will also represent an important step in our desire to become an open and modern council, ensuring service areas are working together more effectively to deliver for the city, and that we are listening to the people of Norwich, responding dynamically and successfully to what they are telling us.

Consultation overview

- 20. A key objective in producing a new corporate plan was to put the people of Norwich front and centre of its development. This saw a programme of citywide resident and stakeholder engagement across Norwich from October through December 2023.
- 21. The consultation was designed to provide the council with meaningful strategic insights into the priorities and needs of all people across the city this includes all groups cited in the council's new Equality, Diversity and Inclusion Strategy, approved at cabinet in January 2023.

22. Consultation activities included:

- Stakeholder interviews.
- Workshops.
- Panel discussions.
- Focus groups.
- Street outreach.
- Online surveys.
- Data gathered from previous consultations.
- Other extant and relevant data sources.

- 23. Data about the demography of respondents to the consultation was invited voluntarily and then anonymised. This enabled meaningful discussion. As a result, any data gathered cannot be linked to comments and so cannot be used to weight the ideas of any particular audience or group.
- 24. Rather, through the business planning process and the development of the performance framework (that will follow), data the council holds on Norwich communities will be deployed to ensure targeted and specific action in priority areas and amongst priority community groups. Examples of this may include the data held on Reducing Inequalities Target Areas (RITAs) with performance being measured on the council's progress in tackling the issues faced in these locations, and consultation with voluntary and community organisations who are closely working with vulnerable communities.

Consultation detail

- 25. In-depth conversations comprised 26 structured interviews representing business, civil society, and the public, creative and cultural sectors. In addition, there were three focus groups with people from voluntary and community sector organisations (VCSE), as well as creative and cultural organisations, while insights gathered from the council's Community Connectors and Conversation Officers were also considered.
- 26. Within this, VCSE organisations represented the experiences and needs of disabled people, women experiencing domestic violence, refugees, people experiencing housing vulnerability, young people, older people, people using food banks, and some faith groups.
- 27. All participants were invited to be candid, on the basis that contributions would be anonymised and any quotes non-attributable. To facilitate this, no demographic data was captured during this phase of the consultation.
- 28. Our street engagement comprised interviews with 138 people from across the city, with groups and individuals interviewed outdoors and indoors, in cafes, community spaces, and at bus stops, libraries, shops and school gates.
- 29. Some demographic information was recorded for the on-street engagement, but it was not possible to gain comparable demographics across the piece, noting that submission of such information was voluntary.
- 30. However, engagement can be generally described as with more women than men, and more older people (40+) than younger people. This included some sixth-formers, university students, parents of young children and pensioners as well as many working age adults.
- 31. Many of those consulted on-street had some sort of physical or mental health condition, but fewer people had an identified disability; some were experiencing insecure housing or were previously homeless.
- 32. Most interviewees were of White British ethnicity, but people of Polish or other Eastern European backgrounds, and those from African and Asian diaspora origins including migrants and Black British people, were also interviewed.

- 33. In the main, people lived or worked in Norwich, with some commuting in from surrounding districts or counties. As per above, given the limited demographic data, we have not broken-down views by identity or position.
- 34. The public survey included three surveys on Get Talking Norwich: one aimed at council staff, a public survey, and an accompanying map-based survey.
- 35. Norwich City Council staff engagement included three focus groups with staff representing different teams and levels of seniority/tenure; three 'playback sessions' with senior managers; and an all-colleague survey, hosted on Get Talking Norwich and promoted throughout November.
- 36. All participants were invited to be candid, on the basis that all contributions would be anonymised and any quotes non-attributable.
- 37. Insights from previous Community Conversations were also gathered. This included data that has been collated from conversations by Community Connectors and Community Conversation Officers since 2022. The conversations came from six areas:
 - Heathgate / Mousehold / Cowgate
 - Lakenham
 - Mancroft
 - Mile Cross
 - North Earlham
 - West Pottergate / Russell St.
- 38. Consultation with council tenants included a 90-minute focus group with council tenant representatives, all of whom are involved in tenants' associations. In addition, council tenants and people who live in private rented accommodation were consulted during the street engagement activity described above.
- 39. As per above, participants were invited to be candid, on the basis that all contributions would be anonymised and any quotes non-attributable.
- 40. Member and partner consultation comprised four workshops with elected members and one with partners and cabinet. Those unable to attend in person were invited to submit responses by email. The workshops comprised individual group sessions for:
 - Cabinet
 - Labour group
 - Opposition group (Green and Liberal Democrats)
 - City vision partners and cabinet (joint)
 - The Climate and Environment Emergency Executive Panel

Young people

41. As the city's future workers, parents and leaders, it was important to consider the views of young people in shaping the plan.

- 42. The consultation process revealed a growing consultation fatigue developing amongst young people (as well as other consultees). Voluntary and community partners who work with young people recommended that the priorities expressed by young people during the consultation period for the City Vision 2040 were incorporated into the development of the plan.
- 43. How we continue to ensure the views of young people in our city are heard and responded to will be addressed as the business planning process and performance framework are developed. Within these processes lies the opportunity to engage and excite the input of all user groups, ensuring the council is feeding back to people and actively linking the actions to the responses received from consultation.

Data

- 44. The plan details an ambition for the council to be data-driven under its Open and Modern Council theme. Outcomes from this work are listed as delivering:
 - Improved cost-effectiveness, driving better targeted services.
 - Enhanced customer relationships.
 - · People focused, data and insight driven, effective decision-making.
 - A learning, continuously improving, well-run council.
- 45. Anticipating this ambition, the independent engagement consultants also considered the following information and incorporated it into feedback, so helping to shape the plan.
 - Norwich 2040 City Vision
 - Corporate Plan 2022-26
 - Other council policies, plans and strategies
 - Equality Information Reports from 2016-2023; the draft Equality, Diversity and Inclusion Strategy and the public consultation for this strategy
 - The final report of the LGA Corporate Peer Challenge 2023 and the council's response to LGA recommendations
 - Data derived from the Get Talking Norwich engagement platform
 - Budget consultation 2023/24 analysis full report
 - Norwich 2011 to 2021 census overview
 - Norwich headlines March 2023 internal briefing paper
 - Norwich headlines August 2023 internal briefing paper
 - Findings from City Vision 2017-18 engagement exercise
 - Data from the City Vision Youth Conference in May 2018 and the City Vision Youth Survey undertaken in the same year.
 - The final report of the Norwich Good Economy Commission
 - Norwich Reducing Inequality Target Areas analysis of indicators in October 2022 (a Norfolk Office of Data and Analytics (NODA) report)

46. Further and frequentative consultation exercises and iterative data sources (such as complaints data) will be used in the ongoing development of the plan and the business planning process to inform decision-making.

Implications

Financial and resources

- 47. Any decision to reduce or increase resources or alternatively increase income must be made within the context of the council's stated priorities, as set out in its Corporate Plan and budget, noting this new draft corporate plan will replace the previous plan if it is adopted by cabinet and council.
- 48. There are no proposals in this report that would reduce or increase resources. The new draft corporate plan sets the strategic direction for the council for the period April 2024 to March 2029 and lists a series of outcomes that the council seeks to achieve during this period.
- 49. Resource allocation and budget setting in support of these outcomes will be considered as part of the business planning process that follows adoption of the plan. As detailed above, this includes the development of a performance framework against which progress on delivering the outcomes will be assessed and thus a vehicle through which budgets may be iteratively reviewed.

Legal

50. No legal implications have been identified in the development of the draft corporate plan other than ensuring that data protection requirements have been met across the consultation exercise that informs the development of the plan.

Statutory considerations

Consideration	Details of any implications and proposed measures to address:	
Equality and diversity	An Equality Impact Assessment for the draft corporate plan has been completed and is appended to this report. In summary, the plan positively impacts all communities in Norwich with no one particular group disproportionally affected. Not least, the extensive consultation undertaken to inform the plan and the resultant priority "A Fairer Norwich", as well as commitments within the plan to target areas and communities where need is greatest will help to advance equality outcomes in Norwich.	
Health, social and economic impact	The plan supports the Norwich Health and Wellbeing Partnership Strategy under the "A Fairer Norwich" priority. This includes a commitment to work with our partners to close health inequities.	

Consideration	Details of any implications and proposed measures to address:
Crime and disorder	Similarly (to the above) crime and disorder are considered within the draft plan under the "A Fairer Norwich" priority.
Children and adults safeguarding	While not specifically cited in the draft corporate plan, all relevant actions will align with the council's published Safeguarding Policy statement.
Environmental impact	Environmental impact is considered throughout the draft plan. This includes a specific and dedicated priority ("A Climate Responsive Norwich") and significant consideration of environmental themes under other priorities, most pertinently under the "A Future-Proof Norwich" priority.

Risk management

Risk	Consequence	Controls required
Operational	The draft corporate plan has been developed through consultation with the people of Norwich. As such, it lists the challenges and opportunities that the communities the council seeks to serve view as their priorities.	By adopting the draft corporate plan these risks are mitigated.
	Without the plan, no clear and up-to-date set of priorities would exist for the council, or, rather, services would be required to work to the priorities featured in the current plan (2022-26).	
	This would result in the council providing services that may not be relevant or fit for purpose and which would likely ignore the priorities that communities have identified.	
Legal	No legal risks have been identified.	

Risk	Consequence	Controls required
Reputational	If the council fails to adopt the priorities that the people of Norwich have identified (and which appear within the new draft plan), it is likely that negative perceptions of the council may be generated amongst the communities it serves, its partners and its staff (all of whom have contributed to the plan).	

Other options considered

51. No other reasonably viable options have been identified.

Reasons for the decision/recommendation

52. This report and its appendices are recommended to council for agreement and full adoption as the vision, priorities and outcomes to be achieved for and by Norwich City Council over the next five years.

Background papers: None

Appendices:

- Appendix 1: We are Norwich (draft corporate plan 2024-29)
- Appendix 2: Working draft of priority tables
- Appendix 3: Norwich in context data and evidence
- Appendix 4: Equality Impact Assessment (for the above plan)
- Appendix 5: Engagement Report
- Appendix 6: Independent Consultant's Summary Feedback Report

Contact officer: Strategy Manager

Name: Nick Bodger

Telephone number: 01603 987816

Email address: nickbodger@norwich.gov.uk



If you would like this agenda in an alternative format, such as a larger or smaller font, audio or Braille, or in a different language, please contact the committee officer above.

Page	32	of	252
------	----	----	-----

We Are Norwich A community-led plan for 2024-29

Contents

- 1) Message from the leader of the council
- 2) What we did
- 3) What we heard
- 4) Our vision and shared priorities
- 5) Message from the chief executive
- 6) More about our shared priorities
- 7) How we will work
- 8) A very big thank you

Message from the leader of the council, Mike Stonard

When talking about what the next five years hold for Norwich, we asked people what they love about this place. Consistently, there were shared feelings that resonate deeply with me, especially the profound feeling of home. Norwich offers all the advantages of city living while nurturing a genuine and unique sense of belonging. It's where my roots are, and where I've chosen to call home.

I hope everyone shares this bond with Norwich, however I am acutely aware many among us live markedly different lives. Too many residents are grappling with making ends meet, managing their health and feeling connected within our community, and are sometimes therefore missing out on what Norwich has on offer. It is within our collective ability to transform Norwich into the best possible place for everyone.

Our five-year plan has been designed with you, reflecting your hopes, your ideas, and your joint commitment to making Norwich a great place. By committing to your priorities, we are agreeing on a singular path forward towards a future Norwich where everyone belongs, and everyone benefits.

We hope you will join with us in this effort. Together we can make Norwich a place that everyone can thrive in.

What we did

This plan has been developed by engaging with the people of Norwich through street conversations, public and employee surveys, in-depth interviews and focus groups.

Over 900 individuals and organisations were consulted across the city including Norwich residents and tenants' groups, community organisations, voluntary sector, local businesses and Norwich city councillors and officers.

By listening and learning from the feedback received through the consultation and by working in partnership, we have a very real opportunity to build a plan that unlocks the city's true potential and delivers against the priorities we share.

What we heard

We have a collective pride and passion for our city, but we recognise there are significant challenges that need to be addressed now, and in the future.

Norwich's welcoming and quirky spirit, independent shops, cultural and creative scene, open natural spaces, and compact size are all things we value and want to preserve. But we must work to improve the city's transport offer, the quality and quantity of local housing across all types and to suit all household incomes.

Issues arising from the cost of living faced by residents, businesses and partners and concerns about the look and feel of neighbourhoods outside the city's centre were also identified as areas to focus on.

Your feedback also told us that solutions need to be in place so that we can respond to our residents and wider service users when they're in touch with us.

At the heart of this is the need for the council to work with the people of Norwich to create solutions together, and for the council to use its influence, enabling and convening powers to deliver change in areas that sit outside of its specific and direct responsibilities.

We recognise that we are one organisation within the city, where everyone has a role to play. This plan helps us have a shared vision and goals and sets out what we will do and our ambitions for Norwich in the future.

Our vision

Norwich: a fair and thriving city, full of ambition

Shared priorities

To ensure we are clear about how we spend our time, effort, and money, we have developed five priorities, that we believe are the areas we should focus on to achieve our vision.

Our priorities are chosen based on what you told us during the consultation but also consider existing local, regional, and national plans and strategies. We are Norwich is our most broad strategic document, so the priorities are top-level.

We are Norwich contains ambitions that may be within our direct delivery and ability to change, and in some areas, we will use our ability to lead, influence and work in partnership with others in order to try and drive the right outcomes for our city. Our priorities will inform the more detailed development of a council Business Plan, which will describe what actions we will undertake to achieve our priorities.

We will measure our progress and success so that you can see how we are doing. This will be delivered through a new performance framework which will include clear measures of success as well as milestones against priorities.

We have identified five priorities:

- A prosperous Norwich
- A fairer Norwich
- A climate responsive Norwich
- A future-proof Norwich
- An open and modern council





The creation of this five-year plan signalled a totally new way of working for the city council. For the first time, we went out to the whole city to ask them what was important to them and what our priorities should be.

Hundreds of conversations have helped to mould the plan. This allowed us to take all the incredible feedback and distil it into something that I hope speaks to everyone who reads it.

Our all-embracing approach to pulling this plan together is something I'm very proud of and is what we need to do more of at the city council.

I want us to inspire our residents to talk with us and have open conversations about the role of the council so we can clearly hear, and respond to, all of the voices across our communities.

Being an **open and modern council** is central to unlocking all that we want for our amazing city: a **prosperous Norwich**, a **fairer Norwich**, a **climate-responsive Norwich**, a **future-proof Norwich**.

It is only by becoming an open and modern organisation that we will be able to adapt to the changing needs of our residents, communities and businesses.

I really hope our new plan captures the essence of shared aspirations for Norwich.

A prosperous Norwich

Why this is one of our priorities

We want to put jobs, opportunity and growth at the forefront of our work. With business, we will enable a thriving, successful economy that is creative, innovative, inclusive and sustainable. We will make Norwich a great place to live, work, learn, and visit, where everyone shares in its success.

We will maintain our status as a Living Wage city, growing the number of businesses and jobs paying the real living wage. We will work with partners to diversify our economy to deliver good jobs for all, seeking to raise household incomes. We want to ensure everyone can gain the right skills for a changing economy and we will protect commercial spaces to support diverse sectors, entrepreneurialism, and job creation.

We want to make the city centre more accessible, connected to more of our residents and make it a place that meets the needs and aspirations of the whole city.

What you told us and how it links to this priority

Many of you love the city centre, its vibrancy and culture scene, but not everyone can easily access it.

There is also concern about how the city will change in the future, affecting the ways we live, and there is a desire to make sure that local neighbourhood centres are improved.

There is also concern that reaching Norwich from elsewhere is difficult, which might affect tourism and business investment. You are concerned that Norwich is a low wage economy, making it harder for everyone in Norwich to have a good job and affecting our ability to keep good workers here. There are other barriers to work too, like social and health factors, which may limit people's chances to access good jobs. Net zero and the link to Norwich as an innovative city is viewed as a definite opportunity for our economy.

What we are aiming for:

Norwich is a great place to live, work, learn and visit

This is what success might look like.....

The city has grown and developed in sustainable ways and is renowned as a culture and creative leader maximising its tourism offer. Opportunities for regeneration and development are grasped and they provide equitable opportunities to housing and jobs. The city's young people have a better and more equal chance of educational success.

Business in Norwich thrives in an inclusive, resilient economy

This is what success might look like...

We have a modern, inclusive, successful economy, which supports local and independent business to thrive and grow, graduate entrepreneurs and business start-ups are encouraged. Our economy is more diverse, and our businesses and communities enjoy the benefits of great partnership working which supports people to develop skills they need, and we see skills better matched to work opportunities.

Everyone has access and opportunity to great jobs

This is what success might look like...

There is a wider range of job opportunities and a broader range of thriving industries. Collaborative working across the city has encouraged a higher skilled and more diverse workforce, supported by more apprenticeship opportunities at the council and its trading companies. People feel they have the support they need when navigating the job market or accessing work.

Better incomes for people in Norwich

This is what success might look like...

Incomes have risen and people have better standards of living. The Real Living Wage has become the norm not the exception, more people receive the benefits to which they are entitled and there is a greater number of high-quality unionised jobs. The economy is more inclusive and there is support for people into work, particularly in our most disadvantaged communities. We are moving towards a greener economy, and Norwich has become a city which sees increased spending and economic growth in green sectors.

A fairer Norwich

Why this is one of our priorities

We want to prioritise health and wellbeing for all. Be a place where we can live in vibrant, diverse, safe neighbourhoods where everyone feels connected and valued and part of a caring community - in the city and in our local neighbourhoods.

We aim to deliver growth and regeneration for our less wealthy areas, building more homes, especially more affordable homes for those people and families who need them. We will act to ensure homes are good quality, fit for the future, warm and in good repair. We will start regenerating our council homes, improving estates and reducing energy costs.

We will work to support and empower people and families, so they are more able to face economic, social, and environmental challenges. This includes reducing inequality and tackling poverty by enabling growth and jobs in more neighbourhoods, raising life and healthy life expectancy, improving education levels and health outcomes. We want to make sure nobody is left behind.

What you told us and how it links to this priority

You told us that there is significant and long-term poverty and that it's getting harder to escape poverty. The cost-of-living crisis has made this worse and many people are having to make impossible decisions between basic needs, such as eating or being warm.

You felt that our council housing is an asset but that we need to keep up with maintenance and enhance how our estates feel, and that improvements to the private rented sector are important too. There is concern around the availability of housing overall and increased homelessness. You said that support from Norwich's community and voluntary organisations is valued but is unable to reach everyone. You recognised that the Council and partners focusing on targeting work to our most deprived areas was a good approach and should continue.

What we are aiming for:

People have better health outcomes and longer life expectancy

This is what success might look like...

Levels of poverty and inequality fall across the city and there is a reduced gap in life expectancy between communities with longer life expectancy for all. Services and partnership networks are better targeted and there is increased access to services that are based on need.

• Our city and local neighbourhoods are safe, diverse and vibrant

This is what success might look like...

We have diverse and vibrant neighbourhoods where our streets are clean and safe. Growing numbers of people enjoy creative and culture events. We have safe and welcoming public spaces that celebrate diversity and we're proud of throughout all our neighbourhoods.

Good quality homes for all

This is what success might look like...

There are more affordable homes, and we encourage that new homes - across all tenures - are built to low or zero carbon standards. Our tenants benefit from high quality repairs and maintenance services, and we have a deliverable retrofitting programme. Homes across the city are warm are in good repair – supporting better health and specific needs. Partnership working, tackling underlying causes, continues to reduce and prevent homelessness and rough sleeping.

Tackle the root causes of disadvantage

This is what success might look like...

People and organisations are working in a joined-up way across the city and in our local neighbourhoods, tackling long standing challenges and inequalities which lead to poverty and disadvantage. More people are digitally included, and people can access advice and support to deal with debt. There is more equality of opportunity.

A climate responsive Norwich

Why this is one of our priorities

We must continue to tackle the climate emergency by reducing our own carbon emissions to become a net zero council by 2030 and working collectively with city partners for a net-zero Norwich by 2045. This may take longer across our council homes, but we will make a start.

We will work to ensure all decisions made by the council consider and mitigate the impact on the climate and the biodiversity crisis. We will protect and enhance our outstanding parks, green and blue spaces and our natural environment, so they are vibrant and accessible to everyone, and places where wildlife thrives.

We will work with our partners, including the County Council, to work towards a city where transport is cleaner and better connected, linking communities to communities and people to opportunity. We will work together to help make Norwich an exemplar city for digital connectivity and inclusivity.

What you told us and how it links to this priority

You really like Norwich being a compact and walkable city with its rivers and natural areas seen as a huge asset. You also told us about a number of challenges including issues with the city's transport system, old and poorly insulated council homes in need of modernisation and how we need to get people to make the necessary changes to make the city and the county climate efficient.

Linked to these challenges were possible opportunities – because the city council owns a large number of council homes it is seen as well placed to catalyse improvement programmes, benefiting from economies of scale. Norwich Climate Commission was seen as being in a good place to begin conversations about the low carbon roadmap it has set out.

What we are aiming for:

• A net-zero council by 2030

This is what success might look like...

Our council services have a reduced carbon footprint, and environmentally conscious suppliers are supported by increased council investment and spending. Our businesses drive a low emission agenda, our recycle rates are increased across the city and our air quality is improved. These help us to achieve our net zero target.

Aiming for net-zero for Norwich by 2045

This is what success might look like...

Norwich is known for being a leader in the green economy and enjoys being a low-carbon city with a growing green economy. We see an increase in the use of public transport and active travel, and we take pride in our partnership work to lower emissions across the city. A lower proportion of household income is being spent on energy.

Vibrant parks and open spaces for all

This is what success might look like...

Our parks and green spaces have increased usage across all communities, with improved recreation, sport and leisure opportunities, evidenced by a higher take up in sport and physical activity, contributing to better mental and physical wellbeing. The biodiversity value of our open spaces is increased and supports thriving wildlife.

Page 41 of 252

Growing our capacity to adapt to climate change

This is what success might look like...

We take advantage of world class research based in Norwich to help us to adapt to climate change. There is increased awareness and understanding of climate change across all our communities, so that people can change behaviours and continue to thrive despite the challenges posed by climate change. We encourage and work to pursue ecological recovery, greater diversity and abundance across insects, plant life, animals and many other species which live in our city.

A future-proof Norwich

Why this is one of our priorities

We want to put Norwich at the forefront of the journey to zero carbon, harnessing the city's innovative nature, bringing forward the jobs of the future and leading on the just transition to a green economy.

We will face the increasing challenges of heat, rising tides and flooding, along with other future shocks, by collaborating to deliver a Norwich 'City Resilience Plan', that will future proof us for decades to come.

We want to bring the city's partners and communities together to shape a city approach to a sustainable future, jointly meeting our challenges and co-designing our future aspirations and plans.

What you told us and how it links to this priority

You feel there is a real opportunity for a comprehensive zero carbon development programme – something that could provide opportunities for young people to develop future-facing employment skills. Poor educational attainment was highlighted as a challenge, along with a lack of opportunities and low salaries.

You noted that the council has a strong foundation working with the voluntary and community sector, needing to build on this to reduce barriers and ensure this foundation translates into strongly empowered communities.

The city vision partnership was also seen as having an established platform which can be used to continue conversations with partners who can collectively work towards shared goals for the benefit of all.

What we are aiming for:

Empowered communities

This is what success might look like...

Our communities are active and strong, they are empowered to act locally to achieve the best local solutions. We partner and work with the public sector, business, voluntary and community organisations to support communities and help lead change.

A city read for change

This is what success might look like...

Our streets are vibrant and busy and have the right facilities for our communities. We ensure that new homes are built in sustainable locations close to jobs and amenities and the city's long-term future is secure based on planned investment projects, which take advantage of funding opportunities when they arise.

Being equipped for new ways of working

This is what success might look like...

We enjoy digital equality and embrace being data-driven to help make joined up decisions. We encourage economic development in our city, have a talent pool matched to need and have better connected communities and businesses.

Being prepared for future challenges

This is what success might look like...

With partners we lead the development of a citywide resilience plan which prepares our city into the future. Our communities are all more resilient and are better prepared to navigate threats and change – strengthening the city's reputation for being a safe place to live and do business.

An open and modern council

Why this is one of our priorities

Becoming a modern council – one that is responsive to what matters to our city and an enabler for progress, inclusion and sustainability will be based on developing a rich and ongoing conversation between the council and residents. This conversation will flow into and underpin all our priorities – a city council where you shape our services. We will use data to design and deliver services that are high quality, value for money, accessible and are responsive to the needs of our residents.

To be this kind of council we will need to create the right structures, invest in our people, provide fulfilling careers, and equip them with the skills, tools and workplace they need to provide truly 21st century services for Norwich. We will consider equality in all that we do so we can grow the diversity of our workforce, to better reflect the city.

Above all: we will work with, and for, Norwich.

What you told us and how it links to this priority

Some of the challenges you highlighted looked at how we engage with our residents and service users, noting areas that need to improve such as our complaint handling and the general quality of how we respond – especially so with tenants. But using the data and insight we hold was seen as a positive way for us to use that information to better engage with our residents and understand their needs.

What we are aiming for:

A collaborative council

This is how it could look...

Our council is regarded as open and transparent. We have high levels of involvement across our voluntary and community sectors, and we share our skills and knowledge across private and public sectors to achieve common goals. We have taken a partnership approach to city leadership, building a coordinated approach and deliberate response to city challenges. We have played a critical role in developing a strong sense of community in local neighbourhoods and city-wide.

A council delivering excellence

This is what success might look like...

Listening to feedback has helped us to create user-friendly services which are linked up and targeted - because we are open to finding different solutions and we have encouraged people to influence change in the way we deliver services. Delivering excellence has contributed to the council being financially stable.

A council invested in its people

This is what success might look like...

The council has a skilled and talented workforce that can tackle the complex challenges the city faces. People enjoy working for the city council because it offers good career opportunities and our workforce reflects the diversity of the city, this helps retain and develop the talented people needed to achieve the aspirations set out in this plan for the city and its residents.

· A data and insight driven and people focused council

This is what success might look like...

More people access our digital services, we see improved cost-effectiveness which leads to better targeted services and improved relationships with service users. We make good decisions because we use data and insight to support us and we are people focused and are always keen to learn and improve. This helps to give us the tools we need to have a well-run council.

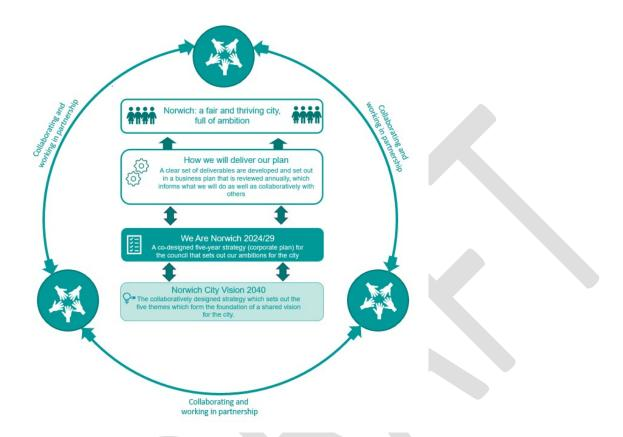
How we will work

We have a few guiding principles that inform everything we do. They underpin all our priorities and are central to the way we must work to get the best outcomes for our city.

- Be unashamedly ambitious for Norwich
- Do the basics well on the services we provide
- Listen to the city
- Work in partnership
- Focus on the climate in all that we do
- · Put equality and inclusion front and centre of all our thinking
- Use evidence to inform the services we provide

Working together

This plan is focussed on making the city better for the people of Norwich. It sets out how the council plans to work collaboratively with its partners and the communities it serves – delivering the ideas, addressing challenges and creating opportunities the people of Norwich have said they want to see.



Finally...a very big thank you!

The best way to respect your contributions to this plan, and to express our thanks, is to engage with our partners and the local community and deliver it.

Thank you for your support. We look forward to working with you.

Our priorities in more detail

A prosperous Norwich

۳	
ā	_
Φ	ဍ
⋛	0
aţ	<u> </u>
۳	₻
₹	ä.
	•••

OUR FOCUS

Norwich is a great place to live, work, learn and visit

Business in Norwich thrives in an inclusive, resilient economy

Everyone has access and opportunity to great jobs

Better incomes for people in Norwich

- Improving the way we manage our assets for the benefit of the city centre and local neighbourhoods.
- Enabling the growth and development of the whole city in an inclusive, sustainable, healthy and resilient way.
- Securing social value from growth and development, benefitting communities.
- Celebrating and promoting our excellent culture, creativity and

- Creating a new Economic Strategy for a modern, sustainable city which exploits the unique attributes and opportunities available to the city and local neighbourhoods.
- Working with partners to support local and independent businesses to thrive and grow.
- Continuing to build relationships and learning, including as part of Fast Growth Cities

- Working with our partners to strengthen the local supply chain, supporting local suppliers and jobs.
- Using our knowledge and data, supporting institutions to develop and provide training for new jobs in emerging industries.
- Making the case for improvements to our public transport network to local and national governments
- Working with partners and business so that our workforces reflect the diversity of the city and that people face fewer barriers to employment, especially those from more deprived backgrounds.

- Maintaining Living Wage
 City status and
 supporting more
 businesses to become
 Real Living Wage
 employers, encouraging
 raising pay by addressing
 the low pay economy in
 the city.
- Continue to promote and further develop our Fine City Employers' Charter with businesses across the city.
- Working with partners towards a more inclusive economy which supports better pathways into work for disadvantaged communities.

- heritage offer locally, nationally, and internationally.
- Harnessing our creative sector for inward investment and tourism.
- Using regeneration as an opportunity for disadvantaged areas and people – particularly focusing on East Norwich and Anglia Square.
- Future-proofing the city and local neighbourhoods through sound spatial planning.
- Seeking to secure increased funding to support the city's aims.
- Working with our County Council partners to shape and maintain the city's transport infrastructure.

- Group and apply learning to the economic development of the city.
- Maximising opportunities from Devolution Deals and other investment funding opportunities to improve city and local neighbourhood economies.
- Promoting Norwich's business and research strengths.

- Working with unions and other partners to attract high quality unionised jobs to the city, supporting and diversifying growth sectors to create and retain good, well-paid jobs.
- Planning for how the economy will change in the future and supporting people to access good, sustainable jobs.
- Working hard to help people receive all the income benefits to which they are entitled.

- The city has grown and developed in an inclusive and sustainable way.
- Norwich is renowned as a leader for its culture and creativity.
- Tourism
 opportunities in
 the city are
 maximised
 through
 partnership
 working.
- Regeneration and development provide equitable opportunities to housing and jobs for people across the city.
- Through partnership working educational outcomes for young people growing up in the

- Our successful, inclusive economy is creative, innovative, and diverse.
- Greater retention of graduate entrepreneurs, supporting and incubating business start-ups.
- More diversity in our local economy, and an increase in the number of successful sectors,
- Closer collaboration between businesses and communities, which supports investment and develops skills.

- A wider range of job opportunities, including in our local neighbourhood centres
- in a diverse range of thriving industries.
- A higher-skilled and more diverse workforce achieved through collaborative working.
- People feel supported when navigating the job market or accessing work.
- Increase in the number of apprenticeships in Norwich City Council and our trading companies, as well as in wider Norwich where we have leverage through procurement/contracts.

- Incomes rise to deliver better living standards and longer life expectancy.
- Norwich is a 'Living Wage City' where the Living Wage is the norm, not the exception.
- There are lower levels of unclaimed benefits.
- A just transition to a greener economy replaces lost sectors.
- Norwich is a leader for growth in the emerging green economy
- Improved pay economy resulting in increased spending and economic growth.

city are more equal.

A fairer Norwich

A faire	r Norwich		C.X	
What we are aiming for	People have better health outcomes and longer life expectancy	Our city and local neighbourhoods are safe, diverse and vibrant.	Good quality homes for all	Tackle the root causes of dis-advantage
OUR FOCUS	 Working with the County Council to increase opportunities for walking and cycling, making our streets safe and pleasant places for play and informal exercise Increasing access to and inclusiveness of leisure opportunities, growing participation in sport and physical activity. 	 Building communities where everyone feels valued and connected, with good local amenities and strong cultural and social networks. Working with VCSE and wider partners to empower communities to play a greater role in managing social, cultural and community assets. Encouraging our cultural sector to connect with more people, reaching a wider and more diverse audience. Celebrating diversity and driving inclusivity 	 Regenerating and decarbonising the council's own housing stock over time and ensuring the best use of available land in the city, to meet the city's housing aims. Building and increasing the supply of good quality social and affordable homes. Enabling and encouraging the building of innovative, low or zero carbon homes, promoting schemes and leveraging funding for private homeowners to retrofit homes, and 	 Tackling the root causes of poverty, actively reducing social and economic disadvantage. Working with partners to grow digital inclusivity. Reducing food poverty, including the use of land for inclusive and sustainable food growing. Countering energy poverty by increasing access to utilities and

- Using our own services, our influence and working with our partners to:
- tackle the root causes of health inequalities.
- close the divide on structural inequalities breaking cycles of disadvantage, poverty, and trauma.
- Listen and be responsive to our communities and our partners.
- Improve opportunities for more people to actively participate in their community and in the life of the city.

- that helps make Norwich a city in which everyone feels safe and welcome.
- Making the city a safer place, by working with our community safety partners.
- Looking after our own housing neighbourhoods well, improving estate safety through better design and making homes more affordable to live in.

- exploring innovative financing and modern methods of construction.
- Working with landlords and our partners to significantly improve housing conditions and regulatory standards across the private rental sector.
- Continuing to successfully work in partnership to reduce and prevent rough sleeping and homelessness, tackling the underlying causes.
- Helping prevent homelessness by, taking ethical approaches to debt collection, and responding to the diverse needs of different people.
- Lobbying, influencing, and seeking innovative solutions with partners, to prevent an increase in harmful nutrient

- increasing the availability of affordable renewable energy.
- Continuing to prioritise our Financial Inclusion Consortium, with our voluntary and community sector partners.
- Harness the
 economic
 leverage of local
 anchor
 organisations to
 tackle long
 standing
 systematic
 challenges and
 structural
 inequalities
 within the city
 centre and local
 neighbourhoods.

What success might look like

 Reduced inequality divides with poverty levels falling across

the city.

- A reduced gap in life expectancy between communities, with a longer life expectancy for all.
- Services and partnership networks are better targeted.

- Clean, safe streets, as part of vibrant and diverse neighbourhoods.
- Larger and more diverse audiences participating in creativity and cultural events.
- Safe and welcoming public spaces across Norwich that celebrate of diversity.
- People feeling safer in the city and local neighbourhoods.

 Improved quality of homes across all tenures.

levels around vulnerable

watercourses (inc.
Nutrient Neutrality).
Where people have
high or complex needs,
taking a 'Housing First'
approach (giving people
who have experienced
homelessness and
chronic health and
social care needs a
stable home from which
to rebuild their lives).

- A deliverable programme of retrofitting.
- High quality, responsive repairs, and maintenance for our tenants.
- Increased levels of affordable housing. to

- Reduced levels of poverty, with thriving communities.
- Access to a wider range of jobs by working with partners to achieve this.
- Skills are better matched to opportunity through

 Increased access to needs-based services.

- ensure access to quality homes.
- Our Local Plan housebuilding targets met or exceeded to improve provision and supply of homes.
- Warm homes in good repair to better support good health, including for those with specific needs.
- Greater job opportunities in construction and maintenance.

- collaborative working with our education partners.
- Through partnership working support for children to get the best start in life.
- More equality of opportunity across the city.

A climate responsive Norwich

What are	we aiming	for
		OUR FOCUS

A net zero Council by 2030

- Securing funding to deliver reduced emissions from our council fleet and other assets.
- Changing the way we work to reduce emissions.
- Procuring locally where viable and from low-carbon suppliers.
- Becoming a cleaner city and delivering against increasing targets to reduce waste and fly tipping.

As a city, aiming for net zero Norwich by 2045

- Using our planning powers to ensure newbuilds are low carbon and energy-efficient.
- Working with partners to encourage active travel across Norwich, by delivering infrastructure and supporting with education and information.
- Enabling sustainable food for Norwich, with local food growing.
 Working to encourage and enable green jobs and training in emerging industries.
- Improving public transport by working with partners and local providers to meet local needs and grow users.

Vibrant parks and green spaces for all

- Making our parks, and our green and blue spaces, fit for everyone to enjoy.
- Improving physical recreation, sport, and leisure opportunities within our parks.
- Growing the biodiversity of our open spaces, especially verges and riverbanks, and enabling a thriving wildlife.
- Increasing space for nature, actively exploring long term alternatives to pesticides, protecting eco-systems, and helping to make waterways cleaner.
- Embracing initiatives that support the

Growing our capacity to adapt to climate change

- Using Norwich's worldclass research to predict likely climate impacts.
- Enabling nature to recover and thrive across the city.
- Working with partners to take direct action to increase the number of birds and wildlife, especially in species where numbers have reduced.
- Bringing our communities with us by increasing awareness and changing behaviours to support the changing climate.
- Working across the system to employ nature-based solutions

- Increasing the levels of household recycling.
- Gathering, maintaining and reporting data on our emissions.
- Encouraging increased electric vehicle charging points across the city.
- Supporting the city to transform its relationship with waste, through repair, reuse and sharing of goods.
- recovery of our wildlife and eco-systems.
- Increasing ease of access to and through our parks and green spaces.
- to ensure ecological recovery.
- Driving delivery of the Ecology Strategy and the council's own action plan.
- Supporting the development of a new resilience plan as described in the next priority table to prepare the city for the future.
- Increasing tree planting within the city to combat overheating.
- Increasing the use of sustainable urban drainage to reduce flood risks.

- A reduced carbon footprint across council services.
- Environmentally conscious suppliers are supported by increased council investment and spending.
- More local businesses adopting low-emission practices to secure contracts.
- Increased recycling rates across the city.
- The net zero targets set for the council and Norwich are achieved.
- Working across the city with partners to improve air quality across the city with no special measures needed for the city centre

- Norwich is renowned as a leader in the green economy and as a low-carbon city.
- The city sees growth of its green economy.
- A partnership approach is successful in lowering emissions across the city and improving air quality.
- Increased use of public transport and active travel.
- Lower proportion of household incomes spent on energy.
- Employment opportunities are available in lowcarbon jobs.

- Improved mental and physical wellbeing through access to open spaces.
- Greater participation in sport and physical activity
- Higher footfall in our parks and green spaces, by all communities.
- Increased biodiversity within our parks and green/blue spaces.

- Climate change in Norwich is wellunderstood and supported in all communities.
- Improved species diversity and abundance.
- Communities continuing to thrive in the changing climate.
- Infrastructure adapting to changing climate needs.
- An increase in the tree canopy cover.

A future-proof Norwich

What we are aiming for	Empowered communities	A city ready for change	Being equipped for new ways of working	Being prepared for future challenges
OUR FOCUS	 Providing support for community anchors and empowering community organisations. Engaging better with communities in decisions that affect them, co-designing local solutions. Partnering, enabling and listening to public sector, voluntary and charitable organisations. Investing in prevention by anticipating future challenges and hardships 	 Delivering an efficient and effective planning function that is responsive to change. Utilising our planning system to better shape a city of the future. Being more responsive to the needs of the city, with citizen groups playing a leading role. Supporting the local economy, with small and medium enterprises. Identifying infrastructure 	 Working with our partners to deliver a well-connected city. Collaborating with our partners to enable the upskilling of workers to match opportunities in the emerging economy. Using our influence and lobbying powers for improved connectivity to and from Norwich, championing its position as a regional hub. 	 Working with partners to deliver a resilience plan for the city which will: Mitigate the impacts of increased rainfall; Map and mitigate the potential impacts of heat stress; Prepare for floods, droughts, and extreme weather events; Minimise our contribution to future shocks and mitigate against them; Set out investment in infrastructure and

~
≔
=
_
_
\sim
Ž
\mathbf{c}
_
_
Ŧ
=
_
\Box
J,
-
⊑
_
_
40
U,
'n
٠,
œ
π
U
()
\succeq
ഗ
+
~
·O
_
=
2
_

Φ

projects that aligr
to local and
national funding
opportunities.

- More local management of city assets, for and by the community.
- Active, strong community organisations, leading change.
- Communities are empowered to act locally and longterm.

- Streetscapes are more vibrant and busier, with fewer empty retail units.
- More homes in repurposed properties.
- Homes built in sustainable locations, close to jobs and amenities.
- A robust pipeline of investment projects to support Norwich's long-term future.
- Norwich consistently wins funding bids

- Increased digital equality.
- More effective, data-driven and joined up decision making.
- New economic development opportunities.
- A stronger talent pool that is matched to need.
- A better-connected Norwich for communities and businesses.

- systems that help us adapt to the effects of climate change; Prepare a multiagency response for emergency planning.
- Resilience increases in every community.
- Potential impacts from natural or man-made threats are understood and mitigated.
- Norwich successfully navigates both expected and unexpected changes.
- Norwich is recognised as a safe place to live and do business.



An open and modern council

council

A collaborative

civic

Encouraging

participation by

reaching out to

the whole city.

partnership-

approach to

city leadership,

collaborating to

common goals.

involvement of

partners in all

building a co-

approach and

city challenges.

Taking a

focused

achieve

Growing

sectors.

ordinated

deliberate

response to

What we	are aiming for	
	S	
	SOOS	

A council delivering excellence

- Delivering easier access to services and providing a consistently good customer service.
- Ensuring all our services are accessible and value for money.
- Co-designing services, making them responsive to the needs of the communities we serve.
- Managing our spending responsibly and seeking best value options, taking safe but proportionate approaches to risk in performance,

A council invested in its people

- Making sure we have an inclusive, highperforming, and motivated workforce that is diverse and representative of the city we serve.
- Showing leadership on equality, diversity and inclusion across the council and city.
- Upskilling our employees, creating pathways for bright and fulfilling careers.
- Becoming a recognised employer of choice.
- Maximising the wellbeing of our workforce – physical, emotional and financial.

A data and insight driven; people focused council

- Using data and the experience of our residents to better understand what the people of Norwich need to thrive.
- Increasing the take up of online services, improving cost effectiveness and enabling a better focus on those who most need our services.
- Providing easy to access digital services.
- Using innovation to deliver modern ways of working.
- Ensuring our decisions are evidenced-based, and

- Building regional, national, and international influence to campaign for the city and attract investment.
- Recognising the importance of the voluntary and community sectors and be a willing and supportive partner.

- project and contract management.
- Targeting services to prioritise those most in need.
- Ensuring effective transparent decision making, scrutiny and governance.
- Ensuring we have the right amount and right quality of workspaces and that they are carbon neutral and climate resilient by 2030.
- As shareholder, working with our trading companies to improve quality of services to the city, ensuring value for money.
- Reviewing the purpose of our Housing Delivery Company to ensure it is focussed and delivers for the city.

- Supporting employees to consider equality in all their work.
- Providing modern and collaborative working spaces.
- Maintaining our status as a Living Wage employer.
- Making it easier to get things done by adopting more consistent and wellcommunicated procedures and processes, with corporate services that work in partnership across the council to enable and support delivery.

- data and insight driven.
- Reducing our carbon footprint by increasing digital communications.
- Finding ways to work smarter for Norwich.

- Active involvement across all sectors, with collaborative contributions to the city's challenges and outcomes.
- Greater involvement of local communities and the voluntary and community sectors in our work.
- The council is open and transparent.
- Skills and knowledge are shared with the private and public sectors, and our universities and emergency services to support common goals.
- A greater sense of community is fostered in local neighbourhoods and city-wide, with strong anchor organisations.

- Service delivery is coordinated and targeted.
- A responsive council, open to the codesign of solutions.
- People can influence change that matters to them.
- User-friendly, quality services.
- Improved feedback about council services.
- A financially stable council.

- recruits and retains employees with the training and skills needed to tackle complex challenges.
- Clear and meaningful council career paths.
- Council
 employees that
 better represent
 the people they
 serve.
- Employees motivated and enabled in their roles to achieve this plan and the 2040 City Vision.

- More people accessing digital services.
- Improved costeffectiveness, driving better targeted services.
- Enhanced customer relationships.
- People-focused, data and insight driven, effective decision-making.
- A learning, continuously improving, wellrun council.

Norwich in context: data and evidence

Information	Source
Norwich has the second-highest proportion of people outside London with a Trans or Non-binary gender identity.	Office for National Statistics – Census 2021
93.4% of residents in Norwich were classified as using various forms of IT in their everyday lives. This is 1.3% higher than the Norfolk average and 0.6% lower than the national average.	Digital Propensity Index for Census 2021 at local authority, region and country level, England and Wales - Office for National Statistics (ons.gov.uk)
Over the 5 years spanning 2017 to 2022, the population in Norwich grew by 1.7%, now estimated to be a total of 144,525 people.	Office for National Statistics - Population Estimates for England and Wales: mid-2022
The largest ethnic group within Norwich is 'White', making up 87.1% of the population. This is followed by Asian, Asian British or Welsh (5.5%), Mixed or Multiple Ethnic Groups (3.1%), Black, Black British or Welsh, Caribbean or African (2.5%) and Other (1.8%). Those identifying as Eastern European represent 4.6% (6,650 people) of the Norwich population. The largest country of origin for people originating from Eastern Europe within the city is Poland (31% of those identifying as Eastern European), followed by Lithuania (24%) and Romania (23%).	Norfolk Insight - Population Area Report – Norwich, except Eastern European population total derived from Residents born in Ukraine, Russia and Other Eastern European Countries LG Inform (local.gov.uk) – 2021 Census

Information	Source
Over the past five years, the council has had to find £13.1m to tackle the ongoing shortfall in its budget. This year, it needs to meet a £3.7m deficit in the funding it receives to continue delivering services.	Budget consultation 2024-25 Get Talking Norwich
Norwich ranks 294 out of 324 for worst social mobility*	Social mobility index 2017, v1.1 (live.com)
*The social mobility index comprises a variety of different metrics such as childhood conditions and parent/guardian educational attainment.	
Job density* has fallen to 0.9 in Norwich. This is the lowest it has ever been.	Norwich City Council's Economic Development Team
* A job density of 1 means there is one job for every resident aged 16-64.	·
Workers in Norwich earned 12% less than the UK average in July 2023, equating to £82.30 a month less than when the cost-of-living crisis began.	Norwich City Council's Economic Development Team
Use of retail and recreation spaces in Norwich decreased by 32.9% from January 2020 to May 2021.	data-urban-centres- 2021 - Key Cities (May 2021 relative to January 2020)
Since December 2022, the overall employment rate in the city has fallen by 3.8%	Economy and employment – map explorer – Norfolk Insight
From December 2020 to December 2022, the overall proportion of the Norwich population classed as economically active fell by 4.4%.	Economy and employment – map explorer – Norfolk Insight



High level equality impact assessment for strategic programmes



Programme title	Corporate Plan 2024-2029	Programme start date	21/02/2024
Team	Strategy	Directorate	Community Services
Senior leadership team sponsor	Helen Chamberlin	Role	Head of Strategy, Engagement & Culture
Officer completing	Joe Siggins	Role	Digital Inclusion Officer

What are the main aims or purpose of the programme?

In 2023, Norwich City Council's political and corporate leadership took the decision to review our existing corporate plan which was set to cover the period of 2022-2026. This was decided in light of the council's recent changes in leadership and the persistence of external challenges facing the city, such as those resulting from the cost-of-living crisis. In addition, it was agreed that the new plan should seek to ensure the council's priorities remain closely aligned with the priorities of the city's residents, businesses, support organisations and visitors. This has been achieved through an extensive programme of consultation, the feedback of which informs the new plan.

How does it fit with other services and policies, and how does it support our corporate objectives?

The refresh of the council's corporate planning document outlines the council's vision for the city, this being: 'Norwich: a fair and thriving city, full of ambition". In addition to the overarching vision, which seeks to guide work the council undertakes and which, in turn, impacts the lives of many (if not all) of those who live, work and visit Norwich, the new draft corporate plan sets out how the council plans to work collaboratively with the communities it serves, delivering the ideas, addressing the challenges and creating the opportunities the people of Norwich have said they want to see. The plan highlights five priorities which were developed following comprehensive engagement with a wide range of stakeholders affected by the work of Norwich City Council as the local authority.

The new corporate objectives (as outlined in the Corporate Plan 2024-2029) are:

• A Prosperous Norwich

- A Fairer Norwich
- A Climate Responsive Norwich
- A Future-Proof Norwich
- An Open and Modern Council

As stated previously, a key objective in producing a new plan was to put the people of Norwich front and centre of its development. To achieve this objective, the council engaged expert consultation and engagement specialists to deliver an intensive programme of citywide resident and stakeholder engagement during November 2023.

The consultation was designed to provide the council with meaningful strategic insights into the priorities and needs of the communities it serves, with a specific focus on those priority groups identified in the council's new Equality, Diversity and Inclusion Strategy, for example, by focusing street engagement interviews in the Mile Cross and Earlham areas and holding roundtable sessions and one-to-one interviews with voluntary and community organisations representing relevant groups.

Activities included:

- Stakeholder interviews
- Workshops
- Panel discussion
- Focus groups
- Street outreach
- Online surveys

Further to a newly-established confidence that the council's priorities, used to guide our work over the coming 5 years, are in alignment with those of the people of Norwich, the plan also emphasises how such a clear 5-year plan helps the council and its partners move towards their collective vision for Norwich, as conveyed through the work of the Norwich 2040 City Vision partnership. The 2040 City Vision acknowledges the whole-city effort required if mutual aspirations are to be achieved.

What outcomes do we want to achieve, why and for who?

The scope of the council's new plan for 2024-29 is wide ranging and will certainly impact the people of Norwich in a plethora of ways and will include actions that work to address local inequality in all forms.

This new plan is developed with and for Norwich people. The council wants them to engage with it and to own it as much as it does; it wants to inspire collaborative working through the plan (with our stakeholders and local communities); and it wants its own workforce to understand and feel empowered and enabled through it.

As such, the council has focussed on the outcomes it (and all Norwich) wants to achieve. The outputs that will describe how the council will achieve those outcomes will be considered under the delivery planning components of the plan and sit in a separate document.

This approach enables the council to be more agile, and flex its approach to manage changing circumstances, whilst remaining focused on its end goals, achieving better outcomes for Norwich. It also enables the council to deliver a plan that will be better understood by the majority of those it works with and for, as well as those who work for the council itself.

Will anyone be disproportionately affected by the programme (customers, employees, those with protected characteristics or groups in the wider community)?

Norwich City Council's Corporate Plan 2024-2029 will guide the work of the council over the next 5 years, as it seeks to realise a city in which all people, regardless of their characteristics (protected by the Equality Act 2010 or otherwise) may thrive.

The delivery planning process, which will begin following the publication of the new plan, will initially focus on delivering the internal infrastructure needed to deliver the plan over its five-year period. This will see a set of activities, outputs and performance measures being collated and agreed in April 2024, and these in turn will inform the council's resource allocation for the 2024/25 financial year in the first instance.

As this set of activities and outputs is yet to be finalised, it is not possible at the time of writing the first iteration of this Equality Impact Assessment (EqIA) to state which (if any) group of people, be them customers, employees or anyone else, may be disproportionally affected by the actions the council will take to deliver its new plan over its five-year tenure.

As part of the equalities monitoring process, an EqIA will be carried out for the first set of outputs the council will seek to deliver in order to satisfy the vision and objectives outlined within the plan. Further EqIAs will be developed iteratively, as outputs and resource allocation are agreed.

If yes, will these be adverse impacts (specify whether high, medium or low impacts)?		
N/A		
If yes, can the impacts	a) justified?	b) mitigated?
be	N/A	N/A

What is the reason for the proposal or change (financial, legal etc)? The Equality Act requires us to make this clear.

The development of Norwich City Council's Corporate Plan 2024-2029 represents a timely opportunity to listen to and respond to the changing needs of the city, and to understand what matters to colleagues, residents and businesses across the city.

The new plan has been developed to ensure that Norwich City Council remains well informed and focused on delivering the services and outcomes the city of Norwich wants and needs over the next 5 years.

Officer completing EqIA	Joe Siggins	Date	08/01/2024
SLT sponsor	Helen Chamberlin	Date	09/01/2024
Equality lead (strategy team)	Nick Bodger	Date	08/01/2024

Appendix 5: Engagement Insights Report and Executive Summary

Contents

Executive summary Main report		ES1 - ES16
		1 - 98
_	Introduction	1 - 5
_	Methodology	6 - 11
_	Who we heard from	12 - 33
_	Additional data	34
_	Findings	35 - 98
	Environment	37 - 39
	 What people value about Norwich 	40 - 48
	 What people see as the challenges for Norwich 	49 - 98
	- Inequalities	49 - 54
	 Inclusion and accessibility 	55 - 61
	- Jobs and the economy	62 - 70
	 Built environment and redevelopment 	71 - 80
	- Housing	81 - 86
	 More collaboration with communities 	87 - 90
	 More collaboration across the city and the county 	91 - 98

Executive Summary

Corporate Plan 2024-2029

ES1 Subject to Cabinet endorsement on the 06 March 2024, Full Council will consider the council's Corporate Plan 2024-2029 on 12 March 2024. The Corporate Plan describes the vision for Norwich City Council, the services it delivers, and what it wants to achieve. The plan sets out the main priorities for the coming five years, and it informs everything the council does and how it plans.

Corporate Plan engagement

- ES2 An intensive programme of citywide resident and stakeholder engagement ran throughout November and December 2023. The work was conducted by Collaborate CIC with support from colleagues at Inner Circle Consulting on behalf of Norwich City Council.
- ES3 This programme of activity was undertaken to support the development of the new Corporate Plan for the period of 2024- 2029. It sought views from the public, businesses, and organisations about the city and how the council might help to realise ambitions and mitigate challenges. By listening and learning from the feedback received and by working in partnership, the Corporate Plan will help to unlock the city's true potential and deliver against the priorities we share.

- ES4 Over 900 people and organisations contributed their views through engagement activities, and evidence including:
 - a. Stakeholder interviews
 - b. Workshops
 - c. Panel discussions
 - d. Focus groups
 - e. Street outreach
 - f. Online surveys
 - g. Data gathered from previous community conversations and consultations
 - h. Other extant and relevant data sources.

ES5 Questions asked included:

- a. What do you like most about Norwich?
- b. What do you see as the main challenges facing the city and the people who live and work here?
- c. What do you see as the areas of greatest opportunity for Norwich?
- d. What changes would you most like to see in the city?
- e. How should Norwich City Council work alongside partners to make these changes?
- f. What are the three most important things you'd like Norwich City Council to focus on in the coming years?
- ES6 Paper copies of the survey and alternative accessible formats were available on request. There was an Easy Read version of the survey on <u>Get Talking Norwich</u>. The engagement activities were widely publicised through media, social media and communications with the public, including partner organisations, businesses and other stakeholders.

Scope of this report

ES7 This report describes the methodology and presents the findings of the engagement programme which have shaped the new Corporate Plan for 2024-2029.

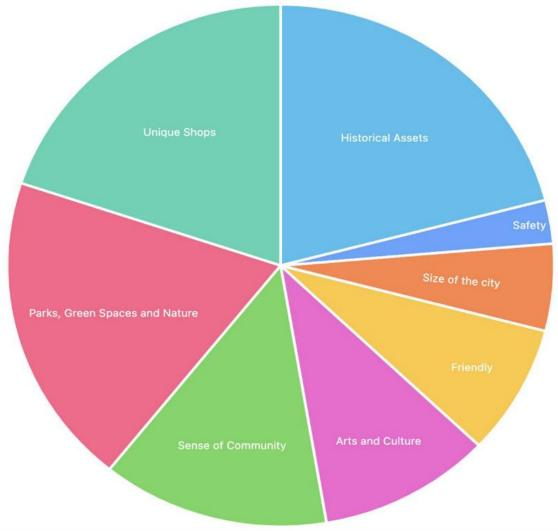
How the report will be used

ES8 This report, which sets out the engagement findings, has been considered as final proposals are developed by officers to put to Cabinet to recommend to Full Council on 12 March 2024. Decisions will be published through normal procedures for Full Council and Cabinet at www.norwich.gov.uk/democracy

Key Findings

ES9 26 structured interviews were held with people from business, civil society, and the public, creative and cultural sectors, as well as three focus groups for the voluntary and community sector, creative and cultural organisations and for Community Connectors and Conversation Officers.

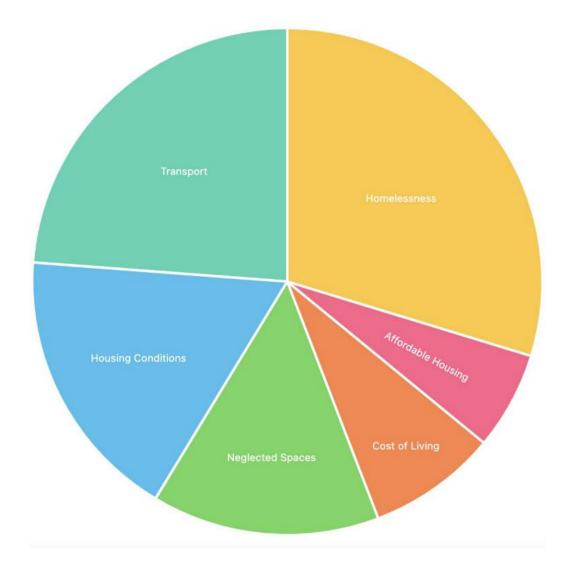
- ES10 Voluntary, community and social enterprise (VCSE) organisations represented the experiences and needs of disabled people, women experiencing domestic violence, refugees, people experiencing housing and financial vulnerability, young people, older people, people using food banks, and some faith groups.
- ES11 138 people engaged in face to face on the street conversations in the city centre, around Anglia Square, in Mile Cross, Earlham, and Lakenham between 15 and 23 November 2023. In the main people lived or worked in Norwich, with some commuting in from surrounding districts or counties. Characteristics of interviewees can be found from point 13 of the main report.
- ES12 Three surveys were released on Get Talking Norwich from the 1 November to 30 November. There were 690 responses to the public surveys, and the <u>'Tell us about Your Norwich' map-based survey</u>.
- ES13 The chart below shows what people from the public survey said they like most about the city:



ES14 Feedback from across the engagement activities on what people like about Norwich includes:

- a. It's a good place to live and raise a family, with plenty of activities and access to the coast and green spaces.
- b. It's a good place to work, with higher wages than in surrounding areas. Lifestyle helps attract and retain talent.
- c. Universities provide the city with research and data, attract new people, and help build a youthful, skilled workforce.
- d. It's welcoming, friendly, neighbourly, and inclusive and generally feels like a safe place to be. Quirkiness and individuality give it a distinctive personality.
- e. It's compact, walkable, and beautiful with unique shopping options, historic buildings and institutions and a thriving arts and culture scene.
- f. Housing is more affordable in Norwich than London and other cities. Social housing and the role the council plays as a landlord is valued.
- g. Community and faith organisations offer spaces and support for the most vulnerable and create volunteering opportunities.
- h. It's a collaborative place, where people are good at getting things done together; the size of city helps people build relationships across sectors.

ES15 The chart below shows what people from the public survey think are the main challenges facing the city:



ES16 Feedback from across the engagement activities on areas where people want to see action include:

- a. inequalities
- b. jobs and the economy
- c. safety, inclusion, and accessibility
- d. the built environment and redevelopment
- e. housing
- f. more collaboration with communities
- g. more collaboration across the city and county

Report

Introduction

- 1. Subject to Cabinet endorsement on 06 March 2024, Full Council will consider the council's final recommended Corporate Plan 2024-2029 on 12 March 2024. The Corporate Plan describes the vision for Norwich City Council, the services it delivers, and what it wants to achieve. The plan sets out the main priorities for the coming five years, and it informs everything the council does and how it plans for the future.
- 2. An intensive programme of citywide resident and stakeholder engagement ran throughout November and December 2023. The work was conducted by Collaborate CIC with support from colleagues at Inner Circle Consulting on behalf of Norwich City Council.
- 3. This programme of activity was undertaken to support the development of the new Corporate Plan for the period of 2024- 2029. It sought views from the public, businesses, and organisations about the city and how the council might help to realise ambitions and mitigate challenges. By listening and learning from the feedback received and by working in partnership, the Corporate Plan will help to unlock the city's true potential and deliver against the priorities we share.
- 4. This report describes the methodology and the feedback received which has been synthesised with previous engagement outputs and used to shape the new Corporate Plan 2024-2029.
- 5. The findings have been grouped by theme and take account of what was said during the engagement activities, and other outputs as described at point 35 of this report. Appendix 6 provides a summary of the findings provided by the independent research company.

Methodology

- 6. The engagement programme took a relational, qualitative approach rather than a statistical, quantitative one. The people interviewed and who took part in the engagement activities were recruited based on being broadly representative of the key audiences: community groups and third sector organisations, businesses, public sector, and local government organisations. Open engagement methods, including online surveys and street-based outreach were used to gain the views of residents, and other users of the city.
- 7. Engagement activities included:
 - a. Stakeholder interviews
 - b. Workshops
 - c. Panel discussions
 - d. Focus groups
 - e. Street outreach
 - f. Online surveys

- 8. All the conversations started from an appreciative perspective, inviting participants to connect with what they value about Norwich in order to foster positive relationships and invite people to build on potential. As with all engagement activities, the researchers were reliant on people's availability, ability, and appetite to get involved.
- 9. The researchers encountered some 'consultation fatigue', in which people who had taken part in previous activities were keen for insights previously gathered to be used. The researchers reviewed and assimilated data from the City Vision consultations, conferences and workshops, the latest budget consultation (2024-2025), partner-led stakeholder workshops and from the community conversations programme supported by the council's Community Enabling Team and Shoebox Enterprises CIC.
- 10. The engagement was structured, in that pre-determined questions were asked, but exploring and capturing emergent ideas and feedback was also welcomed. Questions asked included:
 - a. What do you like most about Norwich?
 - b. What do you see as the main challenges facing the city and the people who live and work here?
 - c. What do you see as the areas of greatest opportunity for Norwich?
 - d. What changes would you most like to see in the city?
 - e. How should Norwich City Council work alongside partners to make these changes?
 - f. What are the three most important things you'd like Norwich City Council to focus on in the coming years?
- 11. Direct engagement was encouraged from colleagues, elected members, residents, partners, key stakeholders, and wider service users. The online survey was promoted widely throughout the time it was live via a number of channels and methods. These included publishing a news article on the council's website, social media posts, issuing a news release to the local media, text message bundles, internal colleague-wide promotion, and external partner-wide promotion.

Who we heard from

- 12. Over 900 people and organisations contributed their views through the engagement activities.
- 13. In-depth conversations comprised 26 structured interviews representing business, civil society, and the public, creative and cultural sectors. In addition, Collaborate CIC undertook three focus groups with people from voluntary and community sector organisations (VCSE), as well as creative and cultural organisations, and considered insights gathered from the council's Community Connectors and Conversation Officers.

- 14. VCSE organisations represented the experiences and needs of disabled people, women experiencing domestic violence, refugees, people experiencing housing and financial vulnerability, young people, older people, people using food banks, and some faith groups.
- 15. All participants were invited to be candid, on the basis that contributions would be anonymised and any quotes non-attributable. To facilitate this, no demographic data was captured.
- 16. Our **street engagement** comprised interviews with 138 people from across the city, with groups and individuals interviewed outdoors and indoors, in cafes, community spaces, and at bus stops, libraries, shops and school gates.
- 17. Some demographic information was recorded for the on-street engagement, but it was not possible to gain accurate demographics across the piece, noting that submission of such information was voluntary.
- 18. However, engagement can be generally described as with more women than men, and more older people (40+) than younger people. This included some sixth-formers, university students, parents of young children and pensioners as well as many working age adults.
- 19. Many of those consulted on-street had some sort of physical or mental health condition, but fewer people had an identified disability; some were experiencing insecure housing or were previously homeless.
- 20. Most interviewees were of White British ethnicity, but people of Polish or other Eastern European backgrounds, and those from African and Asian diaspora origins including migrants and Black British people, were also interviewed.
- 21. In the main, people lived or worked in Norwich, with some commuting in from surrounding districts or counties. As per above, given the limited demographic data, we have not broken-down views by identity or position.
- 22. There were 690 responses across three **online surveys** on <u>Get Talking</u>

 <u>Norwich</u>: one aimed at council staff, a public survey, and an accompanying

 <u>map-based survey</u> where people were invited to add a pin to the map to show

 us:
 - a. What you are doing and what you value.
 - b. What do you love about Norwich.
 - c. What ideas do you have that can make Norwich even better.
- 23. **Norwich City Council staff engagement** included three focus groups with staff representing different teams and levels of seniority/tenure; three 'playback sessions' with senior managers; and an all-colleague survey, hosted on Get Talking Norwich and promoted throughout November.
- 24. All participants were invited to be candid, on the basis that all contributions would be anonymised and any quotes non-attributable.

- 25. Insights from previous Community Conversations were also gathered. This included data that has been collated from conversations by Community Connectors and Community Conversation Officers since 2022. The conversations came from six areas:
 - Heathgate / Mousehold / Cowgate
 - Lakenham
 - Mancroft
 - Mile Cross
 - North Earlham
 - West Pottergate / Russell St.
- 26. Consultation with **council tenants** included a 90-minute focus group with four council tenants, all of whom are involved in tenants' associations. In addition, council tenants and some people who live in private rented accommodation were consulted during the street engagement activity described above.
- 27. As per above, participants were invited to be candid, on the basis that all contributions would be anonymised and any quotes non-attributable. To facilitate this, demographic information was not requested.
- 28. **Member and partner consultation** comprised four workshops with elected members and one with partners and cabinet. Those unable to attend in person were invited to submit responses by email. The workshops comprised individual group sessions for:
 - Cabinet
 - Labour group
 - Opposition group (Greens and Liberal Democrats)
 - City vision partners and cabinet (joint)
 - The Climate and Environment Emergency Executive Panel
- 29. As the city's future workers, parents, and leaders, it was important to consider the views of **young people** in shaping the plan. However, consultation with a representative of Norwich's main charity supporting young people (Mancroft Advice Project, MAP) revealed that the council would need to engage with a wide number of young people in order that feedback was representative and meaningful.
- 30. Instead, MAP advised that young people will not have changed their priorities since the work undertaken to inform the City Vision. Thus, in response, that consultation was used as a basis for engagement, ensuring that views were captured in the plan's development.
- 31. It is worth noting that the consultation process revealed a strengthening consultation fatigue developing amongst young people as well as amongst other consultees. It is hoped that this may be addressed as the delivery

- planning process and performance framework are developed. Within these processes lies the opportunity to engage and excite the input of all user groups by feeding back to people and actively linking the council's actions to the responses received from consultation.
- 32. A representative of MAP was consulted as part of the individual stakeholder interviews described above, and the priorities expressed by young people during the consultation period for the City Vision 2040 have been incorporated into the development of the plan as advised.
- 33. Data about the demography of respondents to the engagement activities was invited voluntarily and then anonymised. This enabled franker and more meaningful discussion. As a result, any data gathered cannot be linked to comments and so cannot be used to weight the ideas of any particular audience or group.

Additional Data

- 34. In synthesising their final findings, the research consultants also considered the following information and incorporated it into feedback, so helping to provide as informed a view as possible:
 - Norwich 2040 City Vision
 - Corporate Plan 2022-26
 - Other council policies, plans and strategies
 - Equality Information Reports from 2016-2023; the draft Equality, Diversity and Inclusion Strategy and the public consultation for this strategy
 - The final report of the LGA Corporate Peer Challenge 2023 and the council's response to LGA recommendations
 - Data derived from the Get Talking Norwich engagement platform
 - Budget consultation 2023/24 analysis full report
 - Norwich 2011 to 2021 census overview
 - Norwich headlines March 2023 internal briefing paper
 - Norwich headlines August 2023 internal briefing paper
 - Findings from City Vision 2017-18 engagement exercise
 - Data from the City Vision Youth Conference in May 2018 and the City Vision Youth Survey undertaken in the same year.
 - The final report of the Norwich Good Economy Commission
 - Norwich Reducing Inequality Target Areas analysis of indicators October 2022 (a Norfolk Office of Data and analytics (NODA) report)

Findings

35. This section of the report provides a synthesised version of the findings from across all the engagement activities, and other engagement outputs, as set

out above. At the end of this section of the report, a table shows how what people have said has influenced and informed the content of the new plan by mapping the feedback against the priorities and aims of the new plan.

36. A summary of the findings provided by the independent researchers is appended to this report.

Environment

- 37. The findings show that there is clearly a need to protect the city and its environment. References to the environment are woven throughout the findings, as they cut across many of the themes identified, and therefore are not grouped in one specific section. However, the council acknowledges the importance of driving change in this area, which is reflected by the priority **A** climate responsive Norwich in the new plan. Continuing to tackle the climate emergency is vital, with the aim of becoming a net zero council by 2030 and working collectively with city partners for a net-zero Norwich by 2045.
- 38. Decisions made by the council will consider and mitigate the impact on the climate and biodiversity. There is a firm commitment to protect and enhance the city's outstanding parks, green and blue spaces, and our natural environment, so they are vibrant and accessible to everyone, and places where wildlife thrives.
- 39. The focus will be to work with our partners, including the County Council, towards a better-connected Norwich, linking communities to communities and people to opportunity. The ambition is to work together to help make Norwich an exemplar city for digital connectivity and inclusivity.

What people value about Norwich

- 40. Overall, people described Norwich as a good place to live and work, with many having returned to raise families. The physicality of the place is important it's compact and walkable, nothing feels too far away. But it's also easy to access the countryside and the coast.
- 41. Culturally, it's perceived as welcoming and inclusive and generally it feels like a safe place to be. People are proud of Norwich's quirkiness and individuality it feels like a place with a personality that's very distinct from Norfolk as a whole.
- 42. Physically, the built environment has been praised Norwich is seen as a beautiful place, with world-class heritage that people love but are also pleased by the way new buildings have been added to the mix. It's a place with plenty of green space and parks which are particularly appreciated by those with families.
- 43. Norwich offers lots of things to do from a vibrant blend of independent shops and big brand stores to live music, theatre, comedy, and a great food offer.

Economically, these factors contribute to the ability of businesses to offer a lifestyle that helps attract and retain staff. For some bigger businesses the proximity to London is also a bonus as they can attract talent from further afield. The universities are seen to benefit the city, attracting students, and helping build a youthful, skilled workforce for the growing science and technology cluster.

- 44. Some partners describe Norwich as a collaborative place, good at getting things done together. The size of the city is again a factor, helping people build relationships across sectors. A common sense of pride also unifies people, making them want to get involved in improving things.
- 45. People described Norwich as a progressive place, with a high level of engagement across sectors and an appetite to work together to make the city a good place for everybody. The Stirling Prize was highlighted as an example of the level of achievement and recognition of which the city is capable.
- 46. Norwich City Council was praised for caring about the work it does and the people it serves. It is appreciated that the representative flags are flown at City Hall and that efforts are being made to connect with communities through the community connectors. The Living Wage campaign and Good Economy Commission are also seen as positives. It's appreciated that Norwich has managed to keep a significant stock of social housing.
- 47. Business partners spoke of collaborating well with the council in the past. The development of the Norwich 2040 City Vision is seen as a good example of working together across sectors and engaging widely. Building relationships in this way created a platform to produce the Town Deal, and the Business Improvement District has widespread approval.
- 48. Some local health partners report a very well-established close working relationship with the council having worked together on health inequalities over many years. The Interact Project is seen as a good example of effective operational integration between health, the council and VCSE partners, providing a good foundation on which to build for the future.

What people see as the challenges for Norwich

Inequalities

- 49. Whilst many people view Norwich as a good place to live and raise a family, with plenty of activities and access to the coast and green spaces, they also feel that there is a significant wealth gap in the city. Many people are well off and able to enjoy all that the city has to offer, but in some communities, there is entrenched poverty, with some families stuck in a generational cycle of poor educational attainment and low income, insecure work, or unemployment.
- 50. People said that it is not difficult for well-off people to avoid seeing the poverty, and so it's easy to ignore and for nothing to be done about it. Although it was

- acknowledged that recovering from COVID and coping with the cost-of-living crisis are national challenges, there is data to show that some populations in Norwich are disproportionately affected and in need of more and better help.
- 51. There are increasing numbers of people in deep poverty and reliant on food banks and benefits, who feel unseen and unsupported by the authorities. Many people are living with high levels of debt, including a disproportionate number of people living with disabilities and long-term health conditions. There are long waiting lists for mental health support and in some areas, it is impossible to get dental treatment, with some people resorting to DIY fillings.
- 52. There is a call for the council to support people's mental health across all age groups, but particularly for young people, with a lack of confidence and mental health challenges seen to affect their employability and life chances.
- 53. Multiple interviewees mentioned a 'lack of aspiration' among young people, but others challenged this framing. Instead, they believe some people are less confident about how to navigate systems to find and take up opportunities, so they and their families need more help to find the right pathway.
- 54. People would like the council to:
 - a. Address social deprivation holistically and collaboratively, with partners and across services.
 - b. Help people increase benefits income and reduce debt through advice and guidance.
 - c. Focus on Reducing Inequality Target Areas (RITA) and build on the good work already done, to reduce health inequalities and improve levels of social mobility.
 - d. Build on the award-winning social prescribing model.
 - e. Develop a much more sophisticated collective data sharing and analysis capability to guide decision-making.

Inclusion and accessibility

- 55. Whilst many people feel that Norwich is welcoming, friendly, neighbourly, and inclusive and generally feels like a safe place to be, some sections of the population have a different experience. Disabled people find Norwich difficult to navigate, describing many access problems on buses, and expensive parking. Disabled people find it harder to get jobs in Norwich and there is a lack of adapted housing.
- 56. There is a sense that Norwich is not keeping up with its changing diversity, with some black people feeling less welcome and included, experiencing racism in schools, and feeling unsafe on public transport.
- 57. In the outer estates, people are concerned about rising violence, anti-social behaviour, drug use and dark streets at night. People spoke of incidents of hate crime against disabled, gay, and homeless people in Norwich.

- 58. Poor transport options add to the inaccessibility to the city centre, with the disabled in particular needing to rely on cars to access Norwich but feeling that this isn't recognised or well supported.
- 59. The historic city centre doesn't lend itself well to the needs of those with disabilities, but it is believed that accommodations could be made if there was greater awareness and appetite among decision-makers, and a more active and equitable relationship between access groups and planners. People reported a general lack of disability infrastructure around the city; a lack of disabled parking; ramps into buildings; and safe crossings. Of particular concern are road layouts that put disabled people in a shared space with vehicles, and Beryl e-scooters left in places where they become hazards.
- 60. Digital exclusion is a significant concern, with a sense that the council is trying to cut costs by pushing its services online, without recognising that for some people (and with some issues) this will never be a viable option. A choice of online, telephone and face-to face contact is preferred. Having a dedicated inclusion team is seen as important to ensure there is clarity over responsibilities, consistent contact points and in-house expertise.
- 61. People would like the council to:
 - a. Consider the needs of disabled people better in housing, transport, job support and access to the built environment.
 - b. Celebrate increased ethnic and racial diversity, along with LGBTQIA+ identity.
 - c. Take stronger action on race hate crime and race discrimination.

Jobs and the economy

- 62. Whilst many people view Norwich as a good place to work, with higher wages than in surrounding areas, it is reported to be an expensive place to live with increasing housing costs but low rates of pay. People are concerned that the economy doesn't work for everybody in the city and that employment opportunities are limited. They feel that the gig economy is increasing the number of low paid, insecure jobs, while the Living Wage Campaign has 'stalled'. There is a desire for low wage employment to be safer and more secure; for high wage employment to be more accessible for women and other underrepresented groups, and for more employment opportunities that help retain graduates.
- 63. People recognised the importance of the independent business sector in Norwich and want to see them supported to thrive. They want to see empty shops used for business startups, people helped to start businesses, and the city promoted to visitors and made accessible so that these businesses can do well.
- 64. Some people had experience of the difficulties facing businesses in recruiting skilled staff for available vacancies and want to see appropriate organisations do more to train people to fill these vacancies.

- 65. In general, people want a more joined up approach to helping young people develop the right skills for the high skilled, well-paid jobs of the future. This includes improvements to the careers advice offered and better links between skills development and training to opportunities in low carbon construction, hospitality, caring and retail.
- 66. People believe that building skills in sustainable development and low carbon construction will also support the drive to tackle the city's carbon footprint. There is a strong desire to grow a fair, low-carbon, 'good' economy in line with the image of Norwich as an independent and progressive city but putting this into practice needs a clear strategy.
- 67. Norwich is seen as geographically isolated, "out on a limb", making it harder to attract investment. Some business partners believe better transport infrastructure is needed to attract big business, particularly better road and rail links to London and the Midlands. Others highlighted the lack of a high quality, high-capacity venue for conferences and concerts, and 5-star accommodation that would draw more people into the city for longer, higher value visits.
- 68. It was raised that there is the opportunity to recognise the value of Norwich's vibrant social enterprise sector and to promote values-aligned employment.
- 69. People from across the city spoke of the need to recognise, celebrate, and publicise the many strengths that Norwich has. There is frustration about being a "hidden gem" and a desire to create an ambitious, aspirational "story of Norwich" to attract inward investment and businesses to relocate, to recruit and retain new employees and make a case to central government for funding.

70. People would like the council to:

- a. Focus on developing a truly inclusive economy, including pathways to growth for all the areas within the city/local area.
- b. Create a brand story to attract visitors and businesses with its unique blend of history, progressive action, and world class cultural offer.
- c. To use convening power to build connections within the business community, particularly between start-ups and potential investment opportunities.
- d. Work to attract more high-tech and science sector businesses to the city.
- e. Prioritise connectivity and accessibility to enable commuting, leisure, tourism, and access to services. The city needs much better public transport, cycle routes and more Park and Ride.
- f. Advocate for better rail and road connections to London and the Midlands.
- g. Grow the creative and cultural offer, strengthening collaboration between the council and the arts and cultural sector to develop a more strategic approach.

Built environment and redevelopment

- 71. While many people view Norwich as compact, walkable, and beautiful with unique shopping options, historic buildings and institutions and a thriving arts and culture scene, how the city is redeveloped is a major concern, although in different ways.
- 72. Many reported the city centre as in decline, with shops closing, litter and more people sleeping rough; clashes between pedestrians, e-bikes and scooters and badly thought-out street furniture. Many believe empty retail space should be repurposed to address the lack of housing or for community use.
- 73. There's a desire for a range of new housing to be built, not just luxury homes. And there's much pride in the Stirling Prize-winning Goldsmith Street development, which many see as an approach to be followed further. There's a fear of low quality, "identikit" estates, and of high density, overly tall developments. And equally there are fears that gentrification will price people out of their neighbourhoods and remove highly valued community shops and resources.
- 74. Many expressed the need for more community spaces.
- 75. Universally, public transport comes in for heavy criticism. Buses are reported to be old, unreliable, dirty, slow, and expensive with limited operating hours, making them impossible to rely on to get to work and limiting people's access to activities on Sundays or in the evening. The unreliability of public transport is seen to be increasing car use and creating traffic congestion, leading to long delays.
- 76. Drivers complain about feeling pushed out of the city by parking costs and roadworks, but with no viable alternatives, especially for commuting and for leisure visits in the evening. Cycling is seen by some as a possible alternative but for many it is thought too dangerous. Responses to new cycling infrastructure are largely positive but some layouts are incoherent and disjointed, adding to feelings of lack of safety.
- 77. There is a real demand for improvements in public transport and sustainable transport options, including the need for another Park and Ride on the east side of Norwich. We heard this from everyone: shoppers, commuters, pensioners, disabled people (who rely on buses). People also recognise that Norwich is a walkable city and feel that more can be done to promote walking and make it easier to navigate the city.
- 78. We heard that people want to see Norwich's assets protected its heritage, parks, rivers, and green spaces, whilst also being imaginative about future development and bringing new modern buildings and architecture into the mix. People want the Anglia Square redevelopment to go ahead quickly too [since the engagement took place, the developers, Western Homes, have cancelled their plans to redevelop Anglia Square].

- 79. There is concern that Norwich's environment is under threat, with mentions of river pollution, fly tipping, litter, and traffic pollution.
- 80. People would like the council to:
 - a. Support active transport choices by making cycling infrastructure more coherent and safer, and improving conditions for pedestrians.
 - b. Explore transport innovations including using disused railways to support light rail/guided buses.

Housing

- 81. While it is understood by many people that housing is more affordable in Norwich than London and other cities, housing in particular illustrates what some called the "chasm between the haves and have-nots". The lack of suitable, affordable housing was mentioned many times. Along with limited temporary accommodation, which means some residents are sent out of the area while they wait for a homeless decision, and some families are temporarily housed alongside those with significant substance misuse problems.
- 82. The city centre is seen as distinct from the estates on the outskirts, with the majority of investment being in the centre and the estates suffering from an impoverished, neglected public realm particular examples include a lack of play-space, rundown stairwells, fly tipping and overgrown verges, hedges, and communal land. The people who live on these estates feel cut off from the city centre, along with all the attractions and opportunities it has to offer. This is due in part to barriers such as public transport.
- 83. For many the private rented sector is problematic, with intense competition for properties, high rents and often poor-quality accommodation offered by landlords who neglect their responsibilities. Some people questioned the impact of student accommodation on housing supply for residents and of transient tenants on community cohesion.
- 84. Having retained a large stock of social housing is seen as a positive about the city. However, council tenants relayed a number of significant issues, particularly around allocations, empty properties, and maintenance. Core to all the issues is a sense that communication and contact with the council is too difficult. It was noted that there is a drive to digitalise contacts, but this is a significant barrier to those who are unable to get online.
- 85. Maintenance issues are felt to be very poorly handled, with long waits, poor quality work and lack of consideration for tenants' feelings of safety. There are seen to be many unallocated properties sitting empty for significant periods of time, which is resented, particularly by those who experienced long waiting lists for homes.
- 86. People would like the council to:

- a. Ensure all housing within the city is safe, liveable and energy efficient, improving living conditions and cost of living through retrofit, better maintenance, and licensing of private landlords.
- b. Build on flagship sustainable housing to link housing stock improvement, decarbonisation, and developing future skills, to drive market demand for commercial retrofitting.

More collaboration with communities

- 87. While many people recognise that community and faith organisations offer spaces and support for the most vulnerable and create volunteering opportunities, funding is an ongoing problem, with many struggling with rising costs for renting and running the spaces they need and difficulty recruiting volunteers. This is compounded by rising demand as these organisations are supporting increasing numbers of people, many with multiple and complex needs, including mental health issues and homelessness.
- 88. The sector wants better and more consistent, strategic engagement with the council and are keen to step up as partners, provided there is realism about what they can do and good commissioning processes which encourage cooperation. VCSE organisations hold large amounts of data that could help build a more rounded picture of residents' needs and want the ability to share this in support of collective decision-making.
- 89. Residents recognise the council is stretched and are willing to step up and do their bit. They want the council to facilitate this through grants, encouragement, access to council buildings and permission for people to solve problems and take care of their local area. The council's Community Conversations programme is seen as a good starting point to develop stronger relationships with communities and understand the opportunity for greater levels of neighbourhood working.
- 90. People would like the council to:
 - a. Empower local communities to unlock support at the hyper-local level.
 - b. Build and develop greater community cohesion through asset-based community development.
 - c. Overcome consultation fatigue by building better long-term relationships with communities, actively seeking to better understand their needs; involving residents in decision-making processes and developing co-production approaches to service design.

More collaboration across the city and the county

91. Many people shared the view that Norwich is a collaborative place, where people are good at getting things done together. The size of the city helps people build relationships across sectors. However, despite positive experiences of collaboration in the past, some in the business community feel that the council has in recent years felt like it has turned more inward-looking.

- 92. The Norwich 2040 City Vision Partnership provides an established collaborative platform on which to build and shows a strong appetite among partners to work together for the benefit of all, with an opportunity for greater and more equitable involvement of the VCSE.
- 93. There is recognition of the challenges of having a t5wo-tier local government system, but people see a need for much stronger alignment and collaboration with neighbouring and overlapping local authorities. Many people referred to the relationship between the city and county councils as "problematic". For some this was seen most clearly in disjointed services, e.g. people in need of both housing and social care support can "fall through the gaps" between the two councils' services. It is recognised that the two councils are led by different political parties, but people expressed a strong desire for this not to get in the way of working more closely together.
- 94. In particular there is a clear ask of the city council and county council to work to solve problems together that aren't always within its direct power, for example, transport, education, public realm, and social care. People feel that the county council has gaps in its knowledge of Norwich and working more closely with the city council could help bridge those.
- 95. People suggested the city council could be working more in partnership with organisations supporting communities in the city.
- 96. Norwich has a very strong arts and culture offer, which is appreciated by residents, attracts visitors, and is also recognised nationally and internationally. The sector would like to see the city take a more strategic approach to support and develop the creative and cultural sectors, with a new cultural strategy aligned to the corporate plan.
- 97. People would like the council to:
 - a. Reinvigorate the Norwich 2040 City Vision and support the partnership to make stronger collective commitments to action.
 - b. Build on the history of effective collaborative working to reconnect with business and VCSE sectors as key partners.
 - c. Use convening power to help organisations to align and do more together, supporting connection and collaboration across the whole place.
 - d. Further develop operational integration between council, health, and VCSE partners.
 - e. Grow the creative and cultural offer, strengthening collaboration between the council and the arts and cultural sector to develop a more strategic approach.
- 98. It is clear from the findings that there is much to protect and enhance to ensure our city remains exceptional as well as meeting the challenges head on and planning for the future.



Resident and stakeholder insights report Executive Summary

Prepared for Norwich City Council by Collaborate CIC

January 2023

Page 91 of 252



What

- Summary of collated insights from the public, gathered through an intensive programme of citywide resident and stakeholder engagement Nov-Dec 2023.
- Conducted by Collaborate CIC with support from colleagues at Inner Circle Consulting on behalf of Norwich City Council.

Why

- Undertaken to inform the new Corporate Plan 2024- 2029.
- Designed to provide strategic insights into what people across the city want and what they expect from the city council.
- Used to shape the council's vision, performance framework, delivery plan and operations - to put 'residents and customers at the heart of everything it does'.

How

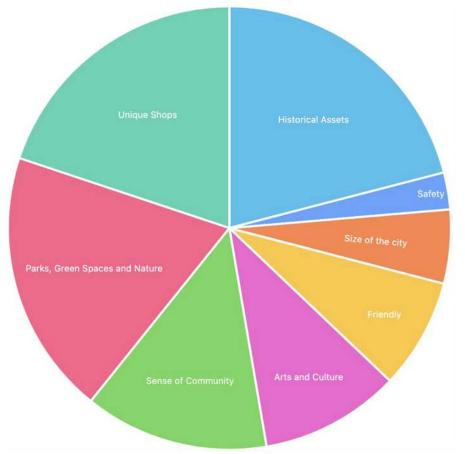
900+ people and organisations contributed their views through engagement activities including:

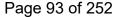
- Stakeholder interviews
- Workshops
- Panel discussion
- Focus groups
- Street outreach
- Online surveys
- Data from previous consultations, reports etc



What do you like most about our city?

Responses from the public survey

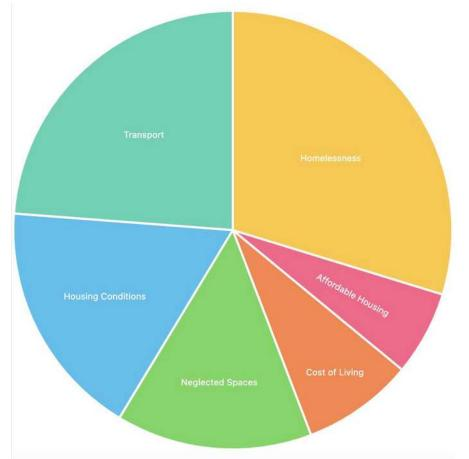






What do you think the main challenges facing the city are?

Responses from the public survey



Page 94 of 252



Norwich is a good place to live and raise a family, with plenty of activities and access to the coast and green spaces.

People want action on inequalities

- City has a mix of prosperity and entrenched poverty, with some families stuck in a generational cycle of poor education and low income, insecure work or unemployment. High housing costs and low rates of pay make it an expensive place to live; increasing numbers of people in deep poverty rely on food banks and benefits, feel unseen and unsupported; disproportionate impact of COVID and cost of living crisis on some.
- High levels of debt, disproportionately affecting those with disabilities and long-term health conditions; long waiting lists for mental health support calls for council support for mental health for young people to reduce impact on employability and life chances; disadvantaged young people struggle to access opportunities, stigmatised as 'lacking aspiration'.
- Need holistic, collaborative approach to address social deprivation maximise benefits income and reduce debt through advice and guidance;
 focus on Reducing Inequality Target Areas (RITAs) and social mobility;
 build on social prescribing model etc.



Norwich is a good place to work, with higher wages than in surrounding areas. Lifestyle helps attract and retain talent. Universities provide the city with research and data, attract new people and help build a youthful, skilled workforce

People want action on jobs and the economy

- Concern that gig economy is increasing low paid, insecure jobs while the Living Wage Campaign has stalled; calls to make low wage employment safer and more secure, high wage employment accessible for women and other underrepresented groups.
- People want a more joined up approach to helping young people develop the right skills for the high skilled, well paid jobs of the future; and to creating employment opportunities that help retain graduates.
- Norwich seen as geographically isolated, making it hard to attract investment. Needs better transport infrastructure to attract big business.
 Potential for a high quality, high capacity venue for conferences and concerts, and 5 star accommodation to attract longer, higher value visits.
- Focus on attracting investment, supporting businesses, creating employment opportunities; create an ambitious, aspirational "story of Norwich" as a destination for tourism and innovation to attract investment, new businesses and talent, and funding.



Norwich is welcoming, friendly, neighbourly and inclusive and generally feels like a safe place to be. Quirkiness and individuality give it a distinctive personality.

People want action on safety, inclusion and accessibility

- Although for many Norwich is a safe and welcoming city, some people sense the city is not keeping up with increasing diversity, with some Black people feeling less welcome and included, experiencing racism in schools and feeling unsafe on public transport. Concerns about rising violence, anti-social behaviour, drug use and dark streets at night. We heard of incidents of hate crime against disabled, gay and homeless people in Norwich.
- Lack of accessibility infrastructure disabled parking, ramps into buildings, safe crossings. Concern over drive for online services - for some people (and some issues) not a viable option. Prefer choice of online, telephone and face-to face contact. A dedicated inclusion team needed to ensure clarity over responsibilities, consistent contacts and in-house expertise.
- Celebrate increased ethnic and racial diversity along with LGBTQ identity; take stronger action on race hate crime and race discrimination. Better consideration of disabled people in housing, transport, job support and access to the built environment.

collaborate

Norwich is compact, walkable and beautiful with unique shopping options, historic buildings and institutions and a thriving arts and culture scene.

People want action on the built environment & redevelopment

- City centre seen as in decline, with shops closing, litter, more rough sleepers and a fear of crime; clashes between pedestrians, e-bikes and scooters and badly thought out street furniture. Many want empty retail space to be repurposed to address the lack of housing and/or for community spaces. Concern about threats to the natural environment from pollution, flytipping, and traffic.
- Concerns about potential redevelopment plans. People want a range of new housing, not just luxury homes, but fear low quality, "identikit" estates, and also high density, overly tall developments. Also fear of gentrification pricing people out and replacing valued community shops/resources.
- Multiple, strong calls for improved transport: unreliable, expensive buses, congestion, road works, safe cycle infrastructure, walkability.
- Calls to protect heritage, parks, rivers and green spaces and to prioritise cultural leadership, equitable funding opportunities, and strategic connections with arts and cultural institutions.



Housing is more affordable in Norwich than London and other cities. Social housing and the role the council plays as a landlord is valued.

People want action on housing

- General lack of suitable, affordable housing and temporary accommodation. Large social housing stock viewed positively but significant concerns around allocations, empty properties and maintenance - difficulty in contacting the council; some estates suffer neglected public space e.g. lack of play-space, rundown stairwells, fly tipping and overgrown verges, hedges and communal land.
- Residents outside the centre feel cut off from attractions and opportunities on offer; poor public transport is a barrier to access.
- Private rented sector intensely competitive, high rents and often poor quality accommodation offered by neglectful landlords; disabled people at disproportionate risk of homelessness; lack of adapted housing; concerns over impact of student accommodation on housing supply, and of transient tenants on community cohesion.
- Ensure all housing within the city is safe, liveable and energy efficient, improving living conditions and cost of living through retrofit, better maintenance and licensing of private landlords.



Community and faith organisations offer spaces and support for the most vulnerable and create volunteering opportunities.

People want more collaboration with communities

- Large and thriving third sector but many struggling to find volunteers and enough resources to keep the doors open, alongside rising demand from people with multiple and complex needs, including mental health issues and homelessness; want consistent, strategic engagement with the council and ability to share data and insights to support decision-making.
- People recognise the council is stretched and are willing to step up and do their bit. They want the council to facilitate this through grants, encouragement, access to council buildings and permission for people to solve problems and take care of their local area; empower local communities, unlock support at the hyper-local level; build and develop greater community cohesion through asset based community development.
- Overcome consultation fatigue by building long term relationships with communities, actively seeking to better understand their needs, involving residents in decision-making processes, and developing co-production approach to service design.

Page 100 of 252



Norwich is collaborative place, where people are good at getting things done together; the size of city helps people build relationships across sectors.

People want more collaboration across the city & county

- Despite past positive collaboration some in the business community feel that with changes in senior leadership, the Council has become more inward-looking, engagement has been more piecemeal and some goodwill has been lost. City Vision 2040 Partnership provides an established platform for collaboration on which to build, and shows a strong appetite among partners to work together for the benefit of all, with an opportunity for greater and more equitable involvement of the VCSE.
- Opportunities: further develop operational integration between Council, health, and VCSE partners; grow the creative and cultural offer, strengthening collaboration between the Council and the arts and cultural sector to develop a more strategic approach.
- Strong request for improved collaboration between City Council and County Council, especially on issues beyond direct control.
- Council should use convening power to support connection and collaboration across the whole place.



Thank you

<u>Collaborate</u> is an innovative social consultancy building the thinking, culture and practice of collaboration to help us meet the challenges of the twenty-first century together. For more information about this report please contact <u>jenni@collaboratecic.com</u>.

Page 102 of 252



Committee name: Council

Committee date: 12/03/2024

Report title: Adoption of the Greater Norwich Local Plan

Portfolio: Councillor Stonard, Leader of the council

Report from: Executive director of development and city services

Wards: All wards

OPEN PUBLIC ITEM

Purpose

To consider the outcome of the examination into the Greater Norwich Local Plan (GNLP) and to adopt the Greater Norwich Local Plan.

Recommendation:

It is recommended that Council:

- (1) notes the inspectors' report (in <u>annex 1</u>) and the required main modifications in appendices 1 to 5 (available from <u>this link</u>);
- (2) adopts the modified GNLP (documents J2.1 to J2.11 inclusive available from this link); and
- (3) delegates authority to the Executive Director, Development and City Services to publish the Adoption Statement and accompanying documents making the GNLP part of the Adopted Local Plan for Norwich.

Policy framework

The council has five corporate priorities, which are:

- People live independently and well in a diverse and safe city.
- Norwich is a sustainable and healthy city.
- Norwich has the infrastructure and housing it needs to be a successful city.

- The city has an inclusive economy in which residents have equal opportunity to flourish.
- Norwich City Council is in good shape to serve the city.

This report's content addresses the following corporate aims of: Norwich is a sustainable and healthy city; and Norwich having the infrastructure and housing it needs to be a successful city.

This report also addresses the refine and deliver the strategic framework for city development priority in the Corporate Plan

This report helps to meet the following objective of the COVID-19 Recovery Plan: Item 5: Housing, regeneration and development:

- Make progress on the Greater Norwich Local Plan to put in place a framework to guide development in the city and encourage it to be well designed and genuinely sustainable.
- Make the most of its own land holdings and financial capability to maximise rates of housing delivery through exemplary homes that meet the needs of the people of Norwich and develop a pipeline of sites that can be delivered over the medium to long-term.

Report details

Introduction

- 1. The report by independent Inspectors Mike Worden BA (Hons) Dip TP MRTPI and Thomas Hatfield BA (Hons) MA MRTPI into the soundness and legal compliance of the Greater Norwich Local Plan (GNLP) has been received. In line with the requirements of the Regulation 25 of the Town and Country Planning (Local Planning) (England) Regulations 2012 (as amended), a publication notice and the inspectors' report were published on the GNLP and the partners' websites on February 20th. Interested parties were also notified of the publication of the report.
- 2. The inspectors conclude that, subject to the inclusion of the main modifications they recommend being incorporated into the plan, the GNLP is sound and can be adopted as part of the local plans for Broadland, Norwich and South Norfolk.
- This report provides a summary of the development and content of the GNLP and
 of the inspectors' examination conclusions. It proposes that Council adopts the
 modified GNLP.
- 4. Annex 1 contains the inspectors' report which summarises the main modifications required to make the plan sound. These changes are detailed in appendices 1 to 5 (documents J1.2 to J1.6 inclusive available from this link).
- 5. The GNLP, including the main and additional (minor) modifications, is in documents J2.1 to J2.11 inclusive available from this link.
- 6. If the councils resolve to adopt the GNLP, Adoption Statements will be placed on each of the three councils' websites in line with Regulations 17 and 26 of the Town and Country Planning (Local Planning) (England) Regulations 2012 (as amended).
- 7. The Sustainability Appraisal of the plan consists of a number of documents. It is available from section J4.2 here. To meet the requirements of Regulation 16 of the SEA Regulations, an Environmental Adoption Statement will be published with the GNLP's Adoption Statements. It is available in section J4.1 here.
- 8. Cabinet will consider this matter at its meeting on 6 March 2024. For Council to consider this matter it needs to have recommended the plan's adoption.

Background

- 9. Greater Norwich has an excellent record of partnership working. We were one of the first partnerships nationally to adopt a joint local plan, the Joint Core Strategy, in 2011 (only 16 areas have adopted joint plans in England).
- 10. Since 2013, we have taken a successful and unique approach by pooling Community Infrastructure Levy (CIL) income from developers to help to pay for the infrastructure improvements we need. We have also worked with all the Norfolk planning authorities and with infrastructure providers and environmental bodies to plan together for our strategic needs across the county and with Suffolk. As a result, growth has been well-planned, with new infrastructure delivered to support it, whilst at the same time protecting and enhancing our special environment.
- 11. Local plans set the development framework for an area, usually for the next 15 years. To do this, they:
 - Contain planning policies which are the basis for deciding whether to approve planning applications.
 - Allocate sites for development, including homes and employment sites, which respond to evidenced local needs and opportunities.
 - Ensure that buildings and places are sustainable, beautiful and of a high quality.
 - Facilitate the delivery of local infrastructure, such as new schools, health and community facilities, transport, and green infrastructure such as parks, street trees, local wildlife areas and woodlands.
 - Protect and enhance the natural, built and historic environment.
 - Respond to climate change and support nature recovery.
- 12. National policy requires local planning authorities (LPAs) to have local plans which reflect recent changes to the National Planning Policy Framework (NPPF) submitted by the end of June 2025 and adopted by December 2026. Government evidence on local plan progress shows that it takes 7 years, on average, to produce a local plan and that approximately 35% of LPAs have adopted a local plan in the last 5 years.

The GNLP and other local plan documents

13. On adoption, the GNLP will supersede the current JCS and the Norwich and Broadland site allocations plans, along with the majority of South Norfolk's site allocations plan. It consists of the strategy for growth, the site allocations to

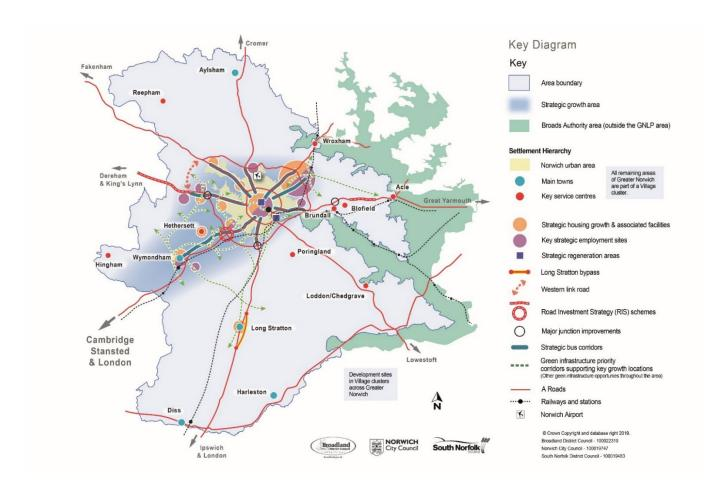
- implement that strategy and a monitoring framework. Resulting changes to the adopted Policies Map are available in section J3 <u>here</u>.
- 14. Allocations will be made in a separate plan in the smaller villages in South Norfolk through the South Norfolk Village Clusters Housing Allocations Local Plan. The Diss, Scole and Burston area allocates sites though their Neighbourhood Plan.
- 15. As well as making new site allocations, the great majority of the undeveloped sites in the site allocation plans adopted around a decade ago are re-allocated through the GNLP.
- 16. The GNLP will not replace existing adopted Area Action Plans (AAPs) for Long Stratton, Wymondham and the Growth Triangle (NEGT), though in some cases additional allocations are made through the GNLP in these areas. The GNLP will be used in conjunction with the adopted AAPs, development management (DM) plans for the three districts and Neighbourhood Plans.

The GNLP Strategy

- 17. The growth strategy in the GNLP builds on and further develops the strategic approach taken in Greater Norwich in recent years and has been developed through detailed community and stakeholder consultation. Its development has taken account of a broad range of issues and views. It is well-evidenced, meets the plan's objectives and has now been endorsed by the government appointed inspectors through its examination.
- 18. The GNLP provides for up to 45,050 new homes, a jobs target of 33,000 jobs and 360 hectares of employment land from 2018 to 2038. It will ensure that Greater Norwich's housing and jobs needs will be fully met in a sustainable manner, supporting the growth of the post carbon economy, assisting in tackling climate change and protecting and enhancing the many environmental assets of the area.
- 19. This will be achieved through the strategy focussing the great majority of growth in and around the Norwich urban area and the fringe parishes, the towns and the larger villages, together with some growth in smaller villages to support local services as follows:
 - 62% of the new homes will be in the Norwich urban area and the fringe parishes. These homes will be provided firstly through infill and regeneration sites (including East Norwich and Anglia Square which are identified as strategic regeneration areas) to maximise brownfield capacity. Despite recent events concerning Weston Homes, it is important that the Anglia Square allocation remains in the plan to assist in bringing the site forward for development. Secondly, urban extensions will play a significant role in delivering development. The largest urban extension is the Growth Triangle to the north-east of the city in Broadland, providing just over 10,000 homes to 2038, as well as jobs and infrastructure (including a secondary school). This

- now includes a new strategic allocation at White House Farm, Sprowston. Extensions to the north-west of the city at Taverham (a new strategic allocation), to its west at Easton, Costessey and Three Score and south-west at Cringleford provide other strategic housing growth locations.
- 15% of the new homes will be in the main towns. There are new sites in Aylsham, Diss (partly through its Neighbourhood Plan), Harleston and Wymondham, with no additional sites in Long Stratton.
- 8% of the homes will be in the key service centres (new sites are allocated in Acle, Blofield, Hingham and Loddon).
- 9% of the homes will be in the village clusters covering the remaining rural areas of Broadland and South Norfolk. These sites will provide growth to meet local needs and support local services.
- 6% of the homes will be provided by windfall development.
- 20. The strategy provides the majority of employment land at strategic sites (at Norwich City Centre, the Norwich Airport area, Browick Interchange Wymondham, Longwater, Rackheath, Broadland Business Park, Broadland Gate, Norwich Research Park, Hethel and the Food Enterprise Park at Easton/Honingham). Allocations also provide smaller sites with local job opportunities.
- 21. The strategy includes a strategic growth area promoting Greater Norwich's economic strengths and sectors and linking via the Cambridge Norwich Tech Corridor to other regional and national growth corridors centred on Cambridge. The increased focus on the strategic growth area defined in the GNLP assists consideration of future strategic approaches, potentially including a new settlement or settlements.
- 22. This approach will both assist the ability to access external funding and emphasise the role that Norwich, in particular the city centre as a regional centre for jobs, retailing, leisure, entertainment and cultural activities, and the Norwich Research Park (NRP) for employment, play as a driver of the regional economy, generating travel and contributing to the economy. This strong focus on the strategic growth area will assist strong economic growth in the area. It will also provide for the co-location of jobs and homes, providing strong links to services, education opportunities and other facilities, at the same time promoting active and sustainable travel.
- 23. The strategy also promotes the protection and enhancement of the built and natural environment and local landscapes. This is done through the further development of the green infrastructure network and the retained strategic focus on continued protection of river valleys and strategic gaps.
- 24. The GNLP promotes a pro-active approach to housing delivery through only allocating housing sites where a reasonable prospect of delivery has been evidenced. The plan also provides choice and flexibility by ensuring there are enough committed sites to accommodate 11% more homes than "need", should

- they be required to offset any non-delivery. Additional opportunities will be provided through windfall development.
- 25. As such, the proposed strategy offers the opportunity to strengthen Greater Norwich's role as a key part of the national economy. Economic growth in Greater Norwich is set to be in key sectors that will assist in the national and international adaptation to a post carbon economy, including in plant sciences and high value engineering.
- 26. Taken together, these measures will ensure that housing needs to 2038 will be fully met in sustainable manner, supporting the growth of the post carbon economy in Greater Norwich and more widely, assisting in tackling climate change and protecting and enhancing the many environmental assets of the area.
- 27. The GNLP Strategy is summarised in the plan's Key Diagram below.



Key points on GNLP content for Norwich

28. GNLP Policy 1 provides the overall growth strategy for the area and Policy 7.1 the strategic policy for Norwich and its fringe areas in Broadland and South Norfolk. These are supported by site specific allocations.

- 29. As set out above, Norwich and its fringe will be the area's main focus for jobs, homes and service development to enhance its regional centre role and to promote major regeneration, the growth of strategic and smaller scale extensions (mainly outside the Norwich City Council area) and redevelopment to support neighbourhood renewal.
- 30. The Norwich City Council area will provide around a quarter (around 10,725) of the new homes for Greater Norwich between 2018 and 2038. The plan allocates two Strategic Regeneration Areas (SRAs) at East Norwich and the North City Centre (focussed on Anglia Square), the remainder of the strategic urban extension at Three Score, 16 sites for mixed use development including housing and 16 sites for housing development (see annex 2 for the Norwich site allocations). This approach maximises brownfield capacity in the city.
- 31. Employment growth is mainly focussed on strategic employment sites which are all in the strategic growth area. This includes sites in the Cambridge Norwich Tech Corridor (e. g. the Norwich Research Park which includes UEA). Norwich city centre will provide for expansion of office, digital and creative industries and leisure uses on several mixed-use sites. Norwich Airport will provide for aviation related and wider employment uses. There are expanded employment opportunities and expanded employment sites in smaller industrial areas such as Hurricane Way. The plan's employment strategy will place the focus on low carbon, high growth economic sectors including health research, agri-food, high value engineering and ICT/digital. Growth of these sectors will help Greater Norwich to play a key role nationally and internationally in assisting the transformation to a post carbon economy.
- 32. Norwich city centre's strategic role as the key driver for the Greater Norwich economy will be strengthened. Development in the city centre will provide a high density mix of employment, housing, leisure and other uses. Intensification of uses will be supported within the city centre to strengthen its role as a main regional employment, retail, cultural and visitor centre, providing a vibrant and diverse experience for all.
- 33. The plan has a major focus on regeneration. It provides for high density development of around 3,000 homes and 4,100 jobs to 2038 at the sustainable mixed-use quarter, the East Norwich SRA. Development will be guided through a masterplan covering a broad range of issues including transport and community infrastructure, local retailing and sustainable energy supplies. The plan also provides for over 1,600 homes in the Northern City Centre, along with a new Large District Centre at Anglia Square. In addition, the plan includes brownfield development sites elsewhere in the city centre. Smaller brownfield sites will support neighbourhood-based renewal, with densities highest in the most accessible locations. As stated above, the site allocations within Norwich are listed in annex 2 of this report.

- 34. Development at the UEA will cater for up to 5,000 additional students by 2038 through intensification of uses within the campus and its limited expansion.
- 35. Enhancements to the green infrastructure network will include links to and within the Wensum and Yare Valleys, the Marriott's Way and Mousehold Heath to provide links within the city and out to the open countryside, along with local networks. The critical environmental issues related to nutrient neutrality and visitor pressure on internationally protected habitats will also be addressed by the plan.
- 36. The plan sets the affordable housing requirement at 33% for the majority of Greater Norwich and 28% in the city centre due to higher development costs. The policy allows for flexibility over this requirement where a viability assessment can show that there are exceptional site-specific circumstances. The affordable housing should generally be provided on-site and there is also flexibility over tenure current evidence shows a higher social rented requirement in the city.
- 37. Work on design codes will be progressed separately by Norwich to Broadland and South Norfolk. Work is ongoing on a guidance note on Purpose Built Student Accommodation (PBSA) to support policy 5 on homes, on an Advice Note on Biodiversity Net Gain to support policy 3 and on the East Norwich Masterplan SPD to support policy 7.1 and the site allocations at East Norwich.

GNLP Plan making Stages

38. The publication of the inspectors' report is the end of the GNLP's examination. The independent planning inspectors, who are appointed by the Planning Inspectorate on behalf of the Secretary of State, have assessed the soundness of the submitted plan through its examination.

39. Plans are 'sound' if they are:

- Positively prepared i.e. it provides a strategy which, as a minimum, meets the area's objectively assessed needs and is informed by agreements with other authorities:
- Justified it is an appropriate strategy, taking into account the reasonable alternatives, and based on proportionate evidence;
- Effective it is deliverable over the plan period, and is based on effective joint working on cross-boundary strategic matters as evidenced by a statement of common ground;
- Consistent with national policy it enables the delivery of sustainable development in accordance with national policies.
- 40. In line with regulatory requirements, the following stages have been undertaken in producing the GNLP:

Stage		Dates		
Call for Sites		May to July 2016		
Regulation 18 Preparation Stage				
Stage A	Growth Options and Site Proposals consultation	January to March 2018		
Stage B	New, Revised and Small Sites consultation	October to December 2018		
Stage C	Draft Plan Consultation	January – March 2020		
Regulation 19 Publication Stage				
Pre-submission Draft Plan for representations on soundness		February – March 2021		
and legal compliance				
Submission and Examination Hearings				
Submission to the Secretary of State		July 2021		
Public Examination Hearings		February 2022 – July 2023		

Examination Hearings

- 41. The hearings were divided into 5 sections:
 - Parts 1 and 2 in February and March 2022 covered the strategy and site allocations.
 - Part 3 in July 2022 was on the East Norwich Strategic Regeneration Area.
 - Part 4 in March 2023 was on Nutrient Neutrality and Housing (specifically the trajectory for the delivery of homes).
 - Part 5 in July 2023 was on Gypsy and Traveller needs and site allocations.

Inspectors' Letter

42. A letter from the inspectors was received on August 9th 2023. It is available on the <u>GNLP website</u>. It showed that the inspectors were generally content with the plan, but that a number of policies, largely relating to site allocations and housing delivery, would require main modifications to the 2021 submitted version of the plan which was the subject of the examination.

Main and Additional Modifications

- 43. Almost all local plans require main modifications to be made to them.
- 44. The main modifications were subject to consultation between October 25th and December 6th 2023. Consultation feedback was received from 67 respondents who made 257 individual representations. Many of the responses did not raise soundness issues and some comments only focussed to a limited extent on the main modifications, instead returning to issues already addressed through the examination, such as objecting to specific site allocations or requesting the inclusion of sites not allocated in the plan.
- 45. The Inspectors took note of the partnership's view on the consultation comments, along with the other comments made, in concluding on the modifications that are

needed to make the plan sound. In this light, the Inspectors have made some amendments to the detailed wording of the main modifications and added consequential modifications where these are necessary for consistency or clarity. Where the Inspectors' feel it is appropriate, their report references their response to specific soundness issues raised.

- 46. Additional modifications, mainly to supporting text rather than policies, have also been made. These are largely updates and clarifications and do not relate to the soundness of the plan. They do not form part of the inspectors' examination of the plan and were available for reference rather than being part of the main modifications consultation. They include:
 - Factual updates to supporting text, especially in the spatial profile e.g. new census data.
 - References to changes in national policy e.g. the Levelling Up and Regeneration Act (LURA) and nutrient neutrality requirements.
 - · Progress on infrastructure schemes.
 - National targets for reduction in greenhouse gas emissions.
 - Removal of footnotes and replacement with references in text where required.
- 47. Further factual updates have been made to the additional modifications to reflect the final outcome of the plan's examination, the passage of time and to ensure consistency within the plan. The consistency changes were made subsequent to the publication of the Cabinet reports and will be discussed at its meeting on 6 March 2024.
- 48. Taking account of the examination hearings and the consultation feedback, the modifications to the plan which they have concluded are necessary to make the GNLP sound have been included in the inspectors' report.

The Inspectors' Report

- 49. The inspectors' report concludes that with the specific main modifications, the plan satisfies legal requirements and meets the criteria for soundness in the NPPF. However, the councils can only adopt the plan if they incorporate the modifications that the inspectors view as necessary to make the plan sound. Consequently, the councils must now consider whether or not to adopt the plan in the light of the inspectors' report and recommendations.
- 50. The inspectors' report in <u>annex 1</u> begins with a Non-Technical Summary, an Introduction and a section providing the context for the plan. The Non-Technical summary of the main modifications requires:

- Amending Policies 2 and 3 for clarity, consistency with national planning policy, to reflect updated evidence, and in light of Natural England advice on nutrient neutrality mitigation;
- Amending Policy 7.5 so that it relates solely to self/custom build housing;
- Deleting Policy 7.6 for new settlements, with text in the plan pointing to a review of the Local Plan assessing options for longer term growth which may include the potential for a sustainable new settlement or settlements;
- Deleting the Costessey Contingency Site allocation;
- Deleting those site allocations which are not justified;
- Amending site allocation policies to remove ambiguity and clarify development requirements;
- Allocating sites for Gypsy and Traveller needs;
- Updating the housing supply figures and housing trajectory to reflect the
 evidence. The conclusion to the inspectors' report confirms that a five-year
 housing land supply for the Plan area has been demonstrated and this supply
 will not need to be updated annually;
- Replacing the monitoring framework;
- A number of other modifications to ensure that the Plan is positively prepared, justified, effective and consistent with national policy.
- 51. The report then addresses legal compliance concluding that the plan meets all legal requirements. Specifically, the report states that:
 - The Inspectors have had due regard to the Equalities Act through the examination, including their consideration of the allocation of Gypsy and Traveller sites to meet identified need, and policies relating to accessible and adaptable housing.
 - The Partnership has engaged constructively, actively and on an on-going basis in the preparation of the Plan and that the duty to co-operate has therefore been met.
 - The Sustainability Appraisal has adequately considered reasonable alternatives and is suitably comprehensive and legally compliant.
 - The legal requirement to undertake an appropriate assessment in accordance
 with the Habitats Regulations has been met. This work focuses on the
 impacts of the plan on internationally protected habitats. Policy requirements
 to protect those habitats in relation to visitor pressure and nutrient neutrality
 are included in policy 3 of the plan.
 - Public consultation requirements for the plan were addressed in line with our Statements of Community Involvement and Local Development Schemes and meet the requirements of the national Regulations.

• The plan meets legal requirements in respect of preparing policies to address climate change.

Soundness

- 52. The Inspectors identified nine main "soundness" issues which were investigated through the examination and conclude that if the modifications they recommend are made:
 - The Plan's overall spatial strategy is based on robust evidence and is justified and effective. They consider that the spatial distribution across the Plan area is logical, it has been selected following consideration of reasonable alternatives and is an appropriate strategy as required by the NPPF.
 - The housing requirement of 40,541 homes for the Plan period, based on the standard methodology using 2014 based projections, is justified and consistent with national policy. Also, the Plan's jobs target of 33,000 jobs, and the allocation of around 360 hectares of employment land, are sound.
 - The strategy for the economy and areas of growth is justified, effective and consistent with the evidence. This includes the approach taken on village clusters and a modified approach to small-scale windfall housing in policy 7.5 to place its focus on self and custom build housing. The Inspectors also conclude that a review of the Local Plan will need to assess options for longer term growth which may include the potential for a sustainable new settlement or settlements.
 - The Plan policies relating to Sustainable Communities (policy 2 covering various aspects of design, including accessibility, density, designing out crime, water efficiency, and energy consumption) and Environment Protection and Enhancement (policy 3 covering the built, historic and natural environment, and modified to cover nutrient neutrality) are justified, effective and consistent with national policy.
 - With a modification to clarify that strategic infrastructure schemes in policy 4
 being progressed by other bodies including Norfolk County Council and
 National Highways, such as the Norwich Western Link, are not required to
 deliver any allocation, the Plan accords with the evidence and is justified and
 effective.
 - The Plan's approach to the provision of affordable housing, Gypsy, Traveller and Travelling Showpeople accommodation, self and custom build housing, and the housing needs of other groups, is justified, effective and consistent with national policy.

- The Partnership's approach to site assessment and selection for both general housing and Gypsy and Traveller accommodation is appropriate and is justified. Thus, the vast majority of the proposed site allocations in the submitted plan are retained. Paragraphs 53 to 55 below identify the limited number of submitted sites which are not included in the plan for adoption and those sites for which site capacity and delivery assumptions have been changed. The housing trajectory, now in Appendix 4 of the GNLP, has been amended to reflect these changes.
- The plan provides a 5-year supply of 12,632 homes for the Greater Norwich area, which is a supply of 5.77 years. It also demonstrates a 5-year supply of Gypsy and Traveller pitches.
- The revised Monitoring Framework, which now includes targets, triggers, and actions and is in a separate third document of the plan, provides a sound and effective basis for monitoring the Plan.
- 53. The following sites have been removed from the plan as the result of the examination:
 - i. South of Le Neve Road, Marsham GNLP2143 for 35 homes due to impacts on the neighbouring church.
 - ii. Mill Road Reedham GNLP3003 for 30 homes due to poor access.
 - iii. The contingency site at Costessey.
 - iv. Other housing sites removed by landowners:
 - Ber Street (CC2), Norwich for 20 homes.
 - Lower Clarence Road (CC13), Norwich for 45 homes
 - Ipswich Road Community Hub (R2), Norwich for 15 homes
 - Land north of Springfield Way and west of Dereham Road, Hingham for 20 homes.
- 54. With regard to the larger sites with planning permission, and those allocated in Area Action Plans, the Inspectors have made some alterations to the supply and delivery assumptions. There has been a loss of 250 dwellings at the Norwich RFU site as there was no evidence to support relocation plans during plan period, along with a loss of 180 dwellings at North Rackheath as some of the homes in the AAP are no longer considered likely to be delivered by 2038.
- 55. In addition, site capacity and delivery assumptions have been changed from the submitted plan on some sites. This includes East Norwich (3,000 homes are now assumed to be delivered in the plan period) and White House Farm, Sprowston, where there has been a loss of 660 dwellings from the delivery trajectory to 2038.

56. The Inspectors overall conclusion is that with inclusion of their recommended main modifications the plan is sound and "the LPAs will be able to confirm that a five-year housing land supply for the Plan area has been demonstrated in a recently adopted plan". This is an excellent outcome as due to recent changes to the NPPF, this 5-year supply will be fixed for 5 years on adoption of the plan.

Securing Plan Adoption

- 57. The publication of the inspector's report enables the councils to proceed to adoption of the GNLP. It requires the main modifications to be included in the adopted plan to make it sound. As stated above, these changes are binding a plan can only be adopted with their inclusion.
- 58. The decision to adopt the plan must be made by each of the three councils. Full Council meetings are scheduled in each authority in March 2024. Adoption of the GNLP involves the publication of an adoption statement shortly after each authority adopts the plan. This is accompanied by the GNLP as amended by the inspectors' modifications, the inspectors' report, the sustainability appraisal, and the habitats regulation assessment. These are available from here. An Environmental adoption statement will also be available.
- 59. Legal challenges can be made within 6 weeks of the adoption of a local plan. An application to the High Court can be made either on the grounds that the document is not within the appropriate power of the LPA, or that a procedural requirement has not been complied with.
- 60. Once the risk of legal challenge has passed, the production of the final online and hard copy documents to publication standard can be undertaken.

Conclusions

- 61. Overall, the inspectors' report is very positive, and the successful development of an updated joint strategy is a considerable success.
- 62. Adoption of the GNLP will allow us to implement evidence-based policies for our area through a plan which the partnership has invested considerable time and money in. While it has been a long process to get the GNLP to adoption, national data shows that the seven years taken is the average under the current local plans system.
- 63. The GNLP builds on our extensive experience of joint working to identify where growth and new infrastructure is needed from 2018 to 2038. Plan adoption will keep us at the forefront of joint planning nationally which will help us to attract investment into the area, including Government funding, especially for infrastructure and regeneration programmes. Only one other partnership, Central Lincolnshire, has adopted a review of a joint plan.

- 64. The plan will deliver high-quality homes, along with a broad range of new jobs and supporting infrastructure, including green infrastructure, roads, schools, health care facilities and broadband connectivity. The plan includes a range of policies which will ensure that the development is in the best locations to support our existing communities and to create thriving new communities, as well as making sure that development is well-designed, and is sustainable.
- 65. The councils' strategy for the distribution of the majority of growth in the strategic growth area focussed on the Norwich Urban Area and the Cambridge Norwich Tech Corridor, with some growth also focussed at other levels of the hierarchy to support thriving communities and the retention of services, has been fully endorsed. This further develops the long-term strategic approach set through the JCS. It also allows for a future focussing of growth on new settlements if this is the path which the authorities choose to take in their next plan or plans.
- 66. Adoption of this coherent strategic plan will mean that Greater Norwich will have an up-to-date local plan with a clear and sustainable policies and site allocations that will promote environmental protection, investment in our economy and the provision of the homes, jobs and infrastructure we need, including through the continued use of pooled CIL monies.
- 67. Importantly, recent revisions to the NPPF mean that for 5 years after adoption of the plan, there will be no need to annually demonstrate a five-year land supply for Greater Norwich. This will significantly reduce the pressure to grant permissions for non-allocated housing sites that currently exists as there is not, at this point, a 5-year land supply. This further increases the benefits of having an adopted plan.
- 68. There could potentially be some very serious negative impacts associated with not adopting the plan. Firstly, the uncertainty created by not having an adopted strategy and not having a 5-year land supply would increase the prospect of speculative or inappropriate proposals being submitted, resulting in "planning by appeal". Secondly, there is a very real threat of Government intervention for those LPAs which are not making sufficient progress on their plans to have an adopted plan in place by December 2026. Ten local planning authorities had the Secretary of State intervene in their local plan process in the last three months of 2023. Seven were required to update their Local Development Schemes to make clear when their plans are to be adopted, whilst three (Spelthorne BC, Erewash BC and West Berkshire Council) were instructed not to withdraw their draft plans from examination. It seems highly likely that there would be Government intervention if one or more of the Greater Norwich authorities were not to adopt the GNLP. Thirdly, given the amount of consultation the plan has gone through and the successful outcome of its examination, it is also possible that there could be a legal challenge to and significant resulting costs from non-adoption of the GNLP.

69. Having received a highly positive inspectors' report endorsing the strategy and site allocations set out in our plan, and taking account of the significant benefits of adoption and the major difficulties that would be created through not following that path, the case for adoption is overwhelming.

Consultation

70. As set out in paragraph 39 above and in detail in the GNLP's Statement of Consultation (available from section A8 of the GNLP core submission documents here), there has been extensive consultation on this plan.

Implications

Financial and resources

- 71. Any decision to reduce or increase resources or alternatively increase income must be made within the context of the council's stated priorities, as set out in its Corporate Plan 2022-26 and budget. The costs of adopting and publishing the GNLP are covered within existing budgets.
- 72. Progressing the GNLP through its examination has been met within the existing resources of the GNLP team and the annual budget committed to it by each of the partner authorities. Should the GNLP not be able to progress to adoption then it is likely that significant costs would be borne by the Council.

Legal

73. The preparation and content of a local plan needs to accord with a range of legal and regulatory provisions. Project assurance, including taking relevant legal advice, has been undertaken as part of the plan-making and examination process.

Statutory considerations

Consideration	Details of any implications and proposed measures to address:
Equality and diversity	The plan encourages growth of vibrant and healthy communities with good access to jobs, services and facilities, helping to reduce disparities between the life chances of disadvantaged and other communities. New communities will be well-integrated with existing communities and will be safe and attractive places to live. An Equality Impact Assessment has assessed the impact of the local plan on the community and its potential to address socioeconomic inequality.

Consideration	Details of any implications and proposed measures to address:
Health, social and economic impact	Adoption of the GNLP will assist in addressing health, social and economic considerations as it supports sustainable housing and jobs growth and will support the delivery of infrastructure, including health care facilities.
Crime and disorder	This report has implications for the council's crime and disorder considerations in that new development is required to reflect best practice to deter crime through its design and layout. In addition, the supporting text in the plan advises planning applicants to contact Norfolk Constabulary for guidance on crime and safety issues.
Children and adults safeguarding	This report does not have any direct implications for the council's Safeguarding Policy statement.
Environmental impact	A Sustainability Appraisal (SA), incorporating Strategic Environmental Assessment (SEA), and a Habitat Regulations Assessment support the GNLP. The SA has explicitly considered the policies and sites allocated through the plan. The HRA has focused on nutrient neutrality and visitor pressure on internationally protected habitats.
	The GNLP's Climate Change statement sets out how the plan seizes the opportunities available locally to promote low carbon development and address climate change. This includes the location of development and its design, with policies reducing the need to travel, promoting water efficiency, sustainable energy provision and recycling, and requiring development to be adapted to the address the impacts of climate change, including flood risk. The plan has a particular focus on ensuring that new development provides biodiversity net gain and new green infrastructure (GI) as part of a wider GI network.

Risk management

Risk	Consequence	Controls required
Since the plan has successfully been through examination and has been found to be sound subject to including the Inspectors' main modifications, risks relate to non-adoption of the plan	Non-adoption of the plan would lead to more speculative development in unplanned locations, potential government intervention in planmaking and would be likely to reduce both government and private investment in the area.	Such risks will be addressed by adoption of the plan.

Other options considered

74. All local planning authorities are required to produce a Local Plan. As there are clear benefits to working together with our neighbours in Broadland and South Norfolk to produce a joint plan, and the case for adoption is concluded in this report to be overwhelming, there are no realistic options to adoption of the GNLP.

Reasons for the decision/recommendation

75. The benefits of adopting the plan are set out in the conclusions section of the report above. Adoption of this coherent strategic plan will mean that Norwich and Greater Norwich will have an up-to-date local plan with a clear and sustainable policies and site allocations that will promote environmental protection, investment in our economy and the provision of the homes, jobs and infrastructure we need, including through the continued use of pooled CIL monies.

Background papers: None

Appendices

Annex 1: Inspectors' Report

Annex 2 Site Allocations in Norwich

Contact officers:

Name: Graham Nelson, Executive director of development and city services

Telephone number: 01603 212530

Email address: grahamnelson@norwich.gov.uk

Name: Mike Burrell, Greater Norwich Planning policy manager

Telephone number: 01603 222761

Email address: mike.burrell@norfolk.gov.uk

Name: Judith Davison, Planning policy team leader

Telephone number: 01603 989314

Email address: <u>judithdavison@norwich.gov.uk</u>



If you would like this agenda in an alternative format, such as a larger or smaller font, audio or Braille, or in a different language, please contact the committee officer above.

Report to Broadland District Council, Norwich City Council and South Norfolk Council

by Mike Worden BA (Hons) Dip TP MRTPI and Thomas Hatfield BA (Hons) MA MRTPI

Inspectors appointed by the Secretary of State

Date: 19 February 2024

Report on the Examination of the Greater Norwich Local Plan

The Plan was submitted for examination on 30 July 2021

The examination hearings were held:

1-10 February 2022, 1-10 March 2022, 6 July 2022, 22-23 March 2023, 25 July 2023.

File Ref: PINS/G2625/429/9

Contents

Abbreviations used in this report	3
Non-Technical Summary	4
Introduction	5
Context of the Plan	6
Public Sector Equality Duty	7
Assessment of Duty to Co-operate	7
Assessment of Other Aspects of Legal Compliance	8
Assessment of Soundness	12
Issue 1 – Spatial Strategy and Strategic Policies	13
Issue 2 – Housing and Employment Requirements	15
Issue 3 – Strategy for the Economy and Areas of Growth	17
Issue 4 – Sustainable Communities and Environmental Protection Policies	21
Issue 5 – Strategic Infrastructure	23
Issue 6 – Specific Housing Needs	25
Issue 7 – Housing, Mixed Use, Employment, Gypsy and Traveller Allocations.	30
Issue 8 – Housing Land Supply	76
Issue 9 – Monitoring and Implementation	81
Overall Conclusion and Recommendation	81
Schedules of Main ModificationsAppe	endices

Abbreviations used in this report

dpa Dwellings per annum dph Dwellings per hectare

ENSRA East Norwich Strategic Regeneration Area

Framework National Planning Policy Framework

GIRAMS Green Infrastructure and Recreational Impact Avoidance

Mitigation Strategy

GTAA Gypsy and Traveller Accommodation Assessment

GTAAP Growth Triangle Area Action Plan

Ha Hectares

HELAA Housing and Economic Land Availability Assessment

HRA Habitats Regulations Assessment

IDP Infrastructure Delivery Plan

JCS Joint Core Strategy MM Main modification

NSPF Norfolk Strategic Planning Framework
Partnership Greater Norwich Development Partnership

PPG Planning Policy Guidance

PPTS Planning Policy for Traveller Sites

SNVCHAP South Norfolk Village Clusters Housing Allocations Plan

SA Sustainability appraisal

SoCG Statement of common ground UEA University of East Anglia

Non-Technical Summary

This report concludes that the Greater Norwich Local Plan ('the Plan') provides an appropriate basis for the planning of the 3 Council areas, provided that a number of main modifications [MMs] are made to it. Broadland District Council, Norwich City Council and South Norfolk Council working together as the Greater Norwich Development Partnership, have specifically requested that we recommend any MMs necessary to enable the Plan to be adopted.

Following the hearings, the Council prepared schedules of the proposed modifications and, where necessary, carried out sustainability appraisal and habitats regulations assessment of them. The MMs were subject to public consultation over a six-week period. In some cases, we have amended their detailed wording and/or added consequential modifications where necessary. We have recommended their inclusion in the Plan after considering the Sustainability Appraisal and Habitats Regulations Assessment and all the representations made in response to consultation on them.

The main modifications can be summarised as follows:

- Amending Policies 2 and 3 for clarity, consistency with national planning policy, to reflect updated evidence, and in light of Natural England advice on nutrient neutrality mitigation;
- Amending Policy 7.5 so that it relates solely to self/custom build housing;
- Deleting Policy 7.6 for new settlements;
- Deleting the Costessey Contingency Site Allocation;
- · Deleting those site allocations which are not justified;
- Amending site allocation policies to remove ambiguity and clarify development requirements;
- Allocating sites for Gypsy and Traveller needs;
- Updating the housing supply figures and housing trajectory to reflect the evidence;
- Replacing the monitoring framework;
- A number of other modifications to ensure that the Plan is positively prepared, justified, effective and consistent with national policy.

Introduction

- 1. This report contains our assessment of the Greater Norwich Local Plan in terms of Section 20(5) of the Planning and Compulsory Purchase Act 2004 (as amended). It considers first whether the Plan's preparation has complied with the duty to co-operate. It then considers whether the Plan is compliant with the legal requirements and whether it is sound. The National Planning Policy Framework 2023 (paragraph 35) (the Framework) makes it clear that in order to be sound, a Local Plan should be positively prepared, justified, effective and consistent with national policy.
- 2. The starting point for the examination is the assumption that the local planning authority has submitted what it considers to be a sound plan. The Greater Norwich Local Plan, submitted in July 2021 is the basis for our examination. It is the same document as was published for consultation in February 2021.
- 3. A revised Framework was published on 19 December 2023. It makes it clear that, under transitional arrangements, plans reaching Regulation 19 stage before March 2024 should be examined under the previous version of the Framework (dated September 2023). The examination of this Plan has therefore taken place under that version. References to the Framework in this report are to the previous September 2023 version, unless otherwise stated.

Main Modifications

- 4. In accordance with section 20(7C) of the 2004 Act the Councils requested that we should recommend any main modifications [MMs] necessary to rectify matters that make the Plan unsound and thus incapable of being adopted. Our report explains why the recommended MMs are necessary. The MMs are referenced in bold in the report in the form MM1, MM2 etc, and are set out in full in the Appendix.
- Following the examination hearings, the Partnership prepared a schedule of proposed MMs and, where necessary, carried out sustainability appraisal and habitats regulations assessment of them. The MM schedule was subject to public consultation for six weeks.
- 6. We have taken account of the consultation responses in coming to our conclusions in this report, and in this light, we have made some amendments to the detailed wording of the main modifications and added consequential modifications where these are necessary for consistency or clarity. None of the amendments significantly alters the content of the modifications as published for consultation or undermines the participatory processes and sustainability appraisal/habitats regulations assessment that has been undertaken. Where necessary we have highlighted these amendments in the report.

Policies Map

- 7. The Councils must maintain an adopted policies map which illustrates geographically the application of the policies in the adopted development plan. When submitting a local plan for examination, it is a requirement to provide a submission policies map showing the changes to the adopted policies map that would result from the proposals in the submitted local plan. In this case, the submission policies map comprises the set of plans identified as Submission Policies Map Broadland, Submission Policies Map Norwich, Submission Policies Map South Norfolk as set out in the Greater Norwich Local Plan Pre-Submission Draft Strategy and Draft Sites Plan.
- 8. The policies map is not defined in statute as a development plan document and so we do not have the power to recommend main modifications to it. However, a number of the published MMs to the Plan's policies require further corresponding changes to be made to the policies map. In addition, there are some instances where the geographic illustration of policies on the submission policies map is not justified and changes to the policies map are needed to ensure that the relevant policies are effective.
- 9. These further changes to the policies map were published for consultation alongside the MMs on the Greater Norwich Local Plan in October 2023.
- 10. When the Plan is adopted, in order to comply with the legislation and give effect to the Plan's policies, the Partnership will need to update the adopted policies map to include all the changes proposed in the Plan and the further changes published alongside the MMs.

Context of the Plan

- 11. The Plan has been produced jointly by Broadland District Council, Norwich City Council and South Norfolk Council working together as the Greater Norwich Development Partnership. This is a formal partnership arrangement overseen by a Board comprised of representatives from the three Councils plus Norfolk County Council and the Broads Authority.
- 12. The Plan will replace the Joint Core Strategy for Broadland, Norwich and South Norfolk ('JCS') and the Site Allocations Plans/DPDs for each of the three districts. Allocations in the smaller villages in South Norfolk which will be covered by the South Norfolk Village Clusters Housing Allocations Plan ('SNVCHAP') when it is adopted. It is expected to be submitted for examination in 2024. The now made Diss, Scole and Burston Neighbourhood Plan also allocates sites for development.

- 13. The following plans are to be carried forward and used in conjunction with the Greater Norwich Local Plan; the Old Catton, Sprowston, Rackheath and Thorpe St Andrew Growth Triangle Area Action Plan (2016); the Long Stratton Area Action Plan (2016); the Wymondham Area Action Plan (2015); the Broadland Development Management Policies Document (2015); the Norwich Development Management Policies Document (2014); and the South Norfolk Development Management Policies Document (2015).
- 14. The Plan area has a population of around 409,000 just over half of whom live in the Norwich urban area. Norwich is the regional capital, an economic hub and an historic city. The Plan area extends to cover the many market towns, villages and hamlets in this part of the County along with many rich natural and historic assets. The Broads National Park lies immediately to the east of the Plan area.

Public Sector Equality Duty

15. We have had due regard to the aims expressed in S149(1) of the Equality Act 2010. This has included our consideration of several matters during the examination such as the allocation of Gypsy and Traveller sites to meet identified need, and policies relating to accessible and adaptable housing.

Assessment of Duty to Co-operate

- 16. Section 20(5)(c) of the 2004 Act requires that we consider whether the Councils have complied with any duty imposed on it by section 33A in respect of the Plan's preparation.
- 17. The Plan has been prepared by the three authorities working together as part of the Greater Norwich Development Partnership within the provisions set out in the Norfolk Strategic Planning Framework ('NSPF'). Evidence has been produced jointly across the three districts and wider areas, building on previous joint working as part of preparing the JCS. As a joint plan there has clearly been effective joint working between the three local planning authorities together with the other GNLP Board member authorities of Norfolk County Council and the Broads Authority.
- 18. The Partnership has submitted evidence, including numerous statements of common ground with prescribed authorities. Strategic matters have been identified and the Duty to Co-operate Statement of Compliance sets out how these have been consulted on and worked on together with prescribed bodies and other authorities, agencies and organisations across Norfolk and Suffolk. These relate to housing, economy, infrastructure (education, transport, and utilities) health, natural environment, historic environment, and climate change/energy efficiency.

19. We are satisfied that where necessary the Partnership has engaged constructively, actively and on an on-going basis in the preparation of the Plan and that the duty to co-operate has therefore been met.

Assessment of Other Aspects of Legal Compliance

Sustainability Appraisal

- 20. A Sustainability Appraisal ('SA') report of the Regulation 19 version of the Plan was published in January 2021, and was the culmination of work undertaken since 2017. Three further SA Addendum reports were published in September 2021, December 2021 and June 2022. The first of these was published in response to a representation made at Regulation 19 stage and re-assessed the original seven spatial options in light of the increased housing requirement. The second addendum was undertaken at our request and modelled both smaller and minimal housing supply buffers as 'reasonable alternatives'. The third SA addendum updated some factual information and also addressed omissions that had been identified. The SA was also updated to assess the MMs. This final iteration of the SA identifies that the MMs to Policy 2 and Policy 7.5 would lead to minor negative effects for SA objectives compared to the submission version of the Plan. Regarding Policy 2 this relates to the deletion of wording we considered to be ineffective, which has led to a minor change to 1 SA objective. In terms of Policy 7.5 it relates to an assumption that the modifications to this policy will lead to a greater loss of greenfield land than the submission version of the policy. However, we consider that to be unlikely given that the policy now relates solely to self and custom build housing. The assumed supply contribution from this policy also remains unaltered at 800 dwellings over the Plan period. Moreover, the SA does not consider these potential adverse effects to be significant. Other strategy policies either score the same or slightly better against the SA objectives than in the submission version of the Plan.
- 21. Throughout the production of these documents a consistent framework has been used to assess the emerging plan. This framework was developed following a scoping and consultation exercise and is relevant and appropriate to the scope of the plan, local context and national policy. Assessment of the Plan against this framework was undertaken, and we are satisfied that the overall approach is acceptable.
- 22. The SA has assessed a range of housing and growth options. Six options for distributing growth were assessed in the SA at Regulation 18a stage, and a preferred option incorporating elements of each of these was devised at Regulation 18c stage. The total quantum of development envisaged when the six original options were assessed was very similar to at Regulation 19 stage, with a total housing provision of 48,465 dwellings. Whilst the net growth envisaged was lower (7,200 dwellings compared to 10,704 at Regulation 19 stage), and the Plan period was slightly different (2015-2036 compared to 2018-

- 36), those differences do not invalidate the original assessment in our view. In this regard, the SA is a high level document that seeks to assess the broad implications of different spatial distributions of development. In any case, the addendum published in September 2021 provided a summary of the performance of each of the original 6 options, as well as the preferred option, which illustrates how these options perform. It was unnecessary for this work to identify potential alternative sites given the high level nature of the SA.
- 23. It is argued that other spatial options scored better, or should have scored better, than the preferred option selected by the Partnership. However, the purpose of the SA is to inform the preparation of the Plan, and each SA objective could be given different weight in different circumstances. Whilst the scoring assigned to some of the options has been questioned, the judgements that have been made are within the bounds of reasonableness in our view.
- 24. A second SA addendum was undertaken at our request and modelled both 10% and 1% buffers to the Local Plan housing supply. The purpose of this exercise was to inform both the discussions at the hearings, and our deliberations in relation to the strategy. Following the hearings and the publication of our initial findings, this buffer has reduced to 11%, and the SA addendum has assisted in assessing the implications of this. Once again, given the high level nature of the SA, it was unnecessary for the addendum to have identified which sites would be removed from the Plan were a lower buffer to have been adopted at Regulation 19 stage.
- 25. It is also asserted that the site assessment process underpinning the Regulation 18c version of the Plan did not take the findings of the 2020 SA into account. However, even if that were the case, this was an early version of the Plan that preceded the submitted Regulation 19 version. Final decisions about the composition of the Plan had not been made at that stage, and the Regulation 18c plan is not the version which is the subject of this examination. In this regard, the Regulation 19 version of the Plan was clearly informed by the 2021 SA. Whilst many of the "preferred sites" identified in the Regulation 18c version were subsequently carried forward into the Regulation 19 Plan, that is unsurprising given that they are amongst the most sustainable alternatives, as has been confirmed in various iterations of the SA and in other work. Moreover, the SA is not intended to be the sole mechanism by which proposed allocations are selected, and the Partnership were entitled to use the approach set out in the site assessment booklets for that purpose.
- 26. The assessment of potential housing sites with regard to climate change impacts assumed that increases in emissions would be directly linked to the new population arising from the development. In this regard, a development leading to an increase in carbon emissions across the Plan area of between 0.1% and 1% was assumed to have a negative effect, whereas more than a 1% increase was assumed to have a major negative effect. Whilst this approach

was criticised in some representations, it reflects that larger developments will generally be associated with higher emissions. The locational accessibility of individual sites, which has implications for emissions arising from private cars, is also assessed under SA Objective 12 – Transport and Access to Services.

- 27. It is argued that the SA should have benchmarked reasonable alternatives against the national target of achieving net zero carbon emissions by 2050. However, that is not a requirement of the Framework or the Planning and Compulsory Purchase Act 2004 and achieving this target will depend on a range of factors, most of which are beyond the scope of the planning system. The testing of climate change impacts within the SA has been undertaken on a consistent and reasonable basis and is adequate in our view.
- 28. The assessments of potential site allocations within the SA were largely based on secondary data sources, and each site was assessed using a consistent methodology. Technical reports and other evidence submitted by representors were not taken into account in the SA, as these were not available for every site, and so would have led to inconsistencies had they been considered. This approach is appropriate in our view. Whilst the site assessment booklets took a different approach to the assessment of certain matters (such as landscape) that is unsurprising given the high level, desktop nature of the SA assessment. In this regard, the site assessment booklets also considered other sources of information, including Officer assessments based on site visits. There was no legal failure in utilising this approach.
- 29. Appendix E of the January 2021 SA sets out a 'post-mitigation assessment' which considers how mitigating factors could help to avoid or reduce any site impacts identified at the pre-mitigation stage. This assessment incorporates the impact of Plan policies, including the site-specific policies which are set out for allocations in part 2 of the Plan. Whilst it is argued that this approach is inconsistent, as it affords the benefit of the site-specific policies to proposed allocations, that is in the context of the need to assess the Plan that has been submitted. There is no legal flaw in this regard.
- 30. Overall, we consider that the SA has adequately considered reasonable alternatives and is suitably comprehensive and legally compliant.

Habitats Regulations Assessment

31. A Habitats Regulations Assessment ('HRA') of the Regulation 19 version of the Plan was published in July 2021, and followed HRAs of earlier versions of the Plan. Having undertaken an appropriate assessment, it concluded that subject to the adoption of the Green Infrastructure and Recreational Impact Avoidance Mitigation Strategy ('GIRAMS'), and the monitoring of progress towards water recycling improvements, there would be no adverse effects to the integrity of

- any European site. The GIRAMS strategy has subsequently been implemented by Local Planning Authorities throughout Norfolk, including the Partner Authorities, and is supported by Natural England. The Greater Norwich Water Cycle Study was also subsequently finalised in March 2021.
- 32. An updated HRA was published in March 2023, which assessed a proposed modification to Policy 2 regarding Nutrient Neutrality. This found that subject to the adoption of this modification, there would be no adverse affect upon the integrity of any European site. A HRA addendum was also published in May 2023, which assessed the proposed Gypsy and Traveller allocations. A further HRA addendum was undertaken in relation to the MMs, which also found that there would be no adverse affect upon the integrity of any European site.
- 33. Focussing on the legal requirement at this stage, the HRA reports conclude, overall, that the Plan provides a sufficient policy framework to ensure that there will be no adverse effects on the integrity of European protected sites, either alone or in-combination with other plans or projects. We are therefore satisfied that the legal requirement to undertake an appropriate assessment in accordance with the Habitats Regulations has been met.

Other

- 34. The Plan has been prepared in accordance with the Local Development Scheme ('LDS') for Norwich City [A17], South Norfolk [A16] and Broadland [A15]. Each LDS was updated in January 2023 to reflect the most recent timetable for the examination and adoption of the Plan.
- 35. The Partnership has confirmed that the Plan will supersede the policies in four existing development plan documents. In accordance with Regulation 8(5) of the Town and Country Planning (Local Planning) (England) Regulations 2012 these are set out in Appendix 3 of the Plan, along with a list of development plan documents which will remain, and which will be used alongside the Plan for decision making purposes.
- 36. Consultation on the Plan and the MMs was carried out in compliance with the respective Statements of Community Involvement [A18.1 A18.2, A19, A20.1 and A20.2]. These included temporary arrangements in response to Covid 19 guidance. The preparation of the Plan also met the minimum consultation requirements set out in the Town and Country Planning (Local Planning) (England) Regulations 2012.
- 37. A number of site allocations were either introduced or significantly expanded (in terms of site area / capacity) between Regulation 18c stage and the submitted version of the Plan. However, there was an opportunity to comment on these at Regulation 19 stage. In this regard, it is not uncommon for sites to be added,

- removed, or adjusted between Regulation 18 and Regulation 19 versions of a local plan. This approach does not raise any legal or soundness concerns.
- 38. The Development Plan, taken as a whole, includes policies to address the strategic priorities for the development and use of land in the local planning authority's area.
- 39. Several Plan policies will help to ensure that the development and use of land contribute to the mitigation of, and adaption to, climate change. In addition, the spatial focus of the Plan on developing sites within the Norwich urban area and in the main towns and centres, is intended to reduce the need to travel. In particular the allocation of the large site at East Norwich provides an opportunity for a major new housing and business quarter for the city well linked to public transport and the city centre. The Plan includes a specific statement on Climate Change setting out how the Plan relates to measures identified in Royal Town Planning Institute and Town and Country Planning Association practice guidance. Whilst this is not statutory, it does help to show how addressing climate change runs through key elements of the Plan.
- 40. The Plan does not address wider climate change issues that are outside the scope of the planning system. Representations made at the examination argue that the Plan does not go far enough in terms of dealing with issues such as carbon emissions and developing a net zero strategy approach. However, we consider that the Development Plan, taken as a whole, accords with the statutory objective set out in Section 19 (1A) of the Planning and Compulsory Purchase Act 2004 and with the provisions of the Framework in respect of preparing policies to address climate change.
- 41. The Plan complies with all other relevant legal requirements, including in the 2004 Act (as amended) and the 2012 Regulations.

Assessment of Soundness

Main Issues

42. Taking account of all the representations, the written evidence and the discussions that took place at the examination hearings, we have identified nine main issues upon which the soundness of this Plan depends. This report deals with these main issues. It does not respond to every point or issue raised by representors. Nor does it refer to every policy, policy criterion, or allocation in the Plan.

Issue 1 – Is the Plan's overall spatial strategy based on robust evidence and is it justified and effective?

The Plan Period

43. The Plan covers the period 2018 to 2038. It was submitted for examination in July 2021. It is likely that adoption will take place in March 2024. This delay was largely due to the extension of the examination period as a result of further work and consultation undertaken by the Partnership on potential Gypsy and Traveller site allocations. Therefore, on adoption, the Plan period will be marginally less than the minimum 15 years which the Framework expects strategic policies to cover. However, extending the Plan for an additional year would involve a re-assessment of the housing requirement and site delivery evidence which would prolong adoption even further. In the circumstances and recognising that the Plan will need to be reviewed within 5 years, and that the provisions in the Framework are non-statutory, we consider that the Plan period to 2038 is sound and no modification is therefore necessary.

The Vision for Greater Norwich 2038

- 44. The plan sets out a Vision for Greater Norwich in 2038. It promotes growth making the best of Greater Norwich's distinct built, natural and historic assets. It sets out the vision in relation to the economy, communities, homes, environment and delivery, and accords with the evidence. It is a soundly based vision and one from which the Plan objectives and policies flow.
- 45. The Plan sets out six objectives which together with the vision provide the context for the policies.

Strategic Policies

46. The Plan is divided into two separate documents relating to the Strategy and the Sites. All of the policies in the Strategy document are strategic. These are necessary to address the strategic priorities of the area and this approach accords with the Framework. There are a number of strategic site allocations in the sites part of the Plan. **MM21** brings these sites together within the Plan so that it is has a logical structure which is effective.

The Growth Strategy

47. The housing requirement of 40,541 for the Plan period has been identified based on the standard method using 2014-based household projections. This figure forms the housing requirement set out in Policy 1. The supporting text to the Plan sets out that this is a housing target. However, to be effective, the

- wording within the supporting text needs to make it clear that this is a requirement. **MM1** and **MM3** address this.
- 48. The Growth Strategy accords with the vision of focusing development within Norwich and the Cambridge-Norwich Tech Corridor. The distribution of growth broadly follows the settlement hierarchy of the Norwich urban area and the fringe, main towns, key service centres and village clusters. It seeks to promote the regional function of the City and to maximise opportunities for brownfield and accessible greenfield development. It follows a logical hierarchy with the City of Norwich at the top, then the main towns of the Plan area, then the key service centres which serve their rural hinterlands and then the village clusters. It accords with the vision in this Plan and builds on strategic approaches already set out and being implemented through the JCS. It has been arrived at through consultation and consideration on six broad spatial options including concentration and dispersal.
- 49. Not all the main towns are proposed to have similar levels of growth, and even within the Cambridge-Norwich Tech Corridor there are variations in approach. Nevertheless, the strategy is based on firm evidence including topic papers and site assessment appraisals for each main town. Some settlements have more constraints than others. In some settlements, there is a significant pool of extant planning permissions which has been a factor in decisions around the need and scope for new allocations. Hence not every town has the same amount of growth to be met through allocations in this Plan.
- 50. We consider that the general approach to the spatial distribution across the Plan area is logical, and supported by the evidence and is justified. It has been selected following consideration of reasonable alternatives. It is an appropriate strategy as required by the Framework.
- 51. In order to meet the need for around 40,541 homes the Plan allocates new sites, re-allocates some sites allocated in existing plans, and relies on delivery from sites with planning permission, windfalls, and smaller sites which may come forward in accordance with policies in this Plan.
- 52. Tables 6 and 7 of Policy 1 need modifying for effectiveness to refer to the Plan requirement and to make consequential changes to a number of figures and descriptions which are to be modified as set out elsewhere in this report. **MM2** and **MM5** address these matters.
- 53. The Housing Growth Locations map sets out the main areas of housing growth. This map needs to be updated for effectiveness to reflect the changed numbers for each area as a consequence of other policy changes and delivery assumptions set out in the Plan. **MM6** makes this change.

- 54. We have found that the housing supply is lower than the 49,492 set out in the submitted version of the Plan. This is explained in the appropriate sections of the report, but it is primarily due to revisions to site delivery assumptions. The vast majority of the site allocations in the Plan are sound, but the evidence before us indicates that for many sites a later start date should be assumed, or a lower annual delivery rate, or both.
- 55. We therefore consider that the provision in the Plan would be around 45,041 homes for the period 2018 to 2038. This represents a supply buffer of around 11% above the housing requirement figure. Whilst this is below that set out in the submitted Plan, we consider it to be an appropriate supply buffer for the reasons set out under Issue 8 of this report.
- 56. The modifications necessary to make Policy 1 sound are set out in MM7.

Conclusion

57. Subject to the MMs identified above, the Plan's overall spatial strategy is based on robust evidence and is justified and effective.

Issue 2 – Have the identified housing and employment needs and requirements been positively prepared and are they justified and consistent with national policy?

Housing Need and Requirement

- 58. The Plan identifies a housing need figure of 40,541 based upon the standard methodology using 2014 based projections. This follows the approach set out in the Planning Policy Guidance ('PPG'). Based upon the evidence before us, we do not consider that there are exceptional circumstances to depart from using the standard method for this Plan.
- 59. The standard method is the minimum starting point for assessing local housing need. However, based on the evidence before us and having regard to the factors set out in the PPG, we do not consider that there needs to be an uplift to this figure. We consider that whilst the Partnership has growth ambitions such as set out in the City Deal, these do not justify an uplift. For example, the housing growth element of the City Deal refers to the housing sites within the North East Norwich Growth Triangle, sites which are already committed or set out in this Plan or other adopted Area Action Plans.
- 60. The Plan identifies a significant supply buffer over and above the housing requirement. It states that this higher supply is to assist with the growth ambitions of the Norwich area and to recognise higher rates in the 2018 based

- projections. The Partnership has effectively made provision for an oversupply against the requirement given these factors.
- 61. For these reasons we consider that the housing requirement of 40,541 homes for the Plan period is justified and consistent with national policy.

Employment Need and Requirement

- 62. The Plan proposes to allocate around 360 hectares of employment land to aid the delivery of 33,000 additional jobs and to support key economic sectors over the Plan period. The figure of 33,000 jobs was originally based on the 2017 Greater Norwich: Employment Land Assessment, which used figures derived from the East of England Forecasting Model. Subsequent modelling undertaken in the Employment Land Assessment Addendum (2020) largely supports this figure, including when factoring in an uplift for higher growth in certain sectors. Whilst this uplift was relatively modest (at around 500 jobs) it uses an approach that we consider to be robust.
- 63. Reference is also made in the representations to an East of England Forecasting Model run that was published in August 2020, which projected a broadly similar level of jobs growth (around 29,700 jobs). However, this is based on data from 2018 and 2019 and so did not consider the impact of Covid 19. Whilst there is a different profile of jobs growth between these forecasts, that is to be expected given that they were derived from separate models using data from different years. In this regard, the 2020 East of England Forecasting Model run does not call into question the jobs target in the Plan in our view.
- 64. Our attention has been drawn to the fact that the local economy has grown significantly since 2011, adding around 29,000 jobs since then. However, that reflects in part a bounce back from the 2007-2008 financial crisis and subsequent recession. In this regard, the Partnership stated in the hearings that a return to the 2006 jobs level was only achieved between 2016-18 in the Plan area. Moreover, whilst jobs growth between 2015 and 2018 was higher at around 5,000 per annum, that represents a relatively brief snapshot that is not comparable to the longer-term analysis that has informed the jobs requirement.
- 65. The proposed 360 hectares of employment land represents a significant overallocation of land to meet the requirement for 33,000 jobs. However, this headline figure includes a number of sites which are already partially built out. Moreover, this amount of land is justified in our view to provide choice, allow for churn and windfall losses to other uses, and to facilitate the growth of certain sectors. It would also help to support a higher rate of growth should this transpire. Each of the proposed allocations, the majority of which are carried forward from previous plans, have also been assessed for their ongoing suitability for allocation in the 2017 Employment Land Assessment.

- 66. The Plan has identified a significant range of employment sites, of various sizes and locations, to support the Plan's jobs target. Where a specific company's site and locational requirements necessitate the identification of an alternative site, that is a matter for the development management process.
- 67. For the above reasons, we consider the Plan jobs target of 33,000 jobs, and the allocation of around 360 hectares of employment land, to be sound.

Conclusion

68. Subject to the modifications set out above, the Plan identifies housing and employment needs and requirements that are justified, have been positively prepared and accord with national policy.

Issue 3 – Is the strategy for the economy and areas of growth justified, effective and consistent with the evidence?

69. The strategy for the economy and areas of growth flows from the spatial strategy set out in Policy 1 of the Plan. Its detail in relation to specific areas is set out in Policies 7.1-7.4 which then relate to the individual site allocations set out later in the Plan. Policy 6 also deals with the overall approach to the economy and town centres. This general approach is justified and effective.

Policy 6 - The Economy

70. This policy aims to support economic growth in the Plan area and sets out the overall approach to employment development, tourism, leisure and cultural industries, and town centres. Modifications to the policy wording are necessary to provide appropriate support for the development of rural enterprises in line with national planning policy. Modifications to the 'Town Centres' section of the policy are also necessary for consistency with national policy, to control the proliferation of town centre uses in out-of-centre and edge-of-centre locations, and to delete an unjustified requirement that prevented the loss of commercial premises. Finally, changes to the 'Local Retail and Leisure' section of the policy are necessary for clarity and effectiveness. **MM12** makes these changes.

Policy 7.1 - The Norwich Urban Area including the Fringe Parishes

- 71. This policy sets out the spatial framework for the Norwich Urban Area and the fringe parishes. It flows from the settlement hierarchy set out in Policy 1.
- 72. The focus on Norwich and the fringe parishes for jobs, homes and service development accords with the evidence and the spatial strategy. It enhances Norwich's role as the regional centre and aims to promote major regeneration, strategic and smaller scale extensions and neighbourhood renewal. The policy

seeks to focus development in the city centre, at the strategic regeneration site at East Norwich, along with strategic urban extensions. The approach is therefore one of promoting development in the centre of the city but complementing it by the ENSRA and new and rolled forward allocations on the fringes of the urban area, most of which are greenfield. This distribution helps to avoid any over concentration of housing in the city centre and provides choice in the housing market. This approach is justified based on the evidence.

- 73. A number of modifications to the policy are required as a result of changes made elsewhere in the Plan. For example, the numbers referred to in the housing table need to be modified as a result of changes to site allocations, expected capacities, and likely delivery timescales, which are referenced elsewhere in this report. A further modification is needed to the 'Economy' section to clarify where and under what circumstances the loss of existing office floor space will be resisted in Norwich city centre. In this regard, an Article 4 Direction came into effect in February 2023 that withdraws permitted rights from certain office buildings to change use to residential. Listed buildings do not benefit from this permitted right and so are not subject to the Article 4 Direction. Accordingly, the policy wording also seeks to restrict changes of use of listed office buildings that are of importance to the city centre economy.
- 74. Further changes to the 'Retail and Main Town Centre Uses' section of the Policy are necessary to clarify that it applies to the primary and secondary retail areas and large district centres within Norwich city centre, which will be the focus of any additional retail growth. These changes are necessary to accord with the sequential approach set out in the Framework.
- 75. In respect of the 'Leisure, Culture and Entertainment and the Visitor Economy' section of the policy, modifications are necessary to delete the restriction of such uses to the defined City Centre Leisure Area only, as this is inconsistent with the Framework. Further modifications to this section are necessary for reasons of effectiveness and to clarify the circumstances where leisure use proposals will be acceptable.
- 76. A section of the policy is concerned with the ENSRA site, which is subject to a separate site-specific policy in the Plan. Therefore, to be effective, Policy 7.1 needs to be modified such that it relates to key principles only and not to repeat the detail set out in the site-specific policy. Reference to the Costessey Contingency Site also needs to be removed as a consequential change to the separate modification to delete Policy GNLP0581/2043.
- 77. In light of representations to the main modification consultation, a reference to green infrastructure strategy updates within the final sentence of each of the Policies 7.1-7.4 is necessary for effectiveness and to remove any ambiguity.

None of the additional changes suggested in the MM consultation are necessary for soundness.

78. MM13 addresses the above points and is necessary for the reasons set out.

Policy 7.2 - The Main Towns

79. Policy 7.2 sets out the overarching approach to the Main Towns of Aylsham, Diss, Harleston, Long Stratton, and Wymondham. Consequential modifications to the housing table in the policy are necessary as a result of changes to site allocations and expected capacities. In addition, modifications to the policy wording are necessary to clarify that rural exception sites for affordable housing will be permitted on land adjacent or well related to the settlement boundary of the Main Towns (previously this was unclear). **MM14** makes these changes.

Policy 7.3 - The Key Service Centres

80. Policy 7.3 sets out the overarching approach to the Key Service Centres of Acle, Blofield, Brundall, Hethersett, Hingham, Loddon/Chedgrave, Poringland/ Framingham Earl, Reepham and Wroxham. Consequential modifications to the housing table in the policy are necessary as a result of changes to site allocations and expected capacities. In addition, modifications to the policy wording are necessary to clarify that rural exception sites for affordable housing will be permitted on land adjacent or well related to the settlement boundary of the Key Service Centres (previously this was unclear). **MM15** makes these changes.

Policy 7.4 - Village Clusters

81. Policy 7.4 sets out the overall approach to the Village Clusters, which include a significant number of smaller settlements in the Plan area. Consequential modifications to the policy are necessary as a result of changes to site allocations and expected capacities. In addition, modifications to the policy wording are necessary to provide clarity regarding the proposed supply, and to remove the word "infill" which is unnecessary in relation to sites that are within existing settlement boundaries. **MM16** makes these changes.

Policy 7.5 - Small Scale Windfall Housing Development

82. As submitted, Policy 7.5 would allow for small scale residential development adjacent to any development boundary or "within or adjacent to a recognisable group of dwellings". This would apply across the Plan area, although cumulative development permitted under the policy would be capped at 3 dwellings in smaller parishes and at 5 dwellings in larger parishes. There are a number of problems with this approach. In particular, it would permit new housing development in remote locations including adjacent to "recognisable groups of

dwellings" that do not constitute a settlement. This would be contrary to national planning policy which seeks to promote sustainable development in rural areas and to avoid the development of isolated homes in the countryside. Moreover, whilst the policy states that "positive consideration will be given to self and custom build", it would equally allow for open market housing in these locations. In this regard, it is unclear that it would provide any additional incentive to deliver self and custom build housing.

- 83. We also have practical concerns regarding how this policy would operate. The approach of allowing for small open market housing developments in areas where housing has previously been strictly controlled is likely to attract significant interest. In this regard, it is unclear how the proposed cap could operate effectively in a situation where several applications were lodged concurrently in the same parish.
- 84. At the hearings, the possibility of Policy 7.5 operating as a self and custom build exception sites policy was discussed, and the Partnership subsequently indicated that it wished to pursue that approach. Such an approach would be justified given the need for self and custom build housing, which is discussed separately under Issue 6. Accordingly, MM17 modifies Policy 7.5 to that effect, and alters the policy wording to apply solely to settlements rather than "recognisable groups of dwellings". It also sets out criteria to ensure that such developments respect the form and character of the settlement and do not lead to an inappropriate cumulative level of development. Given the size threshold and policy criteria that would apply to such proposals, we do not consider that this approach would significantly affect the availability of rural exception sites for affordable housing.

Policy 7.6 - Preparing for New Settlements

- 85. Policy 7.6 sets out an approach to identifying one or more new settlements to be brought forward in the next local plan.
- 86. The Plan identifies enough sites to meet housing need to 2038 as is set out elsewhere in this report. This Plan will be subject to review in accordance with the provisions of the Framework. There is no submitted evidence that major new additional sites are required before 2038 or that new settlements should be a favoured option in any case. The supporting text to the Policy indicates that these new settlements could be delivered from 2026 which is contrary to the spatial strategy set out in the Plan.
- 87. The Policy is not consistent with the Sustainable Growth Strategy set out in Policy 1. It is not justified, does not accord with the submitted evidence, and provides significant uncertainty for communities. It is open to the authorities to consider options for future growth when they review the Plan but there is no

- need for this Plan to refer to such options in a policy. Indeed Policy 7.6 could be prejudicial to those considerations. **MM18** therefore deletes this policy.
- 88. **MM4** is necessary for effectiveness in order to make changes to the supporting text of Paragraph 187 to explain that a review of the Local Plan will need to assess options for longer term growth which may include the potential for a sustainable new settlement or settlements.

Conclusion

89. Subject to the modifications set out above, the strategy for the economy and areas of growth is justified, effective and consistent with the evidence.

Issue 4 – Whether the Plan policies relating to Sustainable Communities and Environment Protection and Enhancement are justified, effective and consistent with national policy?

Policy 2 Sustainable Communities

- 90. Policy 2 seeks to ensure that development is of high quality design, contributes to resilient and inclusive communities, and helps to address climate change. It covers various aspects of design, including accessibility, density, designing out crime, water efficiency, and energy consumption. There is clearly a need for a policy of this sort in the Plan. However, a series of modifications are necessary to remedy ineffective wording so that it is clear how a decision maker should react to development proposals. Modifications are also necessary to remove text that does not serve a clear purpose, to avoid unnecessary duplication including with other plan policies, and to avoid conflating distinct planning issues.
- 91. It is necessary to modify the first paragraph to insert "where relevant" as most of the policy criteria will not be relevant to all development proposals. Part 1 of the policy is altered so that appropriate emphasis is placed on non-car modes. Changes to part 4 of the policy are necessary to clarify that minimum densities are not merely "indicative" but that they will also be subject to consideration of accessibility and local character. In addition, part 9 of the policy is modified to remove reference to the automatic adoption of any more stringent optional standards that may emerge in the future. In this regard, the content of any such standards is currently unclear, including whether any stipulations would be attached to their adoption in a local plan. Were any such standards to emerge, that would be a matter for a future review of this Plan.
- 92. The deletion of part 10 of the policy is necessary as these matters are now addressed in the Building Regulations, which have subsequently set higher

national minimum energy efficiency standards than are referred to in the policy. A further change to the Building Regulations is planned for 2025 which will mean that homes built to that standard will be net zero ready. A new part 10 of the policy is necessary to address energy consumption in terms of design, layout, and orientation and to provide for the use of sustainable energy, local energy networks, and battery storage where appropriate. The transfer of part iv into the explanatory text is also necessary as this section is for information only and is not intended to guide the determination of planning applications.

- 93. We note the request to modify Policy 2 so that it would require major developments to detail how they would fund the necessary police infrastructure. However, Policy 4 already requires that development proposals support local infrastructure capacity improvements through on-site provision, providing land and developer contributions. Accordingly, such a modification is not required for soundness. The policy wording also adequately covers measures to mitigate and adapt to climate change, and no further modifications are required in this regard. The historic environment and the setting of the Broads are both addressed in Policy 3, and it is unnecessary to duplicate that here. None of the other changes suggested in the MM consultation are necessary for soundness, with the exception of a detailed alteration to refer to protecting water quality.
- 94. MM8 makes the changes referred to above.

Policy 3 Environmental Protection and Enhancement

- 95. Policy 3 sets out an approach that seeks to enhance the built, historic, and natural environments. In this regard, it contains criteria relating to design, designated and non-designated heritage assets, and designated and non-designated natural assets. A policy covering these matters is clearly necessary in the Plan. However, a number of modifications to the policy wording are necessary to ensure consistency with national policy and the statutory tests that relate to listed buildings, conservation areas, and those set out in the Habitats Regulations.
- 96. In terms of the 'Built and Historic Environment' section of the policy, several modifications are necessary in order to separate out distinct requirements and planning issues. Modifications are also necessary to include reference to conservation area appraisals and historic landscape character assessments, and to highlight the contribution that landscapes, views, and the Broads make to the historic environment. These changes are required for clarity and effectiveness.
- 97. With regard to the 'Natural Environment' section of the policy, a number of detailed modifications are necessary for clarity and to avoid conflating separate planning designations, including the distinct tests that apply to each. An additional bullet point is necessary to refer to the enhancement of the strategic

green infrastructure network, which was not adequately addressed in the submitted version of the policy. Modifications are also necessary to avoid lending the weight of the development plan to the Norfolk Green Infrastructure and Recreational Impact Avoidance and Mitigation Strategy and local green infrastructure strategies, as these are not Development Plan Documents and may be subject to revision without external scrutiny or oversight. Moreover, additional paragraphs within this section are necessary to require a project level HRA to be undertaken where there would be a likely significant effect on a European site, and to reflect the Partnership's nutrient neutrality strategy. Following the MM consultation, further detailed changes have been made for clarity and consistency with national policy.

- 98. A Written Ministerial Statement on Nutrient Neutrality in River Basin Catchments was issued during the examination, and Natural England wrote to a number of planning authorities to advise that as a competent authority under the Habitats Regulations, they should carefully consider the nutrient impacts of any new plans, policies and development proposals. This affects sites within the catchments of the Wensum Special Area of Conservation, the Broads Special Area of Conservation and the Broadland Ramsar, which cover most of the Plan area. The Partnership subsequently produced a Nutrient Neutrality Mitigation Strategy and a viability study addendum, and it agreed a statement of common ground with Natural England. As a result, modifications to Policy 3 were proposed that would require applicants to provide evidence, through a HRA, that relevant proposals would not adversely affect the integrity of sites in an unfavourable condition. This modification is necessary to ensure that the Plan accords with national planning policy and the Habitats Regulations.
- 99. **MM9** makes the above changes to Policy 3.

Conclusion

100. Subject to the abovementioned MMs, we consider that the Plan policies relating to Sustainable Communities and Environment Protection and Enhancement are justified, effective and consistent with national policy.

Issue 5 – Is the approach to Strategic Infrastructure justified and effective and does it accord with the evidence?

101. Policy 4 sets out the approach that is taken in respect of identifying and delivering strategic infrastructure improvements which are necessary to support the growth identified in the Plan. These improvements relate to transport and other strategic infrastructure including energy, health, education and utilities.

- 102. The Policy provides the overarching approach, with more detail set out in an appendix to the Plan. That appendix is not policy and can be updated without the need for a review of the Plan.
- 103. The Policy wording refers to the Transport for Norwich Strategy. This is a transportation plan led by Norfolk County Council, which covers a significant proportion of the Plan area. It sets out a number of key transport schemes and projects, some of which are necessary to support the levels and pattern of growth in the Plan.
- 104. To be justified and effective, the wording of Policy 4 needs to be modified to make it clear that the schemes listed within the Policy are not proposals within the Plan, but in most cases, schemes already being promoted and progressed by other bodies including Norfolk County Council and National Highways. In this sense, to be effective, these schemes should be more clearly expressed as contextual projects being undertaken by key partners rather than projects that may appear to be requirements of the Plan itself. The Norwich Western Link falls into this category, and the modified wording highlights that this is a scheme on which work is already underway. This road project is not required to deliver any allocation in the Plan but, it is appropriate for it to be referenced as a strategic infrastructure project being progressed by the Highway Authority.
- 105. There is also a need for the Policy to make reference to new police building infrastructure requirements within the list of strategic infrastructure categories, based on the evidence submitted.
- 106. In light of representations made to the MM consultation, we consider that for effectiveness and to make the policy wording unambiguous, a reference to green infrastructure strategy updates needs to be added to the paragraph of the Policy relating to the green infrastructure network.
- 107. MM10 addresses these matters.

Conclusion

108. Subject to **MM10**, the approach to Strategic Infrastructure accords with the evidence and is justified and effective.

Issue 6– Whether the Plan's approach to the provision of affordable housing, Gypsy, Traveller and Travelling Showpeople accommodation, self and custom build housing, and the housing needs of other groups, is justified, effective and consistent with national policy.

Affordable Housing

- 109. The evidence base underpinning the affordable housing requirements in Policy 5 is supported by the Greater Norwich Local Housing Needs Assessment 2021. The need for affordable housing across the Plan area is around 670 homes per annum which includes an allowance for stock lost through right to buy. We consider the evidence base that supports the policy requirement to be soundly based.
- 110. The lower policy requirement for Norwich city centre is based on the prevalence of previously developed land and the challenges in securing over 30% affordable housing on such sites. Both requirements have taken account of viability evidence.
- 111. We consider that the assumption that the SNVCHAP will provide 33% affordable housing to be appropriate. This is the policy requirement and there is no evidence before us which indicates that this level of provision cannot be achieved across that plan area.
- 112. The policy provides for circumstances where individual schemes on brownfield sites can justify a lower affordable housing delivery on the basis of a viability assessment. However, this approach is not justified since it is possible that the development of greenfield sites may also have viability issues due to possible abnormal costs and the Framework does not refer to brownfield sites only. If it can be demonstrated through a viability assessment that a site cannot provide the affordable housing required by policy, then the land status is not relevant. Therefore, an amendment to remove reference to brownfield sites is necessary.
- 113. The policy requires purpose-built student accommodation to provide affordable housing ordinarily on site. However, given the practicalities of securing and managing affordable housing within student housing schemes it should be modified to require a financial contribution to off-site affordable housing, for effectiveness.
- 114. The requirement for 10% of all affordable housing, rather than 10% of the total number of homes, to be provided as affordable home ownership is inconsistent with the Framework and therefore needs to be removed.

Gypsy, Traveller, and Travelling Showpeople Accommodation

Need and requirement

- 115. Following further work undertaken during the Examination, a requirement for 52 Gypsy and Traveller pitches was proposed over the Plan period to 2038. This is based on meeting the overall 'ethnic need' for pitches identified in the Greater Norwich Gypsy and Traveller Accommodation Assessment (2022) ('GTAA'), which is consistent with the most recent definition of "gypsies and travellers" in Planning Policy for Traveller Sites ('PPTS'). The GTAA is based on a thorough assessment which included a 90% survey rate of authorised pitches in the Plan area. Whilst around 10% of those surveys were undertaken via third parties, including family members, that is a relatively small proportion and there is no indication that this has undermined the results of the study. Moreover, the survey data was validated in discussion with the Norfolk and Suffolk Gypsy, Roma and Traveller Liaison Service, and by speaking to site managers. The assessment was also informed by stakeholder consultation including with the National Federation of Gypsy Liaison Groups and the Showmen's Guild of Great Britain.
- 116. Whilst it is argued that some Gypsy and Traveller families living in the Plan area have been omitted, no detailed evidence has been submitted in support of that contention. In this regard, a study undertaken in relation to the Kings Lynn GTAA has not been submitted to the Examination, and it is therefore unclear whether it has any implications for the Greater Norwich GTAA. An assumption has also been made about those residing in bricks and mortar accommodation who may wish to live on a Gypsy and Traveller pitch, and so the assessment is not restricted to those currently living in a caravan. Separately, whilst it is noted that caravans made up 0.45% of the total housing stock in the 2011 Census, that figure included park homes, agricultural workers accommodation, and other caravans not associated with Gypsies and Travellers. It is therefore of limited value in assessing the need for Gypsy and Traveller pitches.
- 117. In terms of migration assumptions, the GTAA assumes that inflows and outflows will balance out over the Plan period. However, as none of the surveyed households expressed a desire to leave the Greater Norwich area, this effectively assumes that no one will choose to in-migrate either. During the hearings, the Partnership stated that the 2021 Census indicated that in-migration rates were relatively low. The Norfolk and Suffolk Gypsy, Roma and Traveller Liaison Service representative also stated that in their experience movement in and out of Greater Norwich was limited. However, it is unlikely that there will be no in-migration into the area, as is currently assumed. The use of a criteria-based policy is therefore necessary to address such cases and to provide the requisite flexibility.

118. Overall, we consider the GTAA to be based on robust assumptions, and it forms an appropriate basis for planning for Gypsy, Traveller and Travelling Showpeople provision in the Plan area. In this regard, modifications to Policy 5 are necessary to include a requirement for both Gypsy and Traveller pitches and Travelling Showpeople plots based on the needs identified in the GTAA. This is necessary in order for the Plan to be positively prepared, justified, and consistent with national policy, as set out in PPTS.

Transit provision

119. The GTAA recommends that the Partner authorities set up a negotiated stopping places policy to address transit provision. In this regard, there is an established Norfolk and Suffolk unauthorised encampment protocol in place, which was summarised at the hearings as "toleration if possible, eviction if necessary". Such an approach has been used in recent years to manage unauthorised encampments in the area, the majority of which relate to Gypsies and Travellers who are visiting or passing through. The Norfolk and Suffolk Gypsy, Roma and Traveller Liaison Service representative stated that this established approach has worked well, and that around 50% of unauthorised encampments are tolerated on this basis. In light of the evidence before us, including that given at the hearing sessions, we are satisfied that this is a sensible approach to transit provision and that the Plan is therefore sound in the absence of allocating sites for this purpose.

Site allocations

- 120. The submitted version of the Plan did not include any site allocations for Gypsy and Traveller or Travelling Showpeople accommodation. In this regard, no potential sites were promoted to the Plan at any stage of Regulation 18 between 2018 and 2020. However, during the Examination, the Partnership undertook further work which led to the identification of several potential allocations. This is discussed further under Issue 7. Given the identified need for Gypsy and Traveller provision, and the availability of sites to meet this need, site allocations are necessary for the plan to be positively prepared, justified, and consistent with national policy.
- 121. In terms of the spatial distribution of sites, these are spread across the Plan area and are generally in rural locations. The proposed allocations are a mix of extensions to existing sites and entirely new sites, which would be capable of meeting the identified need which will largely arise from household growth.

Criteria in Policy 5

122. Policy 5 of the Plan sets out criteria against which to assess planning applications for Gypsy and Traveller and Travelling Show People sites. This approach is necessary to ensure that the Plan is positively prepared, flexible, and to provide a basis for determining planning applications on sites that are not allocated in the Plan. However, modifications to Policy 5 are necessary to identify the site allocations and the assumed capacity and delivery timescales for each. Further modifications are necessary to clarify that the loss of existing pitches will be resisted unless certain circumstances apply, which is necessary to protect the existing supply of sites. In addition, modifications to policy criteria relating to accessibility and landscaping are necessary as most Gypsy and Traveller sites are located outside of the urban area. Other modifications are necessary for clarity, and to reflect the need for adequate storage at Travelling Showpeople plots.

Self and Custom Build Housing

- 123. Policy 5 requires that proposals of 40 dwellings or more should provide at least 5% of plots as serviced self and custom-build plots, unless a lack of need can be demonstrated, or a 12-month marketing exercise has been undertaken. Whilst this requirement excludes proposals for flats, a modification is required to exclude other schemes where provision of self and custom build would be clearly impractical, e.g. schemes of wholly terraced housing.
- 124. Each Partner authority keeps a self-build and custom housebuilding register of those who wish to acquire serviced plots in order to build their own home. These registers are managed differently; in Norwich and Broadland a fee is charged to register and registrations must be renewed annually, whereas in South Norfolk there is no fee or mandatory renewal process. In the 7 years following the registers being set up in 2016, a total of 39, 92, and 719 unique registrations were received in Broadland, Norwich, and South Norfolk respectively. This is a significant range of figures. However, not everyone who wishes to build a self or custom build property will necessarily choose to register, particularly in areas where a fee is charged. Conversely, the lack of a fee may encourage registrations in other areas. Actual demand for each of the 3 Partner authorities is therefore likely to be somewhere between the figures for Norwich and South Norfolk, although this would still represent a considerable level of demand. We also note that some of the Partner Authorities count all developments of 1-5 dwellings as being self and custom build housing, which is likely to artificially inflate the assumed supply that has come forward. In these circumstances, the requirement in Policy 5 is justified in order to deliver self and custom build housing in the Plan area.
- 125. In terms of the supply of plots this requirement would deliver, Table 6 of the submitted Plan identifies that 'new allocations' would contribute 10,704

dwellings to the overall housing supply. However, that figure includes large sites such as Anglia Square (Ref GNLP0506), the East Norwich Strategic Regeneration Area (Ref GNLP0360/3053/R10), and other sites in Norwich city centre that will deliver mostly flatted development and so would be exempt. A number of the proposed housing allocations also have an assumed capacity of less than 40 dwellings or have now been granted planning permission. Moreover, most 'existing commitments' in the Plan housing supply already have planning permission. Accordingly, the contribution to the supply of self and custom build plots from this source is likely to be no more than around 200-300 dwellings. The policy 5 requirement is therefore unlikely to deliver an oversupply of self and custom build plots, even in combination with modified policy 7.5 (discussed separately under Issue 3).

126. A number of practical concerns regarding the delivery of self and custom build plots under Policy 5 have been raised. However, the requirement to market such plots for 12 months before they revert to open market housing could be accommodated in most build programmes with appropriate planning. Whilst a lack of demand for such plots in schemes elsewhere has been cited, it is unclear whether those examples are representative of demand in Greater Norwich. The Partnership has also drawn our attention to recent planning applications that have included provision for self and custom build plots. Moreover, the Council's Viability Appraisal Supplementary Appendix 2 suggests that this policy requirement will not reduce scheme viability. Whilst it is argued that it will complicate the planning process and some elements of the construction programme, there is no detailed evidence before the Examination that this would have a significant negative effect on viability.

Purpose-built Student Accommodation

- 127. Policy 5 is supportive of purpose-built student accommodation within the University of East Anglia ('UEA') campus. This approach is justified and is supported by site allocations within the campus area. However, a modification is necessary to clarify that proposals should only have regard to, rather than accord with, the UEA Development Framework Strategy as this is not a Development Plan Document. A further modification is required to clarify that purpose-built student accommodation within the UEA campus will not be required to provide an affordable housing contribution, as these sites would not be suitable for general needs housing given their campus location.
- 128. Away from the UEA campus, the policy sets criteria against which applications for purpose-built student accommodation would be assessed. Modifications to this part of the policy are necessary for precision, and to clarify that an offsite affordable housing contribution will be sought. The requirement to "make provision for a policy compliant proportion of affordable housing that would be expected if the site were developed for general needs housing" is deleted as it is ineffective. In this regard, it is not clear how the amount of affordable housing

that would otherwise be delivered could be calculated in the absence of an alternative scheme. Instead, the modified policy wording states that detailed guidance will be provided in a Supplementary Planning Document, which would allow for a more practical approach to be devised.

129. In terms of the principle of seeking affordable housing contributions from purpose-built student accommodation, our view is that this is appropriate outside of the UEA campus. In this regard, these uses are residential in nature and typically occupy sites that could otherwise be developed for general purpose dwellings.

Accessible and Specialist Housing

130. The approach to accessible and specialist housing in Policy 5 is generally sound, but the sentence requiring affordable housing to be provided in all specialist older persons housing schemes (rather than just in major development), does not accord with national policy and needs to be deleted. The affordable housing requirements are set out elsewhere in the policy. There is no need for a modification to the Policy to set out a requirement for the number of specialised units which the Plan as a whole should deliver. Some sites are allocated for this use specifically and Policy 5 is positively worded and encourages specialised, accessible and adaptable homes.

Conclusion

131. All of the modifications to Policy 5 described above are set out in **MM11**. Subject to these modifications, we consider that the Plan's approach to the provision of affordable housing, Gypsy, Traveller and Travelling Showpeople accommodation, self and custom build housing, and the housing needs of other groups, is justified, effective and consistent with national policy.

Issue 7 – Are the site allocations consistent with the Spatial Strategy and the evidence, are they justified and effective and can they be delivered?

Site Assessment Process

132. Potential site allocations were assessed using a standardised approach. This included subjecting all submitted sites to a 'red, amber, green' Housing and Economic Land Availability Assessment ('HELAA') assessment and sifting out sites that were subject to over-riding constraints. This produced a shortlist of reasonable alternatives that were subject to SA. The shortlisted sites were then discussed in detail with Highways, Development Management, Lead Local Flood Authority and Children's Services colleagues to come up with a list of

preferred sites for allocation. Whilst it is argued that this latter stage was opaque and relied on informal discussions and subjective opinion, it is inevitable that professional judgement will play a role in the allocation process. Moreover, the comments / input from each participant is recorded in the Site Assessment booklets and the reason for selecting certain sites is clearly set out. Overall, we consider this to be a robust approach that has led to the identification of sites which are generally appropriate for allocation (with a small number of exceptions). Each proposed site allocation is subject to further detailed discussion below.

- 133. Whilst the assessment of some sites has been challenged, the judgements that have been made are within the bounds of reasonableness in our view. The Site Assessment booklets adopt a different approach to the SA. However, that is not unsurprising given that the SA is a high level document and is just one of the pieces of information that feeds into the selection of potential allocations.
- 134. Overall, we are satisfied that the Partnership's approach to site assessment and selection is appropriate and is justified.

Sequential and Exception Tests

- 135. Several of the proposed allocations incorporate land that is at risk of either surface water or fluvial flooding. In some cases, this affects only a very small part of the site (less than 5%) and so could easily be avoided at application stage. Moreover, given the location of these areas of flood risk within the site, it is often impractical to exclude them from the allocation altogether. In such cases, we consider that the Sequential Test has been met. Separately, several brownfield allocations in and around Norwich city centre are either wholly or partly within Flood Zones 2 and 3 associated with fluvial risk from the River Wensum. However, these sites are essential to deliver the Plan's strategy which seeks to maximise brownfield development and regeneration opportunities, particularly in and around the city centre. In this regard, there are insufficient brownfield sites in accessible locations such as these to meet the Plan need for housing, which has necessitated the allocation of greenfield sites. In that context, and having regard to guidance at paragraph 163 of the Framework to take into account wider sustainable development objectives, we consider that these sites meet the Sequential Test. Moreover, with the exception of GNLP2163, each of these sites has either been previously allocated for development in the Norwich Site Allocations and Site Specific Policies Local Plan (2014) or has been granted planning permission.
- 136. A number of these sites are also partially within Flood Zone 3, and are therefore required to meet the Exception Test. Those sites are GNLP0360, R10, CC4B, CC7 and CC8. In the case of sites CC4B, CC7, and CC8, 21%, 2%, and 1% respectively of these sites are in Flood Zone 3, which relates to flood risk

associated with the River Wensum. These are prominent, riverside, brownfield sites in highly accessible locations with the potential to deliver significant numbers of new dwellings. The development of these sites also has the potential to enhance the river frontage and would deliver significant regeneration benefits to Norwich city centre. These wider sustainability benefits would outweigh the flood risk in our view, which in any case affects relatively small proportions of each site. With regard to sites GNLP0360 and R10, these are component parts of the East Norwich Strategic Regeneration Area, which is the largest site in the Plan and a key regeneration opportunity. The wider sustainability benefits of delivering these sites would be significant, including a substantial number of new dwellings, new bridges across the Rivers Wensum and Yare, and infrastructure that would connect the city centre to the open countryside and The Broads National Park to the east. These wider sustainability benefits would outweigh the flood risk in our view. Furthermore, each of these sites could be made safe for its lifetime, and this would be ensured through Plan Policy 2 and the site-specific policies. Consequently, the Exception Test is passed.

137. In addition, a number of the proposed Gypsy and Traveller site allocations are partially affected by surface water flood risk. In such cases, the site-specific policy requires that development of these areas be avoided. Moreover, given the very limited availability of suitable Gypsy and Traveller sites for allocation, each of these sites would meet the Sequential Test.

General Site Allocation Matters

- 138. A number of representations assert that detailed changes should be made to settlement boundaries within the Plan area. However, these are designated in other plans that have been adopted by each of the Partner authorities. Any detailed review of the settlement boundaries will therefore take place as part of any review of those separate plans, which are not superseded by the GNLP.
- 139. Modifications **MM112**, **MM141**, and **MM143** delete housing allocations in Hingham, Marsham and Reedham, for reasons which are set out below. In this regard, the Plan does not set a strategy or housing need figure that is specific to these settlements. Given that the Plan identifies a sufficient overall supply of housing it is unnecessary to allocate additional sites in these settlements, which in any case are towards the bottom of the settlement hierarchy.

Modifications that apply to multiple site-specific policies

140. A number of MMs have been applied to multiple site-specific policies. For sites within the locally designated Norwich 'Area of Main Archaeological Interest', a criterion has been added which requires the submission of an archaeological assessment at application stage. This is necessary to protect archaeological

interests in and around the area of the former walled city. For site-specific policies that refer to conservation areas, the policy wording has been modified to state "conserve, and, where opportunities arise, enhance", rather than "conserve and enhance" to ensure consistency with national planning policy and the statutory test at s72(1) of the Planning (Listed Buildings and Conservation Areas) Act 1990. A significant number of site-specific policies have also been altered to comply with modified Policy 2 in relation to reduced levels of car parking in highly accessible locations. In addition, all cross-references to Policy CS16 of the Norfolk Minerals and Waste Core Strategy have been moved to the supporting text to prevent unnecessary duplication of policies in other plans.

- 141. A number of site-specific policies state that "a minimum of", "at least", or "up to" a certain number of dwellings shall be permitted. However, in most cases this was not justified, and these policies have therefore been modified to state "approximately", which allows for an appropriate degree of flexibility. Following these changes, statements such as "more homes may be accommodated, subject to an acceptable design and layout, as well as infrastructure constraints" are unnecessary and have been deleted. Separately, following the publication of the Water Cycle Study, it was no longer justified to require phasing to be in line with upgrades to certain water recycling centres, and these references have therefore been deleted.
- 142. The wording of several site-specific policies has been modified to remove reference to the acceptability of a proposal being subject to measures "required by the Highway Authority", or requirements that the Historic Environment Record be consulted. This is necessary as a proposal could be acceptable in highways terms despite not incorporating certain measures requested by the Highway Authority. In this regard, acceding to the opinion of the Highway Authority should not be a policy requirement. Similarly, a proposal could be acceptable in terms of its impact on the historic environment without the Historic Environment Record having been consulted. It should therefore not be a policy requirement to do so. Moreover, the planning authority is responsible for determining planning applications, and not any other body.
- 143. We consider that adding references to actions such as 'early engagement' with a statutory authority are not necessary for soundness. It is also asserted that there is an inconsistency between policies for sites in Norwich that are adjacent to the River Wensum, as some refer to the Broads and others do not. However, that is not a soundness issue, and the Partnership is able to add such references to the supporting text should it wish to do so. Similarly, cross-references to the dark skies of the Broads are not necessary for soundness.
- 144. A number of the site-specific policies refer to nearby designated heritage assets, including listed buildings and conservation areas. However, it is unnecessary for soundness that these be comprehensive of every heritage asset that may be affected by a development. In this regard, designated

heritage assets are protected by other development plan policies that will apply at planning application stage.

Identification of Gypsy and Traveller, and Travelling Showpeople, site allocations

- 145. The Partnership has undertaken a pro-active approach to the identification of potential Gypsy and Traveller, and Travelling Showpeople, site allocations. In this regard, it has reviewed existing Council-owned sites, consulted with Gypsies and Travellers, and Travelling Showpeople residing in the Plan area, and engaged a local land agent to look for sites on its behalf. It has also encouraged the submission of potential site allocations from land owners. This proactive approach led to the identification of a pool of potential sites, which were then subject to a detailed site selection process based on that used in the HELAA. Each site has also been subject to SA and HRA assessment. In our view, this is a robust approach to identifying and assessing potential sites.
- 146. The capacity of each allocation has been assessed based on either input from the landowner/developer, or by applying a standard density assumption, depending on the available information. With one exception (site GNLP5004R, discussed below) the assumed capacity is realistic. The availability and delivery of each site has also been robustly assessed.
- 147. In terms of accessibility, most of the site allocations are in rural and semi-rural locations. The majority of these are extensions to or intensifications of existing Gypsy and Traveller sites, and their location reflects the fact that most Gypsy and Traveller sites are located outside of existing urban areas. In addition, the availability of potential Gypsy and Traveller site allocations is limited, particularly when compared to potential housing allocations. In these circumstances, a less rigid approach to accessibility is justified in comparison to that which has been applied to bricks and mortar housing. Nonetheless, we are satisfied that the accessibility of the proposed site allocations is not unacceptable.
- 148. In addition to the need for Gypsy and Traveller pitches, the GTAA identifies a need for 43 Travelling Showpeople plots. Whilst the Plan does not identify any allocations to meet this need, that is in the context of an absence of sites either being put forward or identified for this purpose. This was despite an extensive search process which, conversely, led to the identification of several Gypsy and Traveller site allocations. Moreover, a Statement of Common Ground has been agreed between the Partner Authorities and the Showmen's Guild of Great Britain (Eastern Region) that endorses the use of a criteria-based policy to meet the needs of Travelling Showpeople. In these circumstances, we consider this approach to be soundly based.

Housing and Mixed Use Site Allocations

Norwich

East Norwich Strategic Regeneration Area (GNLP0360/3053/R10)

- 149. The East Norwich Strategic Regeneration Area ('ENSRA') is a key strategic site in the Plan. It consists of three brownfield regeneration sites by the rivers Wensum and Yare, along with an area of land in front of ATB Laurence Scott. It is a major opportunity to create a new urban quarter for Norwich with the potential to be well linked into the city centre and to the countryside to the east along the river corridors. The recent developments close to Norwich City's stadium offer a glimpse of how this corridor could be extended further and link sustainably to the station and the core of the city. The principle of development here links well to the Plan's spatial vision and strategic objectives. It is a fundamental part of the future development of the city and central to the growth ambitions of the Greater Norwich area.
- 150. Parts of the site are allocated in the adopted Norwich Site Allocation and Site-Specific Policies Plan (2014). However, the proposed allocation in this Plan is significantly larger and includes additional land such as the Carrow Works site.
- 151. It is clear to us that the delivery of the whole ENSRA presents significant challenges. A number of constraints would have to be overcome, including obstacles to securing access to parts of the site. The redevelopment of the Carrow Works site requires demolition of some large buildings whilst protecting the heritage assets of the site including the listed Carrow Abbey. The Utilities site is constrained by the presence of railways and the river and would require significant investment in infrastructure to bring it to fruition. It requires an all-modes bridge across the River Wensum from the Deal Ground which itself requires a new bridge across the River Yare from the May Gurney site.
- 152. The delivery of the whole ENSRA relies upon a significant degree of public funding. Evidence presented by the Partnership indicates a requirement of £153M of public sector funding in order to generate a 15% profit on Gross Development Value, which is a rate considered necessary to attract private sector investment. Progress has been made on identifying and securing external finance but the certainty of an allocation in the Plan will assist the Partnership and promoters in working to bring in such funding. If not allocated in the Plan, the prospects of securing public funding through for example Homes England sources, and the consequential private sector investment, would be less likely. Parts of the site are not reliant on such funding and their early development will assist in creating a residential environment which could help to bring forward the more remote parts of the ENSRA.

- 153. However, the evidence before us does not support the likely prospect of the Utilities Site coming forward before the end of the Plan period. Access to it is constrained by the railway line and river, and significant infrastructure works will be required to progress its delivery. However, the Utilities site should be allocated as it is clearly a part of the ENRSA site, enables benefits to be brought to the wider redevelopment, and requires regeneration. There are no planning reasons why redevelopment cannot be commenced within the Plan period if funding and delivery constraints can be overcome.
- 154. Progress on the planning application for the Carrow Works has been slower than envisaged, whilst there has been progress with the reserved matters planning application for the May Gurney/Deal sites suggesting earlier delivery is more likely there.
- 155. For these reasons we consider that the allocation of the ENSRA is justified and positively prepared. However, we consider that the proposed timetable is overly ambitious. The evidence before us does not support the position that the whole ENSRA would be complete by 2038. Nor does it support the position that the allocation, other than on the May Gurney/Deal site, would start to deliver housing completions in 2025/26. For the reasons set out above, we do not consider that the Carrow Works site will start to deliver in the first five years. We therefore consider it necessary for a modification to the trajectory to show that the housing delivery is moved backwards within the Plan period. This has implications for the 5 year supply position which we address in Issue 8.
- 156. A small part of the ENSRA site is outside of the Plan area, and so a reduction of the total expected delivery within the Plan area is required. Further reductions are needed for the reasons set out above. The appropriate number of homes to be delivered on the site within the Plan period is therefore around 3000 units.
- 157. The detailed policy for the ENSRA, (GNP0360/3053/R10) sets out a number of site-specific requirements. In the submitted plan there is a significant degree of duplication between the Policy set out here and Policy 7.1. This is not effective. **MM13** and **MM22** address this.
- 158. Modifications to the policy wording are necessary to identify the key pieces of infrastructure that will need to be delivered across the component parts of the allocation. This includes the provision of bridges over the River Wensum and the River Yare, pedestrian and cycle connections, a marina, a site for a primary school, land for healthcare provision, and other highways and infrastructural works. Modifications are also required in order to clarify the role and scope of a Supplementary Planning Document which will provide detailed planning guidance for the development of the site. In this regard, the Partnership now intend to prepare an SPD instead of the 'masterplan' which was previously referred to in the policy. Further modifications are necessary to ensure that a

high quality of design is achieved, to address heritage assets within and close to the site, and to clarify the requirement for archaeological assessment. **MM22** makes these changes, which are necessary for effectiveness and to ensure that the policy is justified.

159. Separately, it is unnecessary for the policy to itemise every designated heritage asset that may be affected by the development of this site as these assets are protected by other plan policies that will apply at application stage. The level of detail in relation to design is also sufficient. In our view, none of the further changes suggested in the MM consultation are necessary for soundness.

Land adjacent to the River Wensum and the Premier Inn, Duke Street (GNLP0068)

160. This is a brownfield site located within Norwich city centre that benefits from extant planning permission for student accommodation. It is appropriate to allocate it for residential-led development, subject to modifications to the policy wording which are necessary for clarity and to address the soundness issues identified above. These are addressed in **MM23**.

Land adjoining the Enterprise Centre at Earlham Hall (GNLP0133BR)

161. Earlham Hall is a Grade II* listed building and the site contains other listed buildings, an Historic Park and Gardens, and is in a Conservation Area. The wording of criterion 2 of the Policy needs to be modified for effectiveness to require that a heritage impact assessment will be required, and to address the soundness issues identified above. **MM24** achieves this.

Land north of Cow Drive, University of East Anglia (GNLP0133C)

162. To be effective and justified the policy needs to be modified to replace the word 'minimum' with 'approximately' when referring to the number of student bedrooms required as part of the allocation. In addition, the final paragraph is not necessary as it refers to development needing to accord with an approved planning consent. **MM25** makes these changes.

Land between Suffolk Walk and Bluebell Road (GNLP0133DR)

163. To be effective and consistent with national policy, criterion 2 needs modifying to require a heritage impact assessment to be undertaken, and to address the soundness issues identified above. Paragraph 2.39 of the supporting text refers to a requirement for opening up new areas of public access as part of proposed development. The evidence as to how this could be secured or whether it is a reasonable requirement to impose on an applicant is not convincing. This requirement is not justified and needs to be deleted. MM26 makes these changes.

Land at Constitution Motors, 140-142 Constitution Hill (GNLP0282)

164. This is a cleared brownfield site in Norwich, with extant planning permission for 12 dwellings. It is appropriate to allocate for residential development subject to modifications to the policy wording which are necessary for clarity and to address the soundness issues identified above. These are remedied in **MM27**.

Land at the UEA Grounds Depot Site, Bluebell Road, University of East Anglia (GNLP0133E)

165. The allocation is for future development at the university. It is expected to come forward in the later part of the Plan period. The policy makes provision for additional student bedroom accommodation with ancillary space. The allocation is sound without modification.

Former Eastern Electricity Headquarters (Dukes Wharf), Duke Street, (GNLP0401)

166. This is a mixed-use site. The housing element of the scheme could be residential or student accommodation. The allocation is sound in principle, subject to modifications that are necessary for clarity, for effectiveness in relation to heritage interpretation measures, and to address the soundness issues identified above. **MM28** resolves these issues.

Land at Whitefriars, Norwich (GNLP0409AR)

167. Most of this site was previously allocated for mixed-use development in the Norwich Site Allocations and Site Specific Policies Local Plan (2014). It benefits from planning permission for a mixed use scheme of dwellings and commercial units and is currently under construction. The site is appropriate for re-allocation in the Plan, however, modifications are necessary to address the soundness issues identified above. **MM29** addresses these.

Land south of Barrack Street, Norwich (GNLP0409BR)

- 168. The site is currently used as a surface car park that serves the adjacent office buildings and is located on the edge of Norwich city centre. It was previously allocated for mixed-use development in the Norwich Site Allocations and Site Specific Policies Local Plan (2014). An outline permission for 200 dwellings and office space was approved in 2016, although this has since lapsed.
- 169. The site promoter contends that the policy wording should specify that a multistorey car park be re-provided as part of any re-development of the site. In this regard, it is asserted that the existing level of parking is necessary to retain occupiers of the adjacent offices, due to the ready availability of car parking at

competitor office parks on the urban edge. The policy wording does not comment on the re-provision of parking, and this is a detailed matter that could be dealt with at application stage. In this regard, this is a sensitive design location, next to the river and near to designated heritage assets, and specifying the form of any re-provided car parking is not appropriate at this stage.

170. In our view the site is appropriate to allocate for mixed use development. However, given the uncertainty about when the site will come forward, it should not be included in the 5 year supply. Modifications to the policy wording are also necessary to reflect the uncertainty regarding the number of dwellings that will be provided, to correct some factual errors, and for effectiveness. These are remedied in **MM30**.

Land adjoining Sentinel House, (St Catherine's Yard) Surrey Street (GNLP0451)

171. This is a vacant brownfield site in Norwich city centre that was granted planning permission for student accommodation in 2018. It is appropriate to allocate for residential development, subject to modifications to the policy wording which are necessary for clarity, to require replacement planting for any loss of trees, and to address the soundness issues identified above. These are remedied in **MM31**.

Land at and adjoining Anglia Square (GNLP0506)

- 172. This is a prominent brownfield site that is proposed as a residential-led mixed-use allocation, with the potential to deliver significant regeneration benefits to this part of Norwich city centre. It is in a sensitive location being set within a conservation area and in close proximity to a number of listed buildings. In this context, and given the likely mix of uses, the assumed figure of 800 dwellings is a reasonable approximation. However, additional wording is required to clarify that the precise number of homes should be determined at application stage in light of a detailed scheme. Other modifications to the policy wording are also necessary for clarity, effectiveness, and to ensure that the presence of designated heritage assets is adequately addressed. These matters are addressed in MM32.
- 173. The delivery of this site is reliant on a significant sum of grant funding, which has strict delivery timescales attached to it. Given these timescales and the commitment of the developer to achieve them we consider that the site will deliver as envisaged within the 5 year period.

Land at and adjoining St Georges Works, Muspole Street (GNLP2114)

174. This is a brownfield site on the northern edge of Norwich city centre. It is being promoted for development in the short term and is appropriate to allocate for

residential led mixed use development. However, modifications to the policy wording are necessary to allow for greater flexibility in terms of the uses that are specified, and to clarify that the site is capable of providing either around 110 homes or 5,000 square metres of commercial floor space, and not both. These, and other modifications which are necessary for clarity and to address the soundness issues identified above, are addressed in **MM34**.

Friars Quay Car Park, Colegate (GNLP2163)

175. A modification is required to make it clear that the site is expected to provide approximately 25 homes rather than require that to be a minimum. Such a requirement would be overly restrictive on this relatively small site. Further changes are necessary to address the soundness issues identified above.

MM35 addresses these.

Land west of Eastgate House, Thorpe Road (GNLP2164)

176. The allocation is sound in principle, subject to modifications which are necessary to address the soundness issues identified above. **MM36** addresses these.

Site at St Mary's Works and St Mary's House (GNLP3054)

177. This is a brownfield site on the northern edge of Norwich city centre. It previously benefitted from planning permission for mixed use development including 151 dwellings, but this has since lapsed. Nonetheless, the site is being promoted for development in the short-to-medium term and is appropriate to allocate for residential led mixed use development. However, modifications to the policy wording are necessary to allow for greater flexibility in the uses that are specified, and to clarify that any development should be residential led. Further modifications are required to remove unjustified requirements to enhance the adjoining churchyard and to provide housing "in response to identified local community needs", which is not specified for any other allocation. Modifications are also necessary for clarity, and to address the soundness issues identified above. These matters are covered in MM37.

14 Ber Street, Norwich (CC3)

178. This site is allocated in the Norwich Site Allocations and Site Specific Policies Local Plan (2014) and the principle of development for residential led mixed use housing is therefore established. The allocation is sound in principle, subject to general modifications for effectiveness and to address the soundness issues identified above. **MM39** addresses these points.

Land at Rose Lane/Mountergate (CC4a)

179. This is part of a previously allocated site for mixed uses, which is mostly owned by Norwich City Council. It is expected to come forward later in the Plan period. The Council now consider that it could deliver more than 50 homes so it is necessary to modify the current wording which restricts it to that amount. **MM40** makes these changes and other modifications which are necessary to address the soundness issues identified above.

Land at Mountergate/Prince of Wales Road (CC4b)

180. This is part of a previously allocated site for mixed uses that is a significant regeneration opportunity adjacent to the river. The principle of the allocation has been established and is justified. As with CC4a, the site is expected to deliver towards the later part of the Plan period. The Policy erroneously refers to a requirement to retain public open space whereas it should refer to provision of new public open space. **MM41** makes these changes and other modifications that are necessary to address the soundness issues identified above.

Hoborough Lane, King Street (CC7)

181. The allocation is sound in principle, subject to modifications which are necessary for clarity and to address the soundness issues identified above. **MM42** makes these changes.

King Street Stores, Norwich (CC8)

182. The allocation is sound in principle. However, criterion 3 of the policy and the supporting text at paragraph 2.140 need to be amended to refer to the need to retain the trees on the King Street frontage as part of any development proposal. The trees are covered by a Tree Preservation Order and the policy needs to be clear about the importance of retaining the trees which currently make an important contribution to the street scene. Further modifications are necessary to address the soundness issues identified above. **MM43** makes these changes.

Land at Garden Street and Rouen Road, Norwich (CC10)

183. The allocation of this site is sound in principle, subject to modifications to remove wording which unnecessarily repeats national policy on design, and to address the soundness issues identified above. **MM44** addresses these.

Land at Argyle Street, Norwich (CC11)

184. The allocation of this small site is sound in principle subject to modifications that are necessary to address the soundness issues identified above. **MM45** addresses these.

Norwich Mail Centre, 13-17 Thorpe Road (CC15)

185. Although currently in commercial use, the evidence indicates that there is a reasonable prospect that this site will come forward as a housing site in the Plan period. It is currently allocated in Norwich Site Allocations and Site Specific Policies Local Plan (2014) and the principle of redevelopment is therefore established. Its allocation in this Plan is sound subject to modifications to specify the designated heritage assets that any redevelopment proposals would have to respect, and to clarify policy wording. **MM47** addresses these.

Land adjoining Norwich City Football Club north and east of Geoffrey Watling Way (CC16)

186. This site was previously allocated for mixed-use development in the Norwich Site Allocations and Site Specific Policies Local Plan (2014). Much of the site benefits from planning permission for housing development, and it remains appropriate to re-allocate in this Plan. However, modifications to the policy wording are necessary to address the soundness issues identified above, which are remedied in **MM48**.

Land at 140-154 Oak Street and 70-72 Sussex Street, Norwich (CC19)

187. This site was allocated in the Norwich Site Allocations and Site Specific Policies Local Plan (2014) as two separate sites and the principle of redevelopment is therefore established. The evidence indicates it is likely to come forward in the Plan period. The boundary is proposed to be amended slightly from that in the previous plan. The allocation is sound in principle, subject to correcting the address of the site in the Policy heading (to 150-154 Oak Street and 70-72 Sussex Street) and modifying the policy wording to address the soundness issues identified above, together with consequential changes to the supporting text. **MM49** makes these changes.

Land to rear of City Hall, Norwich (CC24)

188. This site lies directly behind the City Hall in the commercial heart of Norwich city centre. It was previously allocated in the Norwich Site Allocations and Site Specific Policies Local Plan (2014) and the principle of development is therefore established. The evidence indicates that with a more committed and positive

approach to disposal/redevelopment from the City Council it will come forward in the period of this Plan. The allocation is sound in principle, subject to modifications to the policy wording which are necessary for clarity and to address the soundness issues identified above. **MM50** makes these changes.

Westwick Street Car Park Norwich (CC30)

189. This small site was previously allocated in the Norwich Site Allocations and Site Specific Policies Local Plan (2014) and the principle of development is therefore established. It is likely to come forward in the period of this Plan and its allocation is, in principle, sound. The policy wording needs to be amended to address the soundness issues identified above. **MM51** addresses this.

John Youngs Limited 24 City Road (R7)

190. The allocation of the site is sound in principle, subject to modifications to the policy wording which are necessary for clarity and to address the soundness issues identified above. **MM54** addresses these issues.

Site of former gas holder at Gas Hill, Norwich (R13)

191. The allocation of the site is sound in principle, subject to modifications to the policy wording which are necessary for clarity, to specify nearby heritage assets, and to address the soundness issues identified above. **MM55** addresses these issues.

Land at Ketts Hill and east of Bishop Bridge Road, Norwich (R14/R15)

192. The allocation of the site is sound in principle, subject to modifications to the policy wording which are necessary for clarity and to address the soundness issues identified above. **MM56** addresses these issues.

Site of former Van Dal Shoes, Dibden Road, Norwich (R17)

193. The allocation of the site is sound in principle. The policy needs to be modified to replace 'minimum' with 'approximately' given the evidence and to make a consequential change to the supporting text. **MM57** addresses these issues.

Site of former Start Rite Factory, 28 Mousehold Lane (R18)

194. This is a brownfield site that benefits from planning permission for a 79 bed residential care home and 42 supported living apartments. At the time of the hearings, construction was underway. The allocation is sound in principle

subject to modifications to the policy wording which are necessary for clarity to address the soundness issues identified above. These are remedied in **MM58**.

Land north of Windmill Road, Norwich (R19)

195. This is a vacant site in Norwich, surrounded by existing housing, that was granted planning permission for 17 dwellings in 2019. It is appropriate to allocate for residential development, subject to modifications which are necessary to address the soundness issues identified above. These are remedied in **MM59**.

Land east of Starling Road, Norwich (R20)

196. This is a cleared brownfield site in close proximity to the northern edge of Norwich city centre. Planning permissions have been granted on different parts of the site for a total of 28 dwellings. Given these separate permissions, a reference in the policy wording to comprehensive development is not justified. It is appropriate to allocate for residential development, subject to modifications to the policy wording which are necessary for clarity and effectiveness. These are addressed in **MM60**.

Land at Hurricane Way, Airport Industrial Estate, Norwich (R29A and B)

197. These are two previously allocated sites within the Airport Industrial Estate. The principle of development is therefore established. Although they have not yet come forward for development, there is evidence to indicate that they will do so in this plan period. The allocation for both parcels is sound subject to modifications that are necessary to address the soundness issues identified above. This is addressed in **MM61**.

Heigham Water Treatment Works, Waterworks Road, Norwich (R31)

198. The site was allocated in the Norwich Site Allocations and Site Specific Policies Local Plan (2014) and the principle of development is therefore established. Although reduced in extent to reflect the operational requirements of Anglian Water, the allocation of the site is sound in principle subject to modifications to the policy wording which are necessary to address the soundness issues identified above. **MM63** addresses these issues.

Mile Cross Depot, Norwich (R36)

199. This site was allocated in the Norwich Site Allocations and Site Specific Policies Local Plan (2014). The principle has therefore been established. The site has been cleared and is the ownership of Norwich City Council. Planning proposals

are being advanced by the Council and the evidence indicates that homes could be completed in on the site early in the plan period, with some within the first five years. The allocation is sound in principle but the policy needs to be clarified for effectiveness to refer to the number of homes not being a minimum and to specify that the final number of homes to be delivered may be dependent upon the scale of community uses delivered as part of the scheme. **MM64** addresses these issues.

The Norwich Community Hospital site, Bowthorpe Road (R37)

200. This is an NHS hospital site within Norwich, part of which was allocated for housing development in the Norwich Site Allocations and Site Specific Policies Local Plan (2014). It benefits from outline planning permission to provide a new hospital, residential care home, extra care units, key worker units, and other residential units through the conversion of Woodlands House. Part of the site falls outside of this permission, and this land has the potential to deliver a further 50 dwellings. However, subsequent meetings with the Trust indicate that various development options are being considered, and in these circumstances, the site is unlikely to contribute towards the 5 year supply. Whilst this is an appropriate site to allocate for mixed use development, modifications to the policy wording are necessary to reflect the number of dwellings indicated in the outline permission, which is addressed in MM65.

Three Score, Bowthorpe (R38)

201. This Council-owned site was previously allocated for housing development in the Norwich Site Allocations and Site Specific Policies Local Plan (2014). It benefits from outline planning permission for 1000 dwellings, a proportion of which have now been developed. Key pieces of infrastructure have also been implemented including a spine road through the site. It is currently being developed by a Council-owned local housing company with a significant proportion of affordable housing, and given the evidence that has been presented, the delivery assumptions appear to be realistic. The site is appropriate to allocate for housing development. However, modifications to the policy wording are necessary to correct the residual capacity of the site. This is remedied in **MM66**.

Land west of Bluebell Road, and north of Daisy Hill Court/Coralle Court, Westfield View (R42)

202. This is a previously developed site, the majority of which was allocated for over-55s housing in the Norwich Site Allocations and Site Specific Policies Local Plan (2014). Part of the site now benefits from planning permission for 50 dwellings, and a masterplan for the whole site has been agreed. It is appropriate to re-allocate for residential development without modification.

Site of former Earl of Leicester Public House, 238 Dereham Road, Norwich (R33)

203. This small vacant brownfield site is allocated for 10 homes. It was previously allocated and granted planning permission. It is expected to come forward in this plan period. It is appropriate to re-allocate for residential development without modification.

Land at Lower Clarence Road (CC13), Ipswich Road Community Hub (R2) and 153 Ber Street (CC2)

204. These three sites are no longer available for development. Consequently, the allocations are not justified and should be deleted. **MM38**, **MM46** and **MM53** achieve this.

The Urban Fringe

Colney Hall, Watton Road, Colney (GNLP0253)

205. The allocation is for a scheme of specialist housing and for research/healthcare uses. Progress has been made with the drawing up of a planning application and the evidence indicates that the site will be delivered in the Plan period. The allocation is sound, but the Policy wording needs to be modified to clarify when a masterplan would be required, that landscape and archaeological assessments will be required given the historic and heritage value of the Hall and gardens, and to address the soundness issues identified above. MM72 makes these changes.

Land north of the A11, Cringleford (GNLP0307/GNLP0327)

- 206. This strategic allocation is part of a wider area of land identified for development in the Cringleford Neighbourhood Plan (2014). Planning permission has been granted for 650 dwellings on the north eastern part of the site. However, the south western part of the site did not benefit from planning permission at the time of the hearings. The proposed allocation and policy assume that this south western area will deliver an additional 410 dwellings, which would result in a total site capacity of 1,060 dwellings. Whilst Policy GNLP0307/GNLP0327 refers to 1,710 homes, that is an error and includes completions on neighbouring sites.
- 207. The assumed 410 dwellings on the south western part of the site represent a significant uplift on the numbers given in the Cringleford Neighbourhood Plan. However, that is due to higher densities being achieved on the north eastern part of the site, and on neighbouring sites. Moreover, the Neighbourhood Plan was made around 10 years ago before the detailed site layouts were known. Given the size of the remaining area of the site, an uplift of 410 dwellings

assumes an appropriate density for this location. In this regard, the Highway Authority has not raised any objection to this uplift on highways or network capacity grounds. In any case, the policy wording requires that a Transport Assessment accompany any future application to confirm that the proposed improvements to the A47 Thickthorn Interchange can accommodate this uplift. This will ensure that the highways implications of any detailed proposal are fully assessed.

208. At the hearings, views were expressed that the assumed number of dwellings for this site should be expressed either as a cap or as a minimum. However, we consider the Partnership's approach to be justified and sufficiently flexible to allow the precise number of dwellings to be determined at application stage, in light of a detailed scheme and supporting technical information. The site is appropriate to allocate for residential development, including for the number of dwellings envisaged. However, modifications to the policy wording are necessary to correct factual errors, remove reference to a bus route through the site, and to clarify that a landscape buffer should be provided outside of the settlement limit. These are addressed in **MM78**.

Land east of Cator Road and north of Hall Lane, Drayton (DRA1)

209. This site was previously allocated in the Broadland Site Allocations DPD (2016) and benefits from planning permission for housing development. It is currently under construction and is suitable to re-allocate for residential development, subject to modifications to the policy wording which are necessary to resolve the soundness issues identified above. These are addressed in **MM80**.

Land south and east of Easton (EAS 1)

210. This site was allocated in the South Norfolk Site Specific Allocations & Policies Document (2015) and benefits from planning permission for residential development. The site is under the control of a housebuilder, reserved matters approvals are in place on parts of the site, and areas are currently under construction. Based on the submitted evidence, the delivery assumptions appear to be realistic. The allocation of this site is sound in principle, subject to modifications to the policy wording to reduce its capacity to 962, as part of the site now has permission for other uses, and to address the soundness issues identified above. These are addressed in MM81.

Land at Hospital Grounds, southwest of Drayton Road, Hellesdon (HEL1)

211. The allocation of this site for housing and employment uses is sound in principle, subject to modifications to the policy wording which are necessary to address the soundness issues identified above. **MM82** makes these changes.

Land at the Royal Norwich Golf Club, either side of Drayton High Road, Hellesdon (HEL2)

212. This site was allocated in the Broadland Site Allocations DPD (2016) and benefits from outline planning permission for residential development. The site is under the control of a housebuilder, reserved matters approvals are in place on parts of the site, and areas are currently under construction. Based on the submitted evidence, the delivery assumptions appear to be realistic. The site is appropriate to allocate for residential development, subject to modifications to the policy wording which are necessary to resolve the soundness issues identified above. These are addressed in **MM83**.

Land to the west of Green Lane West, Rackheath (GNLP0172)

213. The site now has planning consent and the allocation is sound in principle, subject to modifications to the policy wording which are necessary to address the soundness issues identified above. **MM85** makes these changes.

Land at Heathwood Gospel Hall, Green Lane West, Rackheath (GNLP0351)

214. This is a small brownfield site within the village. Its allocation is sound in principle, subject to modifications to the policy wording which are necessary to address the soundness issues identified above. **MM86** addresses these.

Land off Blue Boar Lane/Salhouse Road, White House Farm, Sprowston (GNLP0132)

- 215. This is a large allocation close to an area of recently developed housing on the fringe of the city within the Growth Triangle. New housing lies to the west and south of the site.
- 216. The allocation of the site is sound in principle. The Policy requires provision to be made for supporting infrastructure, including the potential for a new secondary school or a new primary school. It is not known at this stage whether the secondary school will be needed and so to be effective and justified, the policy needs to be amended to refer to either option and the resulting land use requirements. Based on the evidence submitted to us during the examination, it is still appropriate to refer to the option of the school in the policy, even though some of the delivery timetable and expectations may have altered since the submission of the Plan. The policy enables a flexible approach and the triggers provide for various options. The wording is justified and effective.

- 217. The expected delivery on the site needs to be reduced given updated evidence from the site developer/promoter. This leads to a reduction of 660 homes being delivered on this site in the Plan period.
- 218. MM87 addresses these issues.

Land between Fir Covert Road and Reepham Road, Taverham (GNLP0337R)

219. This is a large urban extension that would sit between the A1270 and the northern edge of Taverham. The site is well contained by major roads and the existing built-up area and it represents a logical extension to the settlement. There are no over-riding constraints that would prevent the development of the site, and it would be capable of providing a range of services and facilities onsite, including a local centre, open space, and land for a new primary school and medical centre. It would also benefit from facilities and public transport connections in the existing settlement. This is an appropriate site for housing development, albeit modifications to the policy wording are necessary for clarity, to address the soundness issues identified above, and to provide appropriate guidance in relation to the proposed local centre. **MM88** addresses these points.

Land off Beech Avenue, Taverham (GNLP0159R)

220. The principle of the allocation is sound. The site is suitable for housing and there are no constraints to prevent it coming forward. However, it emerged during the examination that a planning application for a slightly large area of land had been submitted and that the Partnership were considering it favourably. Broadland District Council Planning Committee has subsequently resolved to grant permission for the development. In light of this, it is justified that the site area should be enlarged to reflect the planning application boundary and the number of houses expected on it is increased from 12 to 25. The policy should therefore be modified accordingly. **MM89** addresses these points.

Land on White Horse Lane and to the rear of Charolais Close & Devon Way (TROW 1)

221. The site benefits from full planning permission for residential development and is currently under construction. It is appropriate to allocate for residential development, subject to modifications to the policy wording to remove a requirement to provide a masterplan, which is unnecessary given that the entire site now has planning permission and much of it has already been built out. This is remedied in **MM90**.

Main Towns

Land south of Burgh Road and west of the A140, Aylsham (GNLP0311, 0595 and 2060)

- 222. This is an allocation on the edge of Aylsham between the existing built up area of the town and the A140. It is currently farmland. It is open in character but has well defined boundaries. It and the nearby site off Norwich Road are the two Plan allocations for the town.
- 223. The policy for the site looks to secure a number of infrastructure related requirements including land for a new primary school. The Town Council is concerned about the impact that the development would have on the town's infrastructure capacity, highway network and environment but there is no demonstrable evidence that the allocation is not justified.
- 224. The allocation is sound subject to modifications to the policy wording which are necessary to address the soundness issues identified above. **MM91** addresses these points.

Land at Norwich Road, Aylsham (GNLP0596R)

- 225. This is another site between the town and the A140. It is of a similar size to the Burgh Road site. The Town Council is concerned about the impact that the development would have on the town's infrastructure capacity, highway network and environment but there is no demonstrable evidence that the allocation is not justified. It is soundly based in principle.
- 226. For effectiveness, it is necessary to modify the policy wording to require the phasing plan to be submitted with or in advance of the first permission, and to modify the specified pedestrian and cycle access locations based on more recent transport evidence. These, and other modifications necessary to address the soundness issues identified above, are covered in **MM92**.

Land at Frontier Agriculture Ltd, Sandy Lane, Diss (GNLP0102)

227. This site is currently occupied by industrial uses that would need to be relocated. We consider that the site is not likely to be available as early as the Partnership and the site promoters are expecting but that it will be delivered in the Plan period. It is in an accessible location within the town, situated adjacent to the railway station. It is a sound allocation in principle, subject to modifications to the policy wording which are necessary to address the soundness issues identified above. **MM93** rectifies this.

Land south of Spirketts Lane, Harleston (GNLP2108)

228. This site lies between the built-up area of Harleston and the A143. It is well connected to the town. The allocation of the site is sound in principle, subject to modifications to the policy wording which are necessary to address the soundness issues identified above. **MM94** addresses this.

Land at Spirketts Lane, Harleston (HAR 4)

229. This site was allocated in the South Norfolk Site Specific Allocations & Policies Document (2015) and the principle of development has been established. It lies to the north of allocation GNLP2108. Proposals to bring it forward for development are now being progressed by the landowner. It is sound, subject to a modification for effectiveness to remove the reference to more homes being accommodated subject to an acceptable design and layout. This reference is not necessary. **MM95** addresses this.

Land off Station Hill, Harleston (HAR 5)

230. This site was allocated in the South Norfolk Site Specific Allocations & Policies Document (2015) and the principle of development is therefore established. The evidence indicates that it is likely to come forward in this plan period. The allocation of the site is sound in principle, subject to modifications to the policy wording which are necessary to address the soundness issues identified above.

MM96 addresses this matter.

Land at Briar Farm, Harleston (GNLP2136)

231. This is an allocation on the edge of Harleston between the built up area and the A143. It is a logical and well defined extension to the settlement that is likely to deliver in the Plan period. The allocation is sound without modification.

Land at Johnson's Farm, Wymondham (GNLP0354R)

232. The site is an extension to the existing built up area on the south western side of Wymondham. Its allocation is sound in principle. The policy wording needs to be modified for effectiveness to make it clear that a masterplan and transport assessment must be submitted in advance of or with the first planning application, and to ensure that a pedestrian/cycle access point at Preston Avenue will be required. **MM101** makes these changes.

Land at Tuttles Lane, Wymondham (GNLP3013)

233. This is a reasonably small site on the northern side of the town. It is self-contained and can be easily accessed from Tuttles Lane. The allocation is sound in principle, subject to modifications which are necessary to make it clear that an ecological assessment must be submitted, given the potential need for mitigation along the River Tiffey and its tributaries. **MM102** addresses this.

Key Service Centres

Land west of Acle (GNLP0378R/GNLP2139R)

- 234. This is a relatively large greenfield extension to the west of the existing settlement and adjacent to a smaller allocation (ACL1) that is currently under construction. The site would be accessible to existing services, facilities, and public transport connections in Acle and would be capable of providing new areas of open space. The development of this site would allow for a new link road to be constructed between Norwich Road and South Walsham Road through the site that would bypass the centre of Acle, which currently experiences significant congestion. This is a unique benefit of the scheme. There is also no detailed evidence before us to indicate that such a requirement would make the scheme unviable or to substantiate a purported cost of £3 million. Whilst the site is subject to potential reservoir flooding in the event of a breach, the Strategic Flood Risk Assessment states that this risk is "relatively low", due to the standard of inspection and maintenance required under the Reservoir Act 1975. It also states that this risk is less than either river or surface water flood risk. Moreover, mitigation measures could be secured at application stage.
- 235. Separately, Policy GNLP0378R/GNLP2139R requires that development address the proximity of the site to the Broads, and a further specific reference to its dark skies is therefore unnecessary. In addition, the presence of a water main within the site boundary is a matter that is capable of being dealt with at application stage. This is an appropriate site for housing development, albeit modifications to the policy wording are necessary for clarity, to ensure the link road is provided across the land ownership boundary, and to address the soundness issues identified above. These are remedied in **MM103**.

Land to the north of Norwich Road, Acle (ACL1)

236. This site benefits from planning permission for residential development, is currently under construction, and a significant number of dwellings have already been completed. The site is suitable to allocate for residential development without modification.

Land south of Acle Station, between Reedham Road and New Reedham Road, Acle (ACL2)

237. This site benefits from planning permission for residential development and is currently under construction. The site is suitable to allocate for residential development, subject to modifications to the policy wording that are necessary for effectiveness to clarify which highway improvements are required. This is remedied in **MM104**.

Land adjacent to Norwich Camping & Leisure, off Yarmouth Road, Blofield (GNLP2161)

238. This is a small brownfield site within the existing urban area that is in walking distance of existing services, facilities, and public transport connections in Blofield. It is not subject to any over-riding constraints and is appropriate to allocate for housing development. However, modifications to the policy wording are necessary for clarity and effectiveness, and to remove the requirement to provide "possible alterations of former trunk road" as this is vague and disproportionate given the number of dwellings proposed. These are remedied in MM106.

Land to the south of A47 and north of Yarmouth Road, Blofield (BLO1)

239. This site benefits from planning permission for residential development, is currently under construction, and a significant number of dwellings have already been completed. The site is appropriate to allocate for residential development, subject to modifications to the policy wording to correct factual errors and to address the soundness issues identified above. These are remedied in **MM107**.

Land north of Hethersett (HET 1)

240. This site was allocated in the South Norfolk Site Specific Allocations & Policies Document (2015) and benefits from outline planning permission for residential development. It is under the control of a housebuilder, reserved matters approvals are in place on much of the site, and significant areas have been developed out. The allocation also assumes an uplift of 200 dwellings over and above the capacity set out in the outline permission. This is due to the site having been developed to a higher density than originally envisaged, and the proposed uplift is supported by the developer. Based on the submitted evidence, the uplift and the site delivery assumptions appear to be realistic. The site is appropriate to allocate for residential development, although several modifications to the policy wording are necessary. These include the deletion of a requirement to comprehensively masterplan the site, which is unnecessary given much of it has reserved matters consents in place and large areas are now developed. Moreover, modifications are required to clarify that the policy

applies to all undeveloped parts of the site and not just the 200 dwelling uplift, and to remedy other soundness issues. These are addressed in **MM110**.

Land north of Grove Road, Hethersett (HET 2)

- 241. This site was allocated in the South Norfolk Site Specific Allocations & Policies Document (2015) for extra care housing. It sits immediately adjacent to allocated site HET1 and the principle of development has been established. It will complement the development of that site.
- 242. The delivery of this site is dependent upon progress of the HET1 site to secure access through to it. Nevertheless, the evidence indicates that it is likely to come forward in the Plan period. A modification is required for effectiveness to remove an erroneous reference to the JSC in the Policy and to clarify some site-specific requirements. **MM111** addresses these issues.

Land north of Springfield Way and west of Dereham Road, Hingham (GNLP0503)

243. The site owner has requested that this allocation be deleted from the Local Plan, as they do not intend to release it for development. Accordingly, there is not a reasonable prospect that it will be available during the Plan period, and it is therefore not a sound allocation. This is remedied by **MM112** which deletes the allocation and its supporting policy.

Land south of Norwich Road, Hingham (GNLP0520)

- 244. The site consists of open agricultural land on the south eastern edge of Hingham. It is in easy walking distance of a nearby primary school, convenience store and bus stops, and a pedestrian route via Granary Way would connect the site to the footpath along Norwich Road. In this regard, Granary Way is a lightly trafficked cul-de-sac and the use of this shared surface route would not raise safety concerns. The walking route to Hingham centre would be more convoluted and would include narrow sections of footway and several crossings of Norwich Road. Whilst this may deter some trips to the centre, there would be a direct bus service, and the site would still have other services and facilities in easy walking distance. A vehicular access to the site is capable of being taken from Norwich Road without removing protected trees, which is accepted by the Highway Authority. The precise location of the pedestrian refuge would be determined at application stage.
- 245. The northwest corner of the site is subject to surface water flood risk, comprising a flow path that runs from the Industrial estate to the north, through the site, and on to land to the south west. However, only a relatively small proportion of the site itself is subject to this flood risk. Moreover, the land promoter asserts that its mitigation scheme would be capable of reducing the

existing level of flood risk experienced by land and properties to the south west. In this regard, we consider that the area of land subject to flood risk should remain within the allocation so that this mitigation can be required by the site-specific policy. The policy wording needs to be modified to require that the part of the site subject to surface water flood risk should not be built on, in accordance with the Sequential Test. These matters, and others relating to clarity and effectiveness, are addressed in **MM113**. Separately, a drainage scheme ensuring that there is no increase in run-off from the site is capable of being secured at application stage.

- 246. The Grade I listed St Andrews Church is located in the centre of Hingham and its tower is visible in longer views from a number of directions. In this regard, views of the tower are currently available from along parts of Norwich Road as it approaches and then as it enters Hingham. However, longer views of the church from along Norwich Road (outside of Hingham) are unlikely to be significantly affected by the allocation given the height of the tower, the topography of the area, and the likely height of any development. Views of the church as the road enters Hingham are fleeting and available predominantly to motorists, as there are no pedestrian footpaths in this location. Whilst the allocation would be visible in longer views of the church tower from along parts of Seamere Road, these views are relatively distant in nature, and boundary planting could be used to soften any impact. In our view, any effect on the setting of the St Andrews Church is capable of being dealt with at application stage. The site is also some distance from the listed buildings to the south and there would be no impact on their setting. We further note that Historic England has not objected to the allocation on these grounds.
- 247. The proposed allocation is opposite to an industrial estate that accommodates some B2 uses. However, it is located on the far side of Norwich Road, and there is scope to provide a further buffer within the site if that is considered necessary. In this regard, the assumed capacity of 80 dwellings would allow for significant areas of the site to be occupied by open space, planting, and flood risk mitigation. Moreover, a number of existing properties back directly onto the industrial estate, and there is no evidence before the Examination that this has resulted in an unacceptable level of noise or disturbance.
- 248. There would be a small loss of countryside associated with the allocation. However, the site comprises a relatively flat agricultural field that is bounded on 2 sides by the existing built up area. It is well related to the existing settlement and most views of it from the surrounding area are seen against the backdrop of existing townscape. Accordingly, the site does not comprise a 'valued landscape' and any harm to the wider landscape would be minor. Separately, whilst the site is around a kilometre from the Sea Mere SSSI, that is a matter which is capable of being dealt with at application stage.

Land to the east of Beccles Road, Loddon (GNLP0312)

249. This site comprises open land on the eastern edge of Loddon. It is well related to the existing settlement and is contained by a band of trees along its eastern edge. It is also accessible to existing services, facilities, and public transport connections in Loddon, and is not subject to any over-riding constraints that would prevent it from being developed. The allocation is sound in principle, subject to modifications to the policy wording that are necessary to address the soundness issues identified above. These are addressed in **MM115**.

Land off Langley Road, Chedgrave (GNLP0463R)

250. This site comprises open agricultural land on the northern edge of Chedgrave. It is reasonably well related to the existing settlement and is accessible to services, facilities, and public transport connections in Chedgrave. Whilst the site is raised above the existing properties to the south, the assumed capacity is low and would allow for landscaping and open space to be provided to manage this transition in levels. Any landscape harm would be localised and could be mitigated by landscaping and boundary planting. The site is not subject to any over-riding constraints and is appropriate to allocate for housing development. However, modifications to the policy wording are necessary to clarify the access requirements and for effectiveness, which are addressed in MM116.

Land off Broomhill Lane, Reepham (REP1)

- 251. This site was allocated in the Broadland Site Allocations DPD (2016) and a planning application has recently been submitted for the site. Discussions in relation to that application have led to an alternative solution with regard to the proposed sports hall which is now to be located off site. The evidence presented to us at the examination from the Partnership and the promoter was that this off-site solution was the option now being pursued. In the light of this, it is not justified to require a sports hall to be provided on site. Accordingly, modifications are necessary to remove this requirement, and to address the soundness issues identified above. **MM119** makes these changes.
- 252. It is appropriate that the policy expectation remains at approximately 100 dwellings even though this figure may not necessarily be consistent with the planning application before the Council. In this regard, the figure in the policy is not a cap. There is also no compelling evidence to adjust the site boundary.

Land at former station yard, Station Road, Reepham (REP2)

253. This site is located within the settlement boundary and benefits from planning permission for a care home, assisted flats, and bungalows. It is suitable to allocate for residential development without modification.

Village Clusters

Land east of Woodbastwick Road, Blofield Heath (Policy GNLP1048R)

254. The site comprises open land on the edge of the settlement that is surrounded by existing built development on 3 sides. It is in walking distance of services, facilities, and public transport connections in the village. The site is not subject to any over-riding constraints and is appropriate to allocate for housing development. However, a modification to the policy wording is necessary to provide clarity regarding tree and hedgerow reprovision, as some removal is likely to be required to accommodate a new access and footway. Further modifications are necessary to require appropriate ecological surveys for any protected species that may be present, and to address the soundness issues identified above. These are addressed in **MM120**.

Land to the north of Blofield Corner, Blofield Heath (BLO5)

255. This site is well related to the existing settlement and benefits from planning permission for housing development. It is suitable to allocate for residential development without modification.

Land east of Aylsham Road, Buxton with Lamas (GNLP0297)

256. This is a relatively small open site on the northern edge of the village. It is not subject to any over-riding constraints and is appropriate to allocate for housing development. However, modifications to the policy wording are necessary to clarify imprecise requirements relating to the 30 mph speed limit area, noise and vibration arising from the railway line, and the loss of any trees and hedgerows at the proposed access point. A further modification requiring the provision of boundary landscaping is necessary to provide an appropriate edge to the settlement. These are remedied in **MM121**.

Land east of Lion Road, Buxton (BUX1)

257. This site was allocated in the Broadland Site Allocations DPD (2016) but has not yet come forward. There is a reasonable prospect that it will come forward for approximately 20 homes in the Plan period. Its allocation is justified without modification.

Land east of Gayford Road, Cawston (GNLP0293 and CAW2)

258. Site CAW2 was previously allocated for development in the Broadland Site Allocations DPD (2016), whereas site GNLP0293 is proposed as an extension to it. Together, these adjoining sites effectively form a single allocation, and they

are in the same ownership. There are no over-riding constraints that would prevent the development of the site, and it is in walking distance of services, facilities, and public transport connections in the village, including a primary school and a small convenience store. It is an appropriate site to allocate for housing development. However, it is confusing for these adjoining sites to have separate policies. Accordingly, MM122 and MM123 delete Policies GNLP0293 and CAW2 and combine the sites to form a single allocation. This is subject to a new policy with modified wording that incorporates changes that are necessary to address the soundness issues identified above. This is set out in MM124.

Land at Rectory Road, Coltishall (COL1 and GNLP2019)

259. Site COL1 was previously allocated for development in the Broadland Site Allocations DPD (2016), whereas site GNLP2019 is proposed as an extension to it. Together, these adjoining sites effectively form a single allocation. The Highway Authority does not object to the site on highway safety or access grounds, and this matter has been considered in detail during the assessment of recent planning permissions on COL1. There are no other over-riding constraints that would prevent the development of the site, and it is in walking distance of services, facilities, and public transport connections in the village, including a primary school and a convenience store. It is an appropriate site to allocate for housing development in our view. However, it is confusing for this site to be subject to 2 separate policies. Accordingly, MM125 and MM126 delete Policies GNLP2019 and COL1 and combine these sites to form a single allocation. This is subject to a new policy with modified wording that clarifies which highway improvements are required and addresses the soundness issues identified above. This is set out in MM127.

Land at Jordans Scrapyard, Coltishall (COL2)

260. The site was allocated in the Broadland Site Allocations DPD (2016) and there is an expectation that it will come forward for housing in this plan period. Its allocation is justified, subject to modifications that are necessary to address the soundness issues identified above. **MM128** makes these changes.

Land west of Foundry Close, Foulsham (GNLP0605)

261. This site is an open piece of land on the western edge of Foulsham that adjoins the existing settlement to both the south and east. It is in walking distance of services and facilities in the village, including a primary school and a small convenience store. Whilst it would be accessed via relatively narrow estate roads, it would generate only a modest level of traffic given the number of dwellings that are envisaged. In our view, the access route would be of adequate width for a scheme of this size. Moreover, the footways are clearly demarcated despite being the same height as the carriageway, and are set

within a low speed, low traffic, environment. This does not raise significant highway safety issues, and it is noted that the Highway Authority has not raised any concerns in this regard. Similarly, the low level of traffic generated by the scheme would not place any significant additional pressure on High Street.

262. Any loss of hedgerow to create an access would be small-scale and could be compensated for by new planting within the site. The presence of a ransom strip across the site access is noted but given this is owned by a housing association rather than a householder, it is unlikely to prevent development from taking place. Furthermore, given the limited number of pupils that would be generated by an allocation of this size, it would be highly unlikely to necessitate an expansion of the school. Whilst planning permission has recently been granted for housing development elsewhere in the village, that does not make the allocation unsound given the requirement for housing across the Plan area. In our view, the site is appropriate to allocate for housing development subject to modifications to the policy wording which are necessary for clarity and to address the soundness issues identified above. This is addressed in **MM129**.

South of Bowlers Close, Freethorpe (GNLP2034)

263. This is a relatively small site that is well-contained by existing built development and a band of trees along its southern boundary. It is not subject to any over-riding constraints and is appropriate to allocate for housing development. However, modifications to the policy wording are necessary in relation to the boundary trees for clarity and effectiveness. Other modifications are necessary to address the soundness issues identified above. These are remedied in **MM131**.

Land north of Palmer's Lane, Freethorpe (FRE1)

264. This site benefits from planning permission for housing and has now largely been completed. It is suitable to allocate for residential development, subject to modifications to the policy wording which are necessary to address the soundness issues identified above. These are addressed in **MM132**.

Land at Bridge Farm Field, St Faiths Close, Great Witchingham (GNLP0608R)

265. This is a relatively small greenfield site that adjoins the existing settlement to both the south and west. Whilst it is near to a County Wildlife Site, the County Council's Natural Environment Team have advised that this would not preclude development and that it is unnecessary to require a buffer to be provided within the site. There are no other over-riding constraints that would prevent the development of the site, and it is appropriate to allocate for housing development. However, detailed modifications to the policy wording are necessary for clarity and to address the soundness issues identified above, as

set out at **MM133**. Separately, whilst the site has been promoted to the GNLP by the landowner, its delivery timescales are unclear. Accordingly, the site is not included within the assumed 5 year supply.

Dog Lane, Horsford (GNLP0264)

266. This is a brownfield site within the existing built-up area. The north western part of the allocation (accounting for around 25% of the site area) is in Flood Zone 2 and it is necessary to modify the boundary to remove this land, in accordance with national policy. The requirement to maintain a 20-metre buffer between the watercourse and proposed garden areas will also reduce the net developable area. These matters necessitate a reduction in the assumed capacity to 30 dwellings. These, and other modifications that are necessary to address the soundness issues identified above, are addressed in **MM134**.

Land to the west of West Lane, Horsham St Faith (GNLP0125R)

267. The site forms part of an agricultural field on the edge of the historic village of Horsham St Faith. Whilst it is close to several designated heritage assets, including the Grade I listed Church of St Mary and St Andrew, a scheduled monument, and the Horsham St Faith Conservation Area, the site is capable of being developed without harming the settings of these assets. In this regard, it is not subject to any over-riding constraints and is appropriate to allocate for housing development. However, modifications to the policy wording are necessary to ensure that nearby heritage assets are protected in line with national policy. The proposed requirement for 2 site accesses to be provided was also acknowledged to be unnecessary by the Highway Authority in the hearing sessions and so is deleted. A further modification relating to the provision of frontage footways is also necessary given that existing hedgerows may prevent a frontage footway, subject to further design work. Other detailed modifications are necessary for clarity and to address the soundness issues identified above. These matters are addressed in MM135. Separately, it is asserted that other developments have recently come forward in the village, however, that does not in itself make the allocation unsound given the requirement for housing across the Plan area.

Land east of Manor Road, Newton St Faith (HNF1)

268. The site benefits from planning permission for housing and is currently under construction. The site is suitable to allocate for residential development, subject to modifications to the policy wording that are necessary to clarify the highway improvements required, and to remove an unjustified reference to onsite play provision which does not feature in the planning permission. These are addressed in **MM136**.

West of Blofield Road, Lingwood (GNLP0380)

269. This site comprises open agricultural land on the edge of Lingwood. It is well related to the existing built-up area and adjoins it to both the south and east. An appropriate access can be achieved and it is noted that the Highway Authority is supportive of the allocation. It is not subject to any over-riding constraints and the allocation is sound in principle. However, modifications to the policy wording are necessary for clarity, to ensure compensatory planting for any loss of trees, and to specify the highway measures that are required. These are addressed in **MM139**.

East of Station Road, Lingwood (GNLP4016)

270. The site consists of open land on the eastern edge of Lingwood that is near to both a primary school and a train station. It is not subject to any over-riding constraints and the allocation is sound in principle. However, modifications to the policy wording are necessary for clarity and to ensure compensatory planting for any loss of trees. These are addressed in **MM140**.

Land south of Le Neve Road, Marsham (GNLP2143)

271. This site is located on the southern edge of Marsham in close proximity to the Grade I listed All Saints Church. The surrounding landscape is relatively flat and the church tower is a prominent feature in longer views from the public footpaths to the west and south west, and from Allison Street to the south. At present, most of the properties to the west of the church are bungalows that are set down in the landscape, and the village edge follows a clearly defined line that sweeps away from the church to the north west. In contrast, the proposed allocation would be on higher ground and would jut out prominently into the open setting of the church. In this regard, development of this site would introduce a discordant, elevated peninsula of modern development that would interrupt important views of the church and its tower from the west, and visually compete with it when viewed from the south or southwest. There would be a harmful effect on several existing views of the church, including those out from the churchyard itself, that would negatively affect how the building is experienced. There are no obvious design solutions that could adequately mitigate this harm, and even a smaller allocation would still result in significant negative effects. Whilst the level of harm would be 'less than substantial', the public benefits including the provision of new market and/or affordable housing and the provision of expansion land for the adjoining graveyard, would not outweigh the harm. In our view, this allocation is clearly unsound. This is remedied by MM141 which deletes the allocation and its supporting policy.

Land to east of Station Road, Reedham (GNLP1001)

272. This site adjoins existing housing on 3 sides and has only limited visibility from Station Road. It is near to a train station and is accessible to other services and facilities in the village. Whilst walking routes to the primary school would be along roads with no dedicated footway, these are mostly quiet residential streets with limited traffic. The site is not subject to any over-riding constraints and is appropriate to allocate for housing development. However, a modification is required to delete part 2 of the policy, which is repetitive of part 5. It is also necessary to delete unduly prescriptive design requirements, which do not appear to acknowledge the adjoining new build estate to the west. These matters are remedied in MM142. Separately, the policy wording already requires that development address the proximity of the site to the Broads, and so a further specific reference to its dark skies is unnecessary.

Mill Road, Reedham (GNLP3003)

273. Policy GNLP3003 states that vehicular access to this site should be via a route onto Mill Road. However, during the hearings it emerged that areas of the front gardens on either side of this route would be required to provide adequate visibility splays. In this regard, no agreement has been reached with either landowner and one has refused to engage in discussions. Other potential access solutions would unacceptably narrow Mill Road and are opposed by the Highway Authority. Any potential route via Holly Farm Road would also be highly constrained given its narrow width, poor visibility at the junction with Mill Road, and conflict with the pedestrian access to the school. There are no obvious design solutions that could overcome these constraints. Moreover, any pedestrian route adjacent to the railway bridge parapet would have very poor visibility to oncoming traffic over the bridge. Accordingly, a safe and suitable access to this site is not achievable and it is therefore not a sound allocation for development. This is remedied by **MM143** which deletes the allocation and its supporting policy.

Land adjoining Norwich Road, Salhouse (GNLP0188)

274. This is a small site on the edge of Salhouse that is well-related to the existing village and its facilities. The site is not subject to any flood risk constraints and the Lead Local Flood Authority did not object to its allocation. Whilst the development of the site would result in the loss of open views from the properties opposite, a change of view from a private window is not in itself regarded as a planning consideration. There are no over-riding constraints that would prevent the development of the site, and it is appropriate to allocate for housing development. The site lies some distance from the conservation area boundary and it does not need to be referenced in the policy. However,

modifications to the policy wording are necessary for clarity and to remove unduly prescriptive design stipulations, which are addressed in **MM144**.

Land north of Chamery Hall Lane and rear of Burlingham Road/St Marys Close, South Walsham (SWA1 and GNLP0382)

- 275. Site SWA1 was previously allocated for development in the Broadland Site Allocations DPD (2016) and site GNLP0382 is proposed as an extension to it. Together, these adjoining sites effectively form a single allocation, and they are in the same ownership. The Highway Authority objects to any access from Chamery Hall Lane, and the availability of appropriate visibility splays is uncertain in this regard. There is also an existing layby and field access immediately to the west which is likely to impair visibility from any such access. In these circumstances, the policy requirement that access be taken from Burlingham Road is justified.
- 276. It is confusing for these adjoining sites to have separate policies. Accordingly, MM145 and MM146 delete Policies GNLP0382 and SWA1 and combine these sites to form a single allocation. This is subject to a new policy with modified wording which clarifies that compensatory provision for the loss of recreational space is required, and to address the soundness issues identified above. This is set out in MM147.

Employment Allocations

Land known as 'Site 4', Norwich Airport (GNLP1061R)

277. This is a large site within the operational boundary of Norwich International Airport. It is identified as a strategic allocation to provide aviation related uses, and given its size and location, it is appropriate to allocate for that purpose. However, modifications to the policy wording are necessary for effectiveness to correct the site area, to clarify the uses that will be permitted, and to allow a proportion of non-aviation uses consistent with a recent planning permission and the Norwich Airport Masterplan. A modification requiring a design concept masterplan to be submitted is also necessary to ensure that the site is appropriately planned, landscaped, and appropriate infrastructure provided. Further modifications are required to ensure that the site is accessible by modes of transport other than the private car, and to address other soundness issues. These are addressed in MM33.

Land at The Neatmarket, Hall Road (R1)

278. This brownfield site was previously allocated for development in the Norwich Site Allocations and Site Specific Policies Local Plan (2014). It is located within

an established employment area and is appropriate to re-allocate for this purpose. However, part of the site has now been developed for a car showroom, and a modification to the site area is necessary to reflect this. Further modifications to the policy wording are also necessary to clarify that contributions will be required for offsite pedestrian improvements, and to address the soundness issues identified above. These are addressed in **MM52**.

Land at Holt Road, Norwich (R30)

279. The site is located between the edge of an existing commercial area and the A140. It benefits from planning permission for employment development and is appropriate to allocate for those purposes. However, modifications to the policy wording are necessary to clarify the relationship of any development to airport safeguarding measures and to address other soundness issues. These are addressed in MM62. Whilst the representation received at MM stage is noted, the site boundary has not been modified during the course of this examination.

Land adjacent to Norwich Research Park, Colney (Policy COL1/ GNLP0331BR & GNLP0331CR)

280. Site COL1 was previously allocated for development in the South Norfolk Site Specific Allocations & Policies Document (2015), whereas sites GNLP0331BR and GNLP0331CR are proposed as extensions to it. Together, these adjoining sites effectively form a single allocation. Much of the site has planning permission, and part of the COL1 site has been developed out. The site is clearly appropriate to allocate for employment purposes. However, it is confusing for these adjoining sites to have separate policies. Accordingly, MM67, MM68, and MM69 delete Policies COL1, GNLP0331BR and GNLP0331CR respectively and these sites are combined to form a single allocation. This is subject to a new policy with modified wording to clarify the requirements in relation to highways and master planning, which are necessary given that much of the site already has outline planning permission to which an illustrative masterplan was attached. The new policy is set out at MM70.

Land rear/east of Institute of Food Research, Colney (COL2/GNLP0140C)

281. This is a relatively large site on the edge of an existing commercial area, that was allocated for employment development in the South Norfolk Site Specific Allocations & Policies Document (2015). It is suitable to allocate for those purposes, subject to modifications to the policy wording which are necessary to resolve the soundness issues identified above. These are addressed in **MM71**.

Longwater Employment Area, Costessey (Policy COS3/GNLPSL2008)

282. These sites comprise areas of undeveloped or under-utilised land in the Longwater Employment Area that were previously allocated for development in the South Norfolk Site Specific Allocations & Policies Document (2015). They are located within an established commercial area and are appropriate to allocate for this purpose. However, the site boundaries and site areas need to be modified to remove areas that have been developed out and to reflect other changes since the sites were last allocated. Further modifications to the policy wording are also necessary to clarify which uses will be permitted, and to resolve the soundness issues identified above. These are addressed in **MM74**.

Land west of Ipswich Road, Keswick (KES 2/GNLP0497)

283. This site was previously allocated in the South Norfolk Site Specific Allocations & Policies Document (2015) and planning permission has since been granted for employment development. The site is clearly appropriate to allocate for this purpose. However, modifications to the policy wording are necessary for clarity and to address the soundness issues identified above. These are remedied in **MM79**.

South of Hethel Industrial Estate, Bracon Ash (GNLP 2109)

284. This site is positioned between existing built development and is adjacent to a much larger employment allocation (Ref HETHEL 2) to the west. The site is not subject to any over-riding constraints and is suitable to allocate for employment purposes. However, modifications to the policy wording are necessary to remove reference to the need to provide a masterplan as this is not justified for a site of this size, and to address the soundness issues identified above. This is remedied in **MM99**.

Land north of Spirketts Lane, Harleston (HAR 6)

285. The site was previously allocated for employment purposes in the South Norfolk Site Specific Allocations & Policies Document (2015). Much of the site has been granted planning permission and has now been built out and only a small area remains undeveloped. The site is appropriate to allocate for employment purposes, subject to modifications to the policy wording which are necessary to clarify that only around 0.22 ha of land remains available, and to address the soundness issues identified above. These are addressed in **MM97**.

Land south of Spirketts Lane, Harleston (HAR 7)

286. The site comprises open land between the A143 and an established industrial estate. It was previously allocated for employment development in the South Norfolk Site Specific Allocations & Policies Document (2015), and it remains appropriate to allocate for this purpose. However, modifications to the policy wording are necessary for clarity, to correct factual errors, and to clarify that replacement planting will be required for the loss of any trees that are removed to facilitate access. These are addressed in **MM98**.

Land South and South West of Lotus Cars, Hethel (HETHEL 2)

287. This site is a strategic allocation that adjoins existing advanced engineering premises to both the north and south, including the head office of Lotus Cars. The site provides an opportunity to accommodate advanced engineering and technology-based businesses. It was previously allocated for development in the South Norfolk Site Specific Allocations & Policies Document (2015) and is being actively promoted for development. It remains appropriate to allocate for employment purposes, subject to modifications to the policy wording that are necessary to clarify when the site masterplan is required, and to address the soundness issues identified above. These are remedied in **MM100**.

Land at the former station yard, west of B1140, Acle (ACL3)

288. The site comprises an under-utilised piece of land adjacent to a railway line. It was allocated for employment development in the Broadland Site Allocations DPD (2016) and is appropriate to allocate for this purpose, subject to modifications to the policy wording. These are necessary to delete ineffective requirements that are purely descriptive, and to clarify the circumstances where non-B2 uses will be considered. These are addressed in **MM105**.

Land adjacent to Hingham Industrial Estate at Ironside Way, Hingham (HIN2)

289. The site consists of open land on the edge of Hingham Industrial Estate that is visually well contained by an existing band of trees. I was previously allocated in the South Norfolk Site Specific Allocations & Policies Document (2015). The site is available and is not subject to any over-riding constraint. It is appropriate to allocate for employment purposes, subject to modifications to the policy wording that are necessary to clarify the highways requirements, and to specify that development should avoid areas at risk of surface water flooding (which affects only a very small proportion of the site). These are addressed in **MM114**.

Land adjacent to Loddon Industrial Estate, Little Money Road, Loddon (LOD 3)

290. This site was previously allocated in the South Norfolk Site Specific Allocations & Policies Document (2015) and planning permission has since been granted for employment development. The site is appropriate to allocate for this purpose, subject to modifications to the policy wording which are necessary to address the soundness issues identified above. These are set out in **MM117**.

Ex MOD site, Pine Loke, Poringland (POR3)

291. The site comprises mostly open land to the rear of properties fronting Poringland Road. Two large metal lattice towers are positioned next to the site, and it is adjacent to an equestrian use. It was previously allocated for employment development in the South Norfolk Site Specific Allocations & Policies Document (2015), and it remains appropriate to allocate for that purpose. Given the proximity of sensitive uses, a policy criterion restricting the site to Class E(g) uses only is justified. However, modifications to the policy wording are necessary to address the soundness issues identified above, and these are set out in **MM118**.

Land at Old Railway Yard, Station Road, Foulsham (FOU2)

292. This is a brownfield site close to the edge of Foulsham that was previously allocated for employment development in the Broadland Site Allocations DPD (2016). The site is not subject to any overriding constraint, and is appropriate to allocate for employment purposes, subject to modifications to the policy wording that are necessary for clarity, to address the soundness issues identified above, and to remove an unnecessary criterion that is purely descriptive. These are addressed in **MM130**.

Land east of the A140 and north of Norwich International Airport, Horsham St Faith (HNF2/GNLP0466R)

293. This site is a large strategic allocation in close proximity to the A1270. It was previously allocated in the Broadland Site Allocations DPD (2016), and now benefits from planning permission for employment development. The site is appropriate to allocate for employment purposes, although modifications to the policy wording are necessary to adjust the site area so that it reflects the planning permission boundary and the position of the A1270. A modification specifying that no more than 50% of total floorspace should be within Class E(g)(i), rather than in any one use class, is also necessary as this requirement is intended to limit traffic generation associated with office development only. Further modifications are also necessary to clarify the highway requirements and to ensure that the site masterplan is provided with or in advance of the first application. These are addressed in **MM137**.

Land at Abbey Farm Commercial, Horsham St Faith (SL2007/GNLP4061/HNF3)

294. The site comprises open land to the north and west of the existing commercial park. Part of the site was allocated for employment development in the Broadland Site Allocations DPD (2016), although part of the site represents an extension to the original allocation. The site benefits from a recent planning permission and is suitable to allocate for employment purposes. However, modifications to the policy wording are necessary to reflect the amended site area, clarify the highways requirements, and for effectiveness. These are addressed in MM138.

Brooke Industrial Estate, Brooke (BKE3)

295. This site is an existing industrial estate that was allocated for development in the South Norfolk Site Specific Allocations & Policies Document (2015). It is now mostly developed out and occupied by existing businesses, although there are still areas of undeveloped and under-utilised land. The site remains appropriate to allocate for employment purposes, however, modifications to the supporting text are necessary to clarify that only around 1.2 ha of land remains available, and for clarity in relation to flood risk. These are addressed in **MM148**.

Land at Dunkirk Industrial Estate (west), south of Banningham Road, Aylsham (AYL3)

296. This is an open piece of land within an established industrial estate, that was previously allocated for employment development in the Broadland Site Allocations DPD (2016). It is appropriate for re-allocation for this purpose without modification.

Land at Dunkirk Industrial Estate (east), south of Banningham Road, Aylsham (AYL4)

297. This site was previously allocated in the Broadland Site Allocations DPD (2016) and now benefits from planning permission for employment development, part of which has since been built out. It is appropriate to allocate for these purposes without modification.

Other Site Allocations and Site-specific Policies

Bawburgh and Colney Lakes (BAW2)

298. This site was allocated in the South Norfolk Site Specific Allocations & Policies Document (2015). The principle of the use has therefore previously been established. From the evidence presented to the examination, little progress has

been made in bringing this site forward as a country park and it is currently leased as a fishing lake. Nevertheless, the Partnership is keen to progress the site and there is a reasonable prospect that it could come forward within the Plan period, providing a valuable countryside and recreational resource for existing and future residents, as well as visitors. The allocation is sound in principle subject to modifications to the policy wording for effectiveness. **MM73** makes these changes.

Redevelopment of existing uses within the Costessey Longwater Development Boundary (COS 4)

299. The Longwater Employment Area encompasses a large commercial area that contains retail and employment uses, car showrooms, and other uses. A policy for this area is clearly necessary to control the uses that are permitted. However, modifications to the policy wording are required to clarify the criteria that would apply to the proposed loss of employment or complimentary sui generis uses, including the proposed marketing requirements. A further modification is also necessary to state that B2 and B8 uses will be permitted, which was omitted in error in the submitted version of the Plan. These matters are addressed in MM75.

Royal Norfolk Showground, Costessey (COS5/GNLP2074)

300. The Royal Norfolk Showground is a major visitor attraction and events location within Greater Norwich. Policy COS5/GNLP2074 recognises this and sets out criteria for development within the Showground area. Whilst the policy is clearly necessary, modifications to its wording are necessary to remove inconsistencies, and to clarify the highway requirements and the level of locally produced goods in any anchor food retail unit. These are remedied in **MM77**.

Land northeast of Reepham Road Hellesdon (HEL4/GNLP1019)

301. This is an area of land allocated for recreational open space in the Broadland Site Allocations DPD (2016). The Plan proposes to continue with this allocation. However, the landowner objects and states that the site is not available for the use proposed. There is no convincing evidence that the site can be brought forward for the proposed use in the Plan period. Therefore, despite being previously allocated, the allocation in this Plan is not justified and should be deleted. **MM84** deletes the allocation.

Redevelopment of existing hospital and science park uses within the Colney Development Boundary (COL 3)

302. This policy encompasses the wider employment area, hospital, and science park at Colney. It is a policy that featured in the previous South Norfolk Site Specific Allocations & Policies Document (2015), and it remains necessary to guide development in this area.

Restriction of employment uses at Hethel (HETHEL 1)

303. This policy area incorporates a cluster of advanced engineering and technology-based businesses, including the head office of Lotus Cars and the Hethel Engineering Centre. The policy is necessary in order to protect and encourage the growth of this important cluster of businesses.

Land west of Poppyfields, Hethersett (HET 3)

304. This is an existing allocation for open space in the South Norfolk Site Specific Allocations & Policies Document (2015). Given the development of the strategic allocation to the north of Hethersett, this site's value as open space for the local community will become greater. Its use as informal open space will also help to protect the archaeological interest on the land. The allocation is sound without modification.

Land north of Berryfields, Brundall (BRU2)

305. This site was allocated in the Broadland Site Allocations DPD (2016). However, planning permission has subsequently been granted for housing which has now been built on the site. The allocation therefore cannot be delivered and is not justified. **MM108** deletes the allocation and policy.

Land east of the Memorial Hall, Brundall (BRU3)

306. This site was allocated in the Broadland Site Allocations DPD (2016). However, planning permission has subsequently been granted for housing on this site and the allocation is therefore not justified. **MM109** deletes the allocation and policy.

Costessey Contingency Site (GNLP0581/2043)

307. This site lies on the western edge of Norwich. It is a large site of around 62 hectares. The policy provides for it to come forward as a contingency site for an urban extension including around 800 homes, open space, a local centre and education facilities. The policy sets out a trigger mechanism whereby it could

- come forward. This is based on three consecutive years of completions being more than 15% below target and then a second test that the under-delivery of committed and allocated sites is a result of site-specific constraints.
- 308. The Framework requires planning authorities to review plans within five years following adoption. It is likely that three consecutive Annual Monitoring Reports would not be available until into mid 2026 at the earliest. If there was significant under delivery of housing, the local planning authorities would have to consider the issue as part of the review of the local plan. The second part of the proposed trigger mechanism would require evidence that the under-delivery was as a result of site-specific constraints.
- 309. It is not clear to us how this would work effectively and the processes and approval mechanisms which would have to be followed to confirm the contingency site could come forward. There would then need to be a planning application submitted and it would be likely to be a further few years before the site was delivering homes. At the hearings the Partnership considered it not unreasonable to assume a further two years beyond the three AMR years, before houses could be delivered. The Partnership acknowledged that, as a result, there could be five years of persistent under delivery before a house was built at the contingency site. The Partnership also indicated at the hearings that it had not done any analysis as to whether the Costessey site would actually make any material difference to an overall under delivery position. We are therefore not convinced that the trigger mechanism in the submitted Plan would actually address the issues which it is designed to resolve.
- 310. We have considered the alternative trigger mechanism wording set out by the site promoter in its hearing statement and in its responses to the modification consultation. We do not agree that such wording either could make the Policy effective or justified. Although this Plan is being examined under the September 2023 version of the Framework, planning decisions post adoption would be made having regard to the advice in the revised Framework. The requirement to identify and update annually a supply of specific deliverable sites to provide a minimum of five years worth of housing sites would not apply for five years post adoption. The Housing Delivery Test would also not be a consideration for the local planning authority. We do not consider that it is justified to apply a different approach solely in the case of the contingency site.
- 311. Furthermore, we do not agree that the delay to progress on site delivery in the Plan area as a result of nutrient neutrality issues provides a justification for this policy. In this regard, we have carefully considered the impact of nutrient neutrality on affected sites in our assessment of land supply and the trajectory, and, through a new positively worded policy in the Plan for those sites yet to come forward.

- 312. We also do not agree that the case for a new sixth form college provides a justification for a contingency site allocation. If a school is needed to meet growth arising from housing sites in the Plan, then provision should be made on a site with certainty, not on a site which may only be delivered should completions on housing sites in the Plan area not progress as planned. That would leave the provision of the sixth form college reliant on other housing sites failing to deliver and that cannot be a sound basis for planning.
- 313. The Partnership told us at the hearings that the sixth form facility was not required to meet growth needs arising from the Plan. The site promoter takes a different view. However, the evidence before us is not convincing and it seems that there is a lack of co-ordinated planning between the education authority, the local planning authority and the site owner on this matter.
- 314. We conclude elsewhere in this report that there is a buffer of around 11% across the whole of the Plan area. We consider that this is sufficient to mitigate any slower than expected delivery on some sites and to provide flexibility in the market. We have arrived at that conclusion through a thorough and detailed assessment of each allocation and some of the larger commitments. It is also possible that there would be other options open to the Partnership to help address under-delivery which could be considered as part of a plan review or through decisions on planning applications.
- 315. For the reasons set out above, we consider that there is no convincing case for the site to be allocated as a contingency site, or as the site promoter seeks, a full allocation. The Policy is not justified and not effective and it is necessary to delete it.
- 316. **MM76** and **MM149** are therefore necessary for the Plan to be effective and justified.

Gypsy & Traveller Allocations

Land off Buxton Road, Eastgate, Cawston (Ref GNLP5004R)

317. The site consists of an area of land on the northern side of Buxton Road, within the hamlet of Eastgate. It is located within a cluster of dwellings and is partially screened in longer views by mature trees and planting. Whilst the site was originally proposed for 4 pitches, that assumes an unrealistically high density for a site of this size. In this regard, it is likely to accommodate up to 2 pitches. The proposed access would be some distance from the bend in the road to the west, and sufficient space would be available to accommodate vehicle parking within the site. Accordingly, the allocation would not raise any highway safety issues, and the Highway Authority has not objected to the allocation on these grounds.

Moreover, the site would have reasonable access to services and facilities in Cawston, which is around 1 km away.

318. This site is appropriate to allocate for Gypsy and Traveller accommodation.

MM150 allocates the site and introduces a site-specific policy that is necessary to guide its development and to ensure that the site is occupied by Gypsies and Travellers and their families only.

Land at the Oaks, Reepham Road, Foulsham (GNLP5022)

- 319. This site comprises an extension to the rear of an established Gypsy and Traveller site fronting onto Reepham Road. The proposed extension would have limited visibility in the surrounding area, and the site-specific policy requires that further landscaping and tree planting be undertaken. This would ensure that any impact on the landscape would be limited. Whilst the site is in a rural location, it has reasonable access to services and facilities in Foulsham, which is around 2 km away. Part of the site is subject to surface water flood risk, however, the site-specific policy wording requires that development in this area be avoided. In this regard, there is scope to accommodate 5 additional pitches without developing this area. In addition, the proposed extension of the site would not be of a scale that would dominate the nearest settled community.
- 320. This site is available and is appropriate to allocate for Gypsy and Traveller accommodation. **MM151** allocates the site and introduces a site-specific policy that is necessary to guide its development and to ensure that the site is occupied by Gypsies and Travellers and their families only.

Brick Kiln Road Hevingham (Ref GNLP5027)

- 321. This site comprises an extension to the rear of an existing Gypsy and Traveller site. It is set back from the road and has limited visibility in the surrounding area. A small part of the site is subject to surface water flood risk, however, the site-specific policy requires that development in this area be avoided. In this regard, there is scope to accommodate 5 additional pitches without developing this area. The site would take access from a relatively straight section of Brick Kiln Lane and would generate only a modest amount of traffic. Moreover, the Highway Authority has also not objected to the allocation on safety grounds. In addition, the number of pitches proposed would not be of a scale that would dominate the nearest settled community.
- 322. This site is available and is appropriate to allocate for Gypsy and Traveller accommodation. **MM152** allocates the site and introduces a site-specific policy that is necessary to guide its development and to ensure that the site is occupied by Gypsies and Travellers and their families only.

Land north of Shortthorn Road, Stratton Strawless (GNLP5019)

323. This site comprises an extension to an established Gypsy and Traveller site on Shortthorn Road that would comprise 4 additional pitches. It would not be prominent when viewed from the road and would be seen in the context of the existing Gypsy and Traveller site and other neighbouring development. Whilst the site is adjacent to mature trees and grassland, this has not prevented the development and expansion of the adjoining site. It is around 2 miles from services and facilities in Horsford, which would provide a reasonable level of accessibility. The site is available and is appropriate to allocate for Gypsy and Traveller accommodation. **MM153** allocates the site and introduces a site-specific policy that is necessary to guide its development and to ensure that the site is occupied by Gypsies and Travellers and their families only.

Romany Meadow, The Turnpike, Carleton Rode (GNLP5020)

- 324. This site comprises an extension of 6 pitches to an established Gypsy and Traveller site on The Turnpike. It is in a relatively prominent position next to the B1113, although mature trees and planting along its frontage partially screen the site from the road. The site-specific policy requires that further landscaping and tree planting be provided, and this would ensure that its visual impact would be minimised. Any residual views of the site from the north east would also be seen against the backdrop of the existing site. Whilst the site is in a rural location, it has reasonable accessibility to services and facilities in nearby villages. The scale of the allocation is proportionate to the existing site and its surroundings, and it would not dominate the nearest settled community, either alone or in combination with other sites. Part of the site is subject to surface water flood risk, however, the site-specific policy wording requires that areas subject to flood risk be avoided.
- 325. This site is available and is appropriate to allocate for Gypsy and Traveller accommodation. **MM154** allocates the site and introduces a site-specific policy that is necessary to guide its development and to ensure that the site is occupied by Gypsies and Travellers and their families only.

Land off Upgate Street, Carleton Rode (GNLP5024)

326. This is an existing under-utilised Gypsy and Traveller site, which contains 2 pitches at present. Given its size, there is scope to increase this number to 6 within the existing site boundary. The site is surrounded by mature hedgerows which screen it within the surrounding area, and the impact on the landscape would therefore be limited. Whilst the site is in a rural location, it has reasonable accessibility to services and facilities in nearby villages, including a primary school. There is no indication that the existing point of access has led to any highway safety issues, and the Highway Authority do not object to the

- allocation. The scale of the site is such that it would not dominate the nearest settled community, either alone or in combination with other sites.
- 327. This site is available and is appropriate to allocate for Gypsy and Traveller accommodation. **MM155** allocates the site and introduces a site-specific policy that is necessary to guide its development and to ensure that the site is occupied by Gypsies and Travellers and their families only.

Land east of Station Lane, Ketteringham (GNLP5013)

328. This site is owned by South Norfolk Council and is currently used as a depot for refuse collection vehicles. It is a brownfield site with reasonable access to services and facilities in Hethersett. The Council is seeking to relocate the depot and the site will become available in the medium term. It is appropriate to allocate for Gypsy and Traveller accommodation for around 10 pitches, and based on the available evidence, is likely to come forward in the timescales envisaged. MM156 allocates the site and introduces a site-specific policy that is necessary to guide its development and to ensure that the site is occupied by Gypsies and Travellers and their families only.

Land at Strayground Lane, Wymondham (Ref GNLP5028 A & B)

- 329. This site consists of 2 parts a cleared area of land to the south and a smaller recycling centre to the north. The recycling centre is due to be relocated to an alternative site in 2025, and the larger cleared area has been promoted as an allocation by the landowner. Both would be accessed via Strayground Lane, which is a narrow single-track road that leads onto Whartons Lane, and the junction with the B1172. Whilst this is a narrow route, the proposed Gypsy and Traveller allocation would generate significantly less traffic than the existing recycling centre. Evidence has also been submitted to show how existing passing places could be improved. Moreover, no collisions have been recorded at the junction between Whartons Lane and the B1172 in the last 5 years.
- 330. In these circumstances, we consider that access matters are capable of being dealt with at the planning application stage. The Partnership and site promoter will need to work with the Highway Authority to agree the necessary highway improvements consistent with the requirements of the policy. On the basis of the evidence before us, including the position of the Partnership who have proposed this site following consultation, we consider that the principle of the allocation is justified.
- 331. Given the reduction in traffic that would occur compared to the existing use, the allocation would not result in any harm to the attractiveness of Strayground Lane as a walking route. The site-specific policy also requires that boundary landscaping is installed which would enhance this route compared to the

existing situation. In terms of the proximity of the level crossing to the south, Network Rail have raised no objection to the allocation on this ground. Any pollution or ecological implications of the allocation are also capable of being dealt with at planning application stage.

- 332. This site is appropriate to allocate for Gypsy and Traveller accommodation.

 MM157 allocates the site and introduces a site-specific policy that is necessary to guide its development and to ensure that the site is occupied by Gypsies and Travellers and their families only.
- 333. In terms of delivery timescales, most of the site is currently disused, and the site promoter stated that they are in discussions with a provider. Whilst the recycling centre would need to be relocated to free up the smaller element, that is only likely to accommodate a single pitch. In light of the above, there is a realistic prospect that development will be delivered on the site within 5 years.

Conclusion

334. Subject to the abovementioned MMs, the site allocations are consistent with the Spatial Strategy and the evidence, are justified and effective, and can be delivered in the timescales envisaged.

Issue 8 – Does the Plan set out a positively prepared strategy for the supply and delivery of housing development that is justified, effective and consistent with national policy?

Overall Housing Supply

- 335. The Plan as submitted identified a total housing supply of 49,492 new homes, which provided a buffer of around 22% above the housing requirement. This supply included completions, commitments, windfalls, Plan allocations, and a contribution from the emerging SNVCHAP. As set out in this report under Issue 1, we consider that the overall housing supply is less than this at around 45,041 during the Plan period, which nonetheless provides for a significant buffer of around 11% above the housing requirement. This buffer will provide choice, flexibility, and mitigation against any under or non-delivery of housing sites within the Plan area. In addition, and as set out below, the assumed windfall allowance is very cautious and in practice is likely to be significantly exceeded.
- 336. During the examination, the Partnership updated its housing supply evidence to a base date of 31 March 2022. The submission of the updated evidence was at our request to ensure that the examination was based on the most up to date evidence. This provides an additional two years of housing completion data from that which is set out in the Plan. In total, it shows that there were 8,728

completions between 2018/19 and 2021/22. Updating the housing supply to 31 March 2022 has also led to an increase in extant planning permissions, from 31,452 to 34,688 dwellings. The updated supply evidence also takes account of errors and omissions and some updated information on site delivery.

- 337. The updated housing supply evidence also makes a change to the ratio at which student accommodation counts towards housing completions. This change now brings the ratio in line with the PPG. We consider this approach to be justified. Similarly, the proposed change in respect of how specialist older persons accommodation is converted into a housing figure is also justified.
- 338. As set out under Issue 7, some of the proposed housing allocations are not justified and the Plan has been modified in order to delete these sites. It is necessary to amend the housing trajectory to reflect this.
- 339. We have also altered certain assumptions regarding start dates, lead in times, and delivery rates on other allocations in the Plan. These assumptions are based on the evidence before us at the examination, including hearing statements, statements of common ground, industry research such as 'Start to Finish', our site visits, and answers given at the relevant hearing session. For example, the Partnership put forward updated expected delivery information for Sprowston (Ref GNLP0132) which led to a reduction in its contribution in the Plan period of 660 homes. For the larger strategic allocations such as the ENSRA, these assumptions are set out elsewhere in this report.
- 340. As set out above, nutrient neutrality emerged as a major issue during the examination following the receipt of a letter from Natural England in March 2022. It affects most of the Plan area, including the entirety of the Norwich urban area and the main towns of Wymondham and Aylsham, and initially led to a hiatus in the granting of planning permission for new housing. Significant work has been done on this, including the formation of a Joint Venture Company with other affected Norfolk Councils to create a trading platform for nutrient mitigation credits. It has also sought to retrofit existing Council-owned properties with water saving appliances, which has provided sufficient mitigation to allow for the development of Anglia Square to proceed. Many larger housing developments will also be capable of providing their own nutrient mitigation, as is proposed at several of the sites that are currently allocated in Area Action Plans. The Partnership has updated its Trajectory to reflect the impact of nutrient neutrality issues and based on the evidence before us and the answers given at the relevant hearing sessions, we consider this to be robust.
- 341. In terms of the assumed windfall allowance, this is based on an assessment of past windfall completions between 2008/09 and 2017/18 on sites of less than 10 dwellings in Broadland and South Norfolk, and on all such sites in Norwich. The gross annual rate of windfall completions was then heavily discounted in order

to produce the assumed windfall contribution. The size of this discount is such that it presents a very cautious view of future windfall delivery. In addition, an analysis has been undertaken of the types of sites that have come forward over the trend period, including conversions, sub-divisions, affordable housing exception sites, etc, which shows that such sites have come forward reliably. These sites are not generally picked up in the HELAA, which only considers land of 0.25 ha or above. Moreover, the recent expansion of permitted development rights to convert existing buildings to housing is likely to increase the rate at which windfalls come forward in the years ahead.

- 342. The assumed delivery from windfalls sites has been reduced compared to that set out in the submitted version of the Plan. This is due, firstly, to an assumption that no windfalls will be delivered in 2023/24 and 2024/25 due to nutrient neutrality issues, and secondly, to the updating of the housing supply to 31 March 2022, which means there are now fewer years remaining in the Plan period. We consider both of these adjustments to be robust. In these circumstances, we consider that compelling evidence has been presented that windfalls will provide a reliable source of supply over the Plan period.
- 343. Policy 7.5 has been modified so that it now relates solely to self and custom build housing. In this regard, there is a clear demand for this type of housing (discussed under Issue 6) and this policy will open up new development opportunities that were not previously available. In these circumstances, a contribution of 800 dwellings from this source is justified. Moreover, as the sites permitted under Policy 7.5 will be on land where housing has previously been restricted, any overlap with the assumed windfall contribution will be minimal.
- 344. In addition, we consider the 1200 dwellings assumed on sites to be identified in the SNVCHAP to be reasonable over the period of this Plan. Those sites are to be allocated separately in that document.
- 345. With regard to the larger sites with planning permission, and those allocated in Area Action Plans, we have made some alterations to the supply and delivery assumptions in addition to those proposed by the Partnership at the hearings. In particular, we have discounted any contribution from the Norwich RFU site (allocated in the Growth Triangle AAP Ref GT13) as there is little evidence to indicate that it is still available or that a relocation site for the Club has been secured. This reduces the supply by 250 homes. In addition, the Partnership acknowledged that delivery at the North Rackheath site (Ref GT16) will be reduced by 180 dwellings due to a dampening effect caused by concurrent development of nearby site GNLP0172 by the same developer. However, based on the submitted evidence and discussions at the hearings, we consider that the delivery assumptions for the sites at Beeston Park, Land at Brook Farm & Laurel Farm, and Long Stratton, to be robust.

346. As a consequence of the above, the housing trajectory set out in Appendix 6 of the Plan needs to be amended for it to be justified and effective. Appendix 6 is therefore replaced by Appendix 4 in **MM20**.

Five Year Supply

- 347. The expected adoption date of the Plan means that the relevant 5 year period is 1 April 2023 to 31 March 2028. This is the most up to date housing supply information before the examination and therefore accords with the PPG that strategic policies should identify a five year supply from the date of adoption.
- 348. We have taken the updated evidence presented to us in the Partnership's March 2023 hearing statement which was based on September 2022 published housing supply data and which informed the hearing sessions. We have assessed each of the sites against the tests in the Framework and PPG in respect of whether they are deliverable or developable, based upon the evidence presented to us at the examination. We have also considered the impact of nutrient neutrality on the deliverability of sites in the period 1 April 2023 31 March 2028, as is set out in relation to the overall supply. We have also taken into account the progress made towards identifying mitigation solutions in considering the 5 year supply position.
- 349. We recognise that the evidence on which we rely to examine the 5 year supply position is data from September 2022 discussed and tested at the hearing session in March 2023. It is possible that circumstances on some sites may have altered since then. However, this is the most practical up to date evidence before us across the whole portfolio of sites to reach a conclusion on 5 year supply. To wait for further evidence would significantly delay the end of the examination and the adoption of the Plan. Other evidence could become out of date. There has to be a cut off, and a reliance made upon the most up to date evidence practically available to the examination. This is that position.
- 350. In most cases we agree with the Partnership's view on deliverability, but on some sites, we consider that the evidence does not support the site contributing to the 5 year supply. We have made reference to this in some of the site specific matters set out in Issue 7. For example, we do not consider that the 5 year supply contribution from the ENSRA is as great as the Partnership proposed.
- 351. In submitting the Plan, the Partnership has asked us to confirm the five year supply position. We have not been provided with evidence that the Partnership explicitly made it clear at the Regulation 19 stage that it was seeking to confirm the existence of a 5 year supply through the plan-making process as set out in the PPG. However, this was clearly set out in the submission letter and concerns in this regard were not raised by participants at the hearing sessions. The PPG is guidance, but in any event, it is clear that the Partnership has engaged positively with developers and others in assessing housing delivery

- and this includes the many statements of common ground agreed on a significant number of allocations and commitments. Furthermore, those with an interest in housing delivery were able to submit statements and take part in the hearing sessions on housing supply at the examination, including to consider our specific questions on 5 year supply.
- 352. In accordance with the Framework, in this position, a buffer of 10% should be added. There is no need to add a further buffer. The 5 year housing requirement is 9,950 homes from 1 April 2023 to 31 March 2028. A 10% buffer takes this requirement to 10,945 homes.
- 353. Taking into account all of the evidence before us, we consider that the 5 years supply for the Plan area is 12,632 homes, which is a supply of 5.77 years. This is lower than the 6.05 years supply which the Partnership considered it would have. The summary table setting out the 5 year supply position is set out in the replacement Housing Trajectory annexe which **MM20** addresses.

Supply of Gypsy and Traveller Sites

- 354. The need for 52 Gypsy and Traveller pitches set out in the GTAA is disaggregated as follows: 30 in years 1-5, 10 in years 6-10, and 12 in years 11-16 of the Plan. Sites that are capable of accommodating 38 pitches have been identified to meet the 5 year requirement. In this regard, Joint Delivery Statements have been agreed with the landowners for each of the proposed Gypsy and Traveller allocations that support the Partnership's delivery assumptions. Based on these, the other submitted evidence, and the discussions that took place at the hearings, we are satisfied that these sites are deliverable. The Plan will therefore be able to demonstrate a 5 year supply of Gypsy and Traveller pitches upon adoption.
- 355. Beyond the 5 year period, the Council-owned Ketteringham Depot is allocated as a site that will become available in the medium term. This timescale is to allow for the depot to be relocated and is supported by a Joint Delivery Statement agreed with the landowner. In our view this is a developable site. In terms of the windfall allowance that is proposed, this is supported by historic rates of windfall delivery that show a consistent pattern of unanticipated sites coming forward. The proposed criteria-based approach in Policy 5 would also allow windfall sites to continue to come forward in the future. Windfalls are only assumed to contribute to the later years of the Plan period and at a rate of 1-2 per year. This is a cautious approach, and we are satisfied that compelling evidence exists that windfalls will continue to provide a reliable source of supply.
- 356. Including the windfall allowance, the Plan identifies a total supply of 60 pitches to meet the requirement, which includes a modest buffer to allow for choice and

under-delivery at any of the allocated sites. This approach is positively prepared, justified, likely to be effective, and consistent with national policy.

Conclusion

357. On the basis of the evidence before us, and subject to modifications, the Plan sets out a positively prepared strategy for the supply and delivery of housing development that is justified, effective and consistent with national policy. The Plan, with modifications, provides both a plan period and five-year supply of housing sites.

Issue 9 – Will the Monitoring Framework provide a sound and effective basis for monitoring of the Plan?

358. The Monitoring Framework in the submitted plan is based on themes and indicators. However, to be effective it needs to set out targets, triggers, and actions. **MM19** replaces the Monitoring Framework in the submitted Plan with the revised version which we consider provides a sound and effective basis for monitoring the Plan.

Overall Conclusion and Recommendation

- 359. The Plan has a number of deficiencies in respect of soundness for the reasons set out above, which mean that we recommend non-adoption of it as submitted in accordance with Section 20 (7A) of the 2004 Act. These deficiencies have been explained in the main issues set out above.
- 360. The Partnership has requested that we recommend MMs to make the Plan sound and capable of adoption. We conclude that the duty to cooperate has been met and that with the recommended main modifications set out in the Appendix the Greater Norwich Local Plan satisfies the requirements referred to in Section 20(5)(a) of the 2004 Act and is sound.
- 361. We conclude that if adopted promptly (with the recommended MMs) the Plan establishes a five-year supply of deliverable housing sites for the Plan area. Accordingly, we recommend that in these circumstances the LPAs will be able to confirm that a five-year housing land supply for the Plan area has been demonstrated in a recently adopted plan in accordance with paragraph 75 and footnote 40 of the Framework.

Mike Worden and Thomas Hatfield

This report is accompanied by Appendices containing the MMs.

Page	204 o	f 252
------	-------	-------

Annex 2 - Site Allocations in Norwich

GNLP Reference	Planning Application Reference	Location	Address	Site Size (Ha)	Use	Total Dwellings	Likely delivery
STR.01	12/00875/O (Bracondale Deal Ground)	East Norwich Strategic Regeneration Area (SRA)	Bracondale / King Street, Carrow Works and Carrow House	48.57	Strategic Regeneration Site	3,362 (some homes in this figure will be in South Norfolk)	2025/26 - 2038 and beyond
STR.02	22/00434/F (Approved July 2023)	North City Centre SRA	Anglia Square	4.79	Residential led mixed-use	800	2024/25-2027/28
NCC.14		North City Centre SRA	Duke Street, former EEB site (Dukes' Wharf)	0.83	Mixed-use	100	2029/30-2030/31
NCC.15	18/01552/F	North City Centre SRA	Duke Street, land adjoining Premier Inn and River Wensum	0.12	Residential led mixed use / Student Accommodation	140 bed student accommodation	2028/29
NCC.16		North City Centre SRA	Friars Quay / Colegate, Car Park	0.13	Residential	25	2029/30
NCC.17		North City Centre SRA	Muspole Street, St Georges Works,	0.55	Residential led mixed-use	55	2027/28-2028/29
NCC.20	09/00296/F (17 dwellings)	North City Centre SRA	Land at 140-154 Oak Street and 70-72 Sussex Street	0.27	Residential	27	2028/29 - 2029/30
STR.04	12/00703/O 13/02089/VC 19/00978/MA	Bowthorpe/Costessey Strategic Urban Extension	Three Score, Bowthorpe	25.29	Urban extension	755	2022/23 - 2034/35
NCC.01	18/01286/F	City Centre	Land at Whitefriars	1.61	Residential led mixed-use	220	2024/25-2026/27
NCC.02	15/01927/O	City Centre	Land at Barrack Street	2.17	Residential led mixed-use	200	2034/35-2037/38
NCC.03		City Centre	Rose Lane and Mountergate, land at	1.2	Mixed-use	50	2036/37 - 2037/38
NCC.04		City Centre	Mountergate / Prince of Wales, land at	2.39	Mixed-use	200	2028/29 - 2031/32
NCC.05		City Centre	Thorpe Road: 13-17 Norwich Mail Centre	1.52	Residential led mixed-use	150	2035/36 - 2037/38
NCC.06	11/02104/O, 13/01270/RM, 17/01091/F	City Centre	Kerrison Road, Carrow Quay; land north of (permission), Norwich City Football Club (part) Groundsmans Hut (allocation & permission)	2.23	Mixed-use	323	2022/23 - 2023/24
NCC.07	22/00273/F	City Centre	Argyle Street	0.32	Residential	15	2025/26
NCC.08		City Centre	King Street, King Street Stores	0.21	Residential	20	2031/32

NCC.09		City Centre	King Street, 125-129, 131-133 and Hobrough	0.35	Residential led mixed-use	20	2029/30 - 2030/31
NCC.10		City Centre	Garden Street, land at	1.08	Residential led mixed-use	100	2032/33 - 2036/37
NCC.11		City Centre	Ber Street, 10-14	0.11	Residential	10	2025/26
NCC.12	18/00437/F 19/01405/MA	City Centre	Queens Road and Surrey Street, land east of Sentinel House	0.38	Residential / Student Accommodation	252, bed student accommodation	2024/25
NCC.13		City Centre	Bethel Street, land to rear of City Hall	0.4	Mixed-use	20	2031/32
NCC.18		City Centre	Westwick Street Car Park	0.3	Residential	30	2030/31
NCC.19		City Centre	Duke Street, St Marys Works	1.05	Mixed-use	150	2028/29 - 2030/31
STR.03		Remainder of City	Land known as 'Site 4', Norwich Airport	42.46	Airport related employment and general employment	N/A	No forecasting data available
NOS.01	18/00372/O	Remainder of City	Bowthorpe Road, Norwich Community Hospital Site	5.3	Hospital development / mixed-use	200	2030/31 - 2034/35
NOS.02		Remainder of City	Dereham Road, Site of former Earl of Leicester PH, 238a	0.14	Residential	10	2029/30
NOS.03	06/00166/F (extant)	Remainder of City	Land at Ketts Hill and east of Bishop Bridge Road	1.65	Residential	80	2029/30 - 2033/34
NOS.04		Remainder of City	Gas Hill, Gas Holder	0.3	Residential	15	2030/31
NOS.05		Remainder of City	Thorpe Road, land west of Eastgate House	0.19	Residential	20	2028/29
NOS.06		Remainder of City	City Road, 24, John Youngs Ltd	0.89	Residential	45	2036/37 -2037/38
NOS.07		Remainder of City	Land at The Neatmarket, Hall Road	3.45	Employment	N/A	No forecasting data available
NOS.08	19/00911/F (50 dwellings)	Remainder of City	Bluebell Road, Bartram Mowers site (remainder of allocation)	3.4	Residential	100	2022/23-2027/27
NOS.09		Remainder of City	Land adjoining the Enterprise Centre at Earlham Hall	1.29	University Related uses and employment	N/A	No forecasting data available
NOS.10	15/00121/F 16/00099/MA	Remainder of City	Bluebell Road (UEA, land north of Cow Drive)	0.89	UEA campus-based student accommodation	400 bed student accommodation	2033/34
NOS.11		Remainder of City	Land between Suffolk Walk and Bluebell Road	3.96	University related development	N/A	No forecasting data available

NOS.12		Remainder of City	UEA Grounds Depot	1.6	UEA campus-based student accommodation	400 bed	2035/36
NOS.12		Remainder of City		1.0	Student accommodation	student accommodation	
NON.01		Remainder of City	Land at Holt Road	1.33	Employment	N/A	No forecasting data available
NON.02		Remainder of City	Hurricane Way	2.28 & 0.26	Light industrial employment and housing	30	2036/37 - 2037/38
NON.03	18/00917/O 19/01031/RM	Remainder of City	Constitution Hill, Constitution Motors	0.27	Residential	12	2025/26
NON.04	19/00971/F 20/01156/VC	Remainder of City	Windmill Road, land north of	0.19	Residential	17	2025/26
NON.05	18/01772/F 20/01624/MA	Remainder of City	Mousehold Lane, Start Rite Factory site	0.86	Residential	121 bed student accommodation	2022/23 - 2024/25
NON.06		Remainder of City	Dibden Road, Van Dal Shoes and car park	0.54	Residential	25	2030/31
NON.07	18/00952/O (19) 18/00271/F (9)	Remainder of City	Starling Road, Industrial sites; remainder of allocation	0.27	Residential	28	2024/25
NON.08		Remainder of City	Waterworks Road, Heigham Water Treatment Works	1.37	Residential led mixed-use	60	2033/34 - 2034/35
NON.09		Remainder of City	Mile Cross Depot	4.4	Residential	170	2024/25 - 2028/29

Page	208	of 252





Committee name: Council

Committee date: 12/03/2024

Report title: Pay Policy Statement 2024/25

Portfolio: Councillor Kendrick, cabinet member for resources

Report from: Head of HR and organisational development

Wards: All wards

OPEN PUBLIC ITEM

Purpose

To consider the pay policy statement for 2024/25.

Recommendation:

To approve the Council's pay policy statement for 2024/25.

Policy framework

The council has five corporate priorities, which are:

- People live independently and well in a diverse and safe city.
- Norwich is a sustainable and healthy city.
- Norwich has the infrastructure and housing it needs to be a successful city.
- The city has an inclusive economy in which residents have equal opportunity to flourish.
- Norwich City Council is in good shape to serve the city.

This report meets the Norwich City Council is in good shape to serve the city corporate priority

This report helps to meet the modernising the council objective of the COVID-19 Recovery Plan.

Report details

- Section 38 (1) of the Localism Act 2011 requires the Council to consider, approve and publish a pay policy statement for each financial year. The pay policy statement must be approved by a resolution of the full Council by 31 March each year.
- 2. The pay policy statement must as a minimum set out the council's policies relating to:
 - a) the remuneration of its chief officers
 - b) the remuneration of its lowest paid employees
 - c) the definition of the lowest paid employees adopted by the council for the purposes of the pay policy statement and the reasons for adopting that definition
 - d) the relationship between the remuneration of its chief officers and employees who are not chief officers
 - e) the publication of and access to information relating to remuneration of chief officers

It must also comply with the statutory and supplemental guidance issued by the Department for Levelling Up, Housing and Communities.

- 3. The pay policy statement for 2024/25 is attached as Appendix A.
- 4. The pay policy statement for 2024/25 incorporates the following changes:
 - a. Updated salaries to reflect the Joint Negotiating Committee (JNC) for Chief Executive and Chief Officer pay award effective from 1 April 2023 to 31 March 2024, para 2.5 of the pay policy statement. This represents an increase of 3.5% on all pay points.
 - b. Updated salaries to reflect the National Joint Council (NJC) for local government services pay award effective from 1 April 2023 to 31 March 2024, para 1.6 of the pay policy statement. This represents an increase of £1925 on pay points 4 to 42 and a 3.88% increase on all other pay points.
 - c. Pay multiples have been updated in para 5. The ratio between the highest paid employee and other employees based on the median earner has improved from 1:4.68 to 1:4.28. The ratio of the highest and lowest pay points has improved from 1:6.86 to 1:6.51.
 - d. Para 2.4 has been updated to provide clarity regarding approval for salary packages of £100,000 per annum or greater.
- 5. Agreements on pay increases for 2024/25 have not been reached. The pay rates and pay ratios detailed in the pay policy statement will be updated in line with any agreed pay increase for 2024/25.

- 6. The pay policy statement meets the statutory requirements of the Localism Act 2011.
- 7. The councils first pay policy was approved by full Council on 20 March 2012, and in each subsequent year.

Consultation

8. The remuneration and terms of condition of employment contained in the pay policy statement have been subject to formal consultation with UNISON, the council's recognised trade union. The pay policy statement for 2024/25 has been circulated to members of the Joint Consultative and Negotiating Committee.

Implications

Financial and resources

Any decision to reduce or increase resources or alternatively increase income must be made within the context of the council's stated priorities, as set out in its Corporate Plan 2022-26 and budget.

- 9. There are no proposals in this report that would reduce or increase resources. The pay policy statement sets out current remuneration arrangements and there are no additional or increased financial implications arising from the pay policy statement.
- 10. The salary scales are based on the 2023/24 financial year. The council adopts the nationally negotiated local government pay agreements. The recognised trade unions have not submitted a pay claim for 2024/25 and national pay negotiations have not commenced. Increases for 2024/25 have not yet been agreed and therefore the financial implications are unknown at this time. An assumption of a £2,000 increase per person, on all pay points, has been included in staffing budgets for 24/25 to cover inflation, as well as separate amounts for incremental drift. Should the nationally negotiated pay agreements exceed the budget assumptions the financial implications will need to be given further consideration.

Legal

11. It is a legal requirement under the Localism Act 2011 for the council to have and publish an annual pay policy statement.

Consideration	Details of any implications and proposed measures to address:
Equality and diversity	The council applies the National Joint Council (NJC) job evaluation scheme. Decisions on pay are fair, equitable and transparent. An equality impact assessment was carried out when the current pay structure was introduced and equality impact assessments are carried out on policies impacting on employees and on an action specific basis, as appropriate

Consideration	Details of any implications and proposed measures to address:
Health, social and economic impact	The councils pay policy and adoption of living wage foundation living wage supports financial inclusion and is likely to have a health, social and economic impact.
Crime and disorder	None
Children and adults safeguarding	None
Environmental impact	None

Risk management

Risk	Consequence	Controls required
The Council does not fulfil the requirements of the Localism Act 2011 in agreeing and publishing the pay policy statement.	The Localism Act is not complied with.	The pay policy statement will be considered at full Council before 31 March and published on the Councils website within 21 days of approval.

Other options considered

12. None – the production and publication of a pay policy statement is a statutory requirement under the Localism Act.

Reasons for the decision/recommendation

13. To meet the requirements of the Localism Act 2011

Background papers: None

Appendices:

Appendix 1 Pay Policy Statement 2024/25

Contact officer:

Name: Dawn Bradshaw, head of HR and organisational development

Telephone number: 01603 987524

Email address: dawnbradshaw@norwich.gov.uk



If you would like this agenda in an alternative format, such as a larger or smaller font, audio or Braille, or in a different language, please contact the committee officer above.



PAY POLICY STATEMENT 2024-25

Introduction

This pay policy statement is provided in accordance with Section 38 of the Localism Act 2011 and is effective from 1 April 2024. The pay policy statement was approved at a meeting of full Council on *(add date)*.

Scope

This document sets out the council's pay and reward arrangements for the whole workforce including senior pay arrangements. The pay policy statement excludes pay arrangements and terms and conditions of employment of employees who have transferred into the council and are protected under the Transfer of Undertakings (Protection of Employment) regulations.

1. Employee remuneration up to and including heads of service

- 1.1 Employees up to and including head of service grades are subject to the National Joint Council (NJC) for local government services national agreement on pay and conditions of service. These are supplemented by locally agreed collective agreements reached with trade unions recognised by the council.
- 1.2 The council's pay structure commences at spinal column point (SCP) 4 up to SCP 59L. SCP's 4 to 43 reflect the NJC national pay points, SCP's 44L to 59L are locally agreed pay points.
- 1.3 There are 14 grades within the pay structure. Grade 1 is the lowest grade and grade 14 is the highest grade. Grades 13 and 14 apply to head of service posts.
- 1.4 Salaries in the pay grades 1 -14 are updated in line with pay awards notified from time to time by the NJC for local government services.
- 1.5 Posts are allocated to the pay grades through a process of formal job evaluation using the NJC job evaluation scheme.

1.6 Pay and grading structure – pay rates 1 April 2023 – 31 March 2024*

Grade	JE score	SCP	Annual salary	Hourly rate
Grade 1	Up to 260	4	£23,114	£11.98
Graue i		5	£23,500	£12.18
Grade 2	261 - 291	6	£23,893	£12.38
Graue 2	201 - 291	7	£24,294	£12.59
		8	£24,702	£12.80
		9	£25,119	£13.02
Crada 2	202 222	10	£25,545	£13.24
Grade 3	292 - 332	11	£25,979	£13.47
		12	£26,421	£13.69
		13	£26,873	£13.93
		14	£27,334	£14.17
		15	£27,803	£14.41
Grade 4	222 272	16	£28,282	£14.66
Grade 4	333 - 373	17	£28,770	£14.91
		18	£29,269	£15.17
		19	£29,777	£15.43
		20	£30,296	£15.70
		21	£30,825	£15.98
Grade 5	374 - 414	22	£31,364	£16.26
		23	£32,076	£16.63
		24	£33,024	£17.12
	415 - 455	25	£33,945	£17.59
Grade 6		26	£34,834	£18.06
Grade 0	713 - 433	27	£35,745	£18.53
		28	£36,648	£19.00
		29	£37,336	£19.35
Grade 7	456 - 501	30	£38,223	£19.81
Grade 1	400 - 001	31	£39,186	£20.31
		32	£40,221	£20.85
		33	£41,418	£21.47
Grade 8	502 - 547	34	£42,403	£21.98
Grade 6	002 - 047	35	£43,421	£22.51
		36	£44,428	£23.03
		37	£45,441	£23.55
Grade 9	548 - 593	38	£46,464	£24.08
Grade 9	340 - 393	39	£47,420	£24.58
		40	£48,474	£25.13
		41	£49,498	£25.66
Grade 10	594 - 644	42	£50,512	£26.18
		43	£51,515	£26.70
		44L	£53,138	£27.54

Pay and grading structure – pay rates 1 April 2023 – 31 March 2024* (continued)

Grade	JE score	SCP	Annual salary (FT)	Hourly rate
		45L	£54,172	£28.08
Grade 11	645 - 695	46L	£55,555	£28.80
Grade 11	045 - 055	47L	£56,973	£29.53
		48L	£58,431	£30.29
		49L	£59,166	£30.67
Grade 12	696 - 751	50L	£61,461	£31.86
Grade 12	090 - 731	51L	£63,038	£32.67
		52L	£64,655	£33.51
		53L	£65,568	£33.99
Grade 13	752 - 812	54L	£68,020	£35.26
Grade 13	752 - 612	55L	£69,770	£36.16
		56L	£71,944	£37.29
		57L	£73,212	£37.95
Grade 14	813+	58L	£75,299	£39.03
		59L	£77,242	£40.04

^{*}To be updated in line with national pay agreement for 2024/25 when agreed.

- 1.7 Employees on Grade 1 are defined as our lowest paid employees.
- 1.8 The council pays employees no less than the Living Wage Foundation living wage rate. The rate is reviewed and updated by the Living Wage Foundation annually, normally in November for implementation within six months. If the council's lowest pay grade falls below the living wage rate, a supplement will be paid to equate to the living wage rate from 1 April following any increase.

2. Chief executive and chief officer pay

- 2.1 The council's chief executive is the head of paid service, and the executive directors are chief officers. The roles of director are deputy chief officers, however, the pay arrangements for chief officers have also been applied to director roles.
- 2.2 The current pay arrangements are locally determined and operated. Salaries in these pay grades are updated in line with pay awards notified from time to time by the Joint Negotiating Committee (JNC) for Chief Executives and Chief Officers.
- 2.3 The pay and grading structure for chief officers was agreed by full Council on 22 September 2020.
- 2.4 The establishment of new positions with proposed salary packages of £100,000 per annum or greater are subject to approval by full Council.

 Appointments to existing positions on salary packages of £100,000 per annum or greater, within the remit of the agreed pay policy statement, will be made by

the member appointments panel. Appointments to the statutory roles of head of paid service, s151 officer and monitoring officer are subject to approval by full Council.

2.5 Chief executive and chief officer and director grading structure

		1 April 2023 – 31 Mare	ch 2024*
Grade	SCP	Annual Salary (FT)	Hourly rate
		£	£
Chief Executive	150	£138,194	£71.63
	151	£141,289	£73.23
	152	£144,385	£74.84
	153	£147,480	£76.44
	154	£150,575	£78.05
Executive	110	£101,157	£52.43
Director	111	£104,973	£54.41
	112	£108,788	£56.39
Director	106	£82,089	£42.54
	107	£85,903	£44.52
	108	£89,717	£46.50
	109	£93,531	£48.87

^{*}To be updated in line with national pay award for 2024/25 when agreed

2.6 The terms and conditions of employment for the chief executive and chief officers are determined in accordance with collective agreements, negotiated from time to time, by the JNC for Chief Executives and the JNC for Chief Officers, as set out in the Scheme of Conditions of Service. These are supplemented by local agreements reached with trade unions recognised by the council and by the rules of the council.

3. Heads of service

- 3.1 In accordance with the Local Government and Housing Act 1989 a non-statutory chief officer for the purposes of this pay policy statement is defined as a person who reports directly to or is accountable directly to the head of paid service. A deputy chief officer is defined as a person who reports directly to or is directly accountable to a statutory or non-statutory chief officer. This definition excludes secretarial, clerical and support services.
- 3.3 These heads of service are not subject to the pay and conditions of service determined by the JNC for Chief Officers of local authorities but are employed under NJC terms and conditions of employment and are paid in line with the pay structure detailed in 1.6.

3.4 The head of legal and procurement holds the statutory role of monitoring officer. This role is subject to the NJC terms and conditions of employment, and the pay structure detailed in 1.6.

4. Other arrangements

4.1 Election fees

The Returning Officer has overall responsibility for the conduct of elections and is appointed under the Representation of the People Act 1983. The role of returning officer is carried out by an employee of the council but is carried out in a personal capacity and is distinct and separate from their duties as an employee. Election fees are paid for the additional duties and are paid separately to the normal salary arrangements.

The chief executive is the council's Returning Officer.

Fees for Parliamentary, Police Commissioner, Referendum and European elections are set by parliamentary statutory order.

Fees for undertaking County and District elections are calculated in accordance with a formula agreed annually by the Norfolk Chief Executives' Group, based on a recommendation by the County Electoral Officers' Group.

The setting of Returning Officer fees is considered by a meeting of the Chairpersons of the Norfolk authorities' member remuneration panels.

Other employees of the council, including senior officers within the scope of this policy may receive additional payment for specific election duties.

5.0 Lowest and highest paid employees

The council's lowest paid employees are paid on Grade 1 of the pay structure. The minimum pay point paid to any employee is SCP 4 of the pay structure. This equates to a basic salary of £23,114 per annum. The salary range for Grade 1 is £23,114 to £23,500 per annum.

The council's highest paid employee is the chief executive. The chief executive salary scale ranges from £138,194 to £150,575 per annum.

5.2 Pay Multiples

The ratio between the highest paid employee and other employees based on the median earner is 1:4.28.

The ratio of the highest and lowest pay point, based on full time equivalent salaries at 31 March 2024 is 1:6.51.

In calculating the pay ratios, full time equivalent salaries and basic pay have been used. Basic pay excludes overtime, additional hours and other additional salary related payments.

5.3 The council does not have a policy on maintaining or reaching a specific pay ratio between the highest and lowest paid employees.

6.0 General principles applying to remuneration of all employees

6.1 Living wage

The council is an accredited Living Wage Foundation living wage employer and has adopted a living wage policy for employees and agency workers and contractors engaged through the council's procurement processes.

6.2 Pay on appointment

Starting salary on appointment is determined by assessment of relevant experience and competence to undertake the job role and taking account of current salary level. Salary on appointment will be within the salary range for the post.

6.3 Pay progression

All employees are remunerated on a pay range. The pay policy recognises that movement through defined pay ranges should continue as employees increase their effectiveness and expertise through knowledge and experience and most employees will normally receive an annual increment on 1 April each year up to the maximum point of the pay grade.

Employees appointed between 1 October and 31 March receive their first increment after 6 months in post and any subsequent increments on 1 April each year.

Accelerated increments can be awarded based on special merit or ability, subject to the maximum of the scale not being exceeded.

6.4 Relocation and disturbance

Relocation expenses may be granted where new employees are required to move to the area to take up employment and their circumstances meet the criteria laid down in the relocation assistance scheme.

Existing employees required to move home for their employment or who incur additional costs because of a decision of the council in respect of their employment may be eligible for reimbursement of some expenses depending on the circumstances.

6.5 **Expenses and Travel**

Travel for work

Employees are not required to provide a car for work purposes and pool cars are available for official business travel.

Employees may choose to use their own transport for official business travel and are reimbursed at the following rates:

Mileage per mile first 8,500 miles 46.9 p Mileage per mile after 8,500 miles 13.7 p

Employees who choose to use a cycle for official business purposes and have not obtained the cycle through the cycle to work scheme, will be reimbursed in line with the mileage rate applicable for motorised vehicles.

Employees required to have access to a vehicle, because of the nature of their duties are classified as operational users. Operational users have access to pool cars but may use their own vehicle and be reimbursed mileage.

Car Parking

Operational users who work in or from city hall and use their own vehicle for work purposes are provided with a city centre car park pass.

Employees who are required to remain at work or return to work to attend an evening meeting will be provided with a city centre car park pass to enable them to attend the evening meeting.

Employees working at other council buildings may use the parking at the site, where this is available.

Subsistence

Subsistence will be paid to employees who necessarily incur additional expense in the course of their work. Claims will generally be supported by a receipt. Actual expenditure is reimbursed, subject to locally agreed maximum amounts.

6.6 Bonus scheme

The council does not operate a bonus scheme.

6.7 **Performance related pay**

The council does not operate a performance related pay scheme.

6.8 **Professional fees and subscriptions**

The council reimburses professional fees and subscriptions as follows:

- employees undertaking approved studies towards a professional qualification, which require professional membership. The subscription is paid for the period of the studies, subject to satisfactory progress being made.
- specified professions where there are proven recruitment difficulties as a recruitment and retention incentive.
- statutory chief officers where the professional membership is a requirement in accordance with their statutory function.

6.9 Overtime and enhancements

Some posts within the council attract enhancements and/or overtime payments. Overtime and enhancements are applied in accordance with set criteria which are nationally and locally agreed.

6.10 Honoraria

If it is appropriate for an honorarium to be paid, this will be in accordance with agreed criteria for payment of honoraria.

6.11 Severance arrangements

On ceasing to be employed by the council, employees will only receive compensation where this is appropriate as outlined below:

i. Employees who are dismissed on the grounds of redundancy and who have a minimum of two years' continuous service with the council will normally be entitled to be paid statutory redundancy pay, which is calculated according to the individual employee's age, length of service and gross weekly pay subject to a statutory maximum.

The Local Government (early termination of employment) (Discretionary Compensation) England and Wales Regulations 2006 enable local authorities to pay discretionary compensation in certain circumstances above the statutory entitlement. The council has exercised its discretion to increase the redundancy payment as follows:

- the statutory upper pay limit will be disregarded when calculating a week's pay for the purposes of the statutory redundancy payment and will calculate redundancy payments based on actual week's pay.
- the redundancy payment will be enhanced by a factor of 1.5.

Redundancy calculation is the same across the council irrespective of position and pay grade.

Employees aged 55 and over and who are redundant and are members of the local government pension scheme immediately become entitled to receive their pension benefits. Pension benefits are not increased or augmented in these circumstances.

- ii. In exceptional circumstances and where the business case supports it, the council may agree to a severance package in relation to termination of employment, to avoid or settle a legal claim.
- iii. Severance packages of £100,000 or more will be considered at full Council.

6.12 Pension

All employees who have a contract of employment for at least 3 months and are under age 75 are eligible to join the Local Government Pension Scheme. Employees who are eligible for membership automatically become members of the scheme unless they opt out.

The council contribute to the employee's pension, expressed as a percentage of the employee's pensionable pay. The employer contribution rate is assessed and set every three years following an actuarial valuation of the Norfolk Pension Fund.

The employee also contributes to their pension. The employee contribution rates vary from 5.5% to 12.5% of actual pensionable pay.

The council auto enrols all eligible employees into the Local Government Pension Scheme in accordance with legislative requirements.

6.13 Flexible retirement

The council considers requests for flexible retirement from employees aged 55 and over who reduce their grade and/or hours of work. This enables the employee to have immediate access to their Local Government Pension Scheme benefits whilst retaining employment.

Requests are normally only granted when the overall financial impact is neutral or results in savings for the council.

The council does not waive any actuarial reductions resulting from early payment of pension benefits for flexible retirement.

6.14 Market supplements

The council will consider the payment of market pay supplements in exceptional circumstances and where there are significant external market pressures impacting on recruitment and retention. Market supplements are applied, reviewed and withdrawn in accordance with the council's market supplement policy.

6.15 Re- engagement

All posts are advertised in accordance with the council's recruitment policies. Appointments and any decision to re-employ a former employee, who left employment in receipt of a severance or redundancy payment, will be made on merit.

6.16 Contracts for services

The council will seek to appoint individuals to vacant posts using the recruitment procedures on the basis of contracts of employment and apply direct tax and national insurance deductions from pay through the operation of PAYE.

Interim appointments are made in accordance with the council's procurement policies and the provisions for contract for services.

Consultants and agency workers are not employees of the council and are not covered by this pay policy statement but may be appointed as an officer of the Council by the Chief Executive or an Executive Director for the purposes of delegating functions and decisions.

Where there is a need for consultant/interim support, the council will seek to avoid contractual arrangements which could be perceived as being primarily designed to significantly reduce the rate of tax paid by that person, such as paying the individual through a company, effectively controlled by him or her.

In line with the Agency Workers Directive, the council will aim to pay workers engaged through a contract for services at a rate consistent with the pay and reward of the councils directly employed workforce. In some instances, there may be a need to consider market factors in determining an appropriate pay level.

Where interim workers are engaged by the council, an assessment will be completed to establish whether they fall within the scope of IR35 legislation using the HMRC status tool. Workers that fall within scope will have income tax and national insurance contributions deducted.

6.17 Salary sacrifice

The council provides salary sacrifice arrangements for childcare vouchers and the cycle to work initiative.

6.18 Gender pay gap

The Government implemented mandatory gender pay gap reporting for employers with 250 or more employees in April 2017.

Gender pay gap information for the council can be viewed on the gender pay gap service.

https://gender-pay-gap.service.gov.uk

7.0 Amendment and review of pay policy

The council's pay policy statement will be reviewed and agreed by full council on an annual basis and before 31 March each year.

If it is necessary to amend the pay policy statement during the year that it applies, any amendment will be by resolution of the full Council.

The policy and any subsequent amended policy will be published on the council's website within 21 days of full council approval.





Committee name: Council

Committee date: 12/03/2024

Report title: Treasury Management Quarter 3 Review Report 2023/24

Portfolio: Councillor Kendrick, Cabinet member for resources

Report from: Interim chief finance officer (S151)

Wards: All wards

OPEN PUBLIC ITEM

Purpose

This report sets out the Council's Treasury Management performance for the first nine months of the financial year to 31 December 2023.

Recommendation:

To approve the Treasury Management Quarter 3 Review Report 2023/24.

Policy Framework

The Council has five corporate priorities, which are:

- People live independently and well in a diverse and safe city.
- Norwich is a sustainable and healthy city.
- Norwich has the infrastructure and housing it needs to be a successful city.
- The city has an inclusive economy in which residents have equal opportunity to flourish.
- Norwich City Council is in good shape to serve the city.

This report meets the Norwich City Council is in good shape to serve the city corporate priority.

This report meets the treasury management strategy policy adopted by the Council.

Background

- CIPFA (the Chartered Institute of Public Finance & Accountancy) defines
 treasury management as: "The management of the local authority's borrowing,
 investments and cash flows, including its banking, money market and capital
 market transactions; the effective control of the risks associated with those
 activities; and the pursuit of optimum performance consistent with those risks."
- 2. This report primarily reviews the council's treasury management activity during the first nine months of the financial year 2023/24 and reports on the prudential indicators as required by CIPFA's Treasury Management Code of Practice.
- The original Treasury Management Strategy (TMS) and Prudential Indicators were reported to and approved by Council on 21 February 2023 and, as the original decision-making body, subsequent monitoring reports should also be considered by Full Council.
- 4. This Council has adopted the new CIPFA Code of Practice for Treasury Management in the Public Sector and operates its treasury management service in compliance with this Code. This requires that the prime objective of treasury management activity is the effective management of risk, and that borrowing activities are undertaken on a prudent, affordable and sustainable basis.

Investment Strategy

- 5. The TMS for 2023/24, which includes the Annual Investment Strategy, was approved by the council on 21 February 2023. It sets out the Council's investment priorities as being:
 - Security of capital.
 - Liquidity of capital; followed by
 - Yield.
- 6. No policy changes have been made to the investment strategy and the Council will therefore, continue to aim to achieve the optimum return (yield) on investments commensurate with proper levels of security and liquidity.
- 7. The Council continues to consider the broader impact of its investments and a new element of the Treasury Management code will also require consideration of Environmental, Social and Governance (ESG) policies in placing future investments. Currently the Council has placed £10m in the Standard Chartered Bank Sustainable deposit fund; the deposit guarantees that investment is referenced against sustainable assets, both existing and future. The investments are referenced against the United Nations Sustainable Development Goals (SDGs) thus funds are put to work addressing some of the world's biggest long-term threats including, but not limited to, climate change, health, financial inclusion and education.
- 8. Due to Committee timings, it was not possible to include all the data in the original committee report for Quarter 3 as at 31st December. However, members were updated verbally and the report has been updated to include this information.

- 9. There were no Breaches to report in the third quarter against any of the key Prudential Indicators.
- 10. The Council held £107m of investments as at 31 December 2023. Table 1 below shows the movement in investments for the first three months of the year. The main components of the decrease between March and November were the usual precept payments and the prepayment of a pension fund contribution. The balance reflects the normal receipt of income and government grants towards the beginning of the year where amounts have not yet been expended.

Table 1: Cash & Cash Equivalents

Investments	Actual	Actual	Actual
	31-Mar-23	30-Sep-23	31-Dec-23
	£000	£000	£000
Short term investments:			
Banks	25,000	35,000	45,000
Building Societies	0	6,000	6,000
Local Authorities	20,000	20,000	25,000
Cash Equivalents:			
Banks	14,600	16,343	1,398
Non- UK Banks	5,000	10,000	10,000
Building Societies	10,000	0	0
Local Authorities	45,000	0	0
Money Market Funds	12,000	22,000	19,900
UK Government	0	3,000	0
Total	131,600	112,343	107,298

11. In setting its Treasury Management budgets the council set an investment interest income budget target of £4.032m for 2023/24 (2022/23 £0.220m). The budget target reflected the forecast increasing interest rate environment available for short term investments. The Link forecast interest rates as at 7th November are shown below in Table 2. As at 30th November the return on investments resulted in £1.7m of actual interest being achieved by the Treasury Management Team. Forecasts indicate that the outturn is estimated to exceed budget.

Table 2: Medium Term Interest Expectations

Link Group Interest Rate View	07.11.23												
	Dec-23	Mar-24	Jun-24	Sep-24	Dec-24	Mar-25	Jun-25	Sep-25	Dec-25	Mar-26	Jun-26	Sep-26	Dec-26
BANK RATE	5.25	5.25	5.25	5.00	4.50	4.00	3.50	3.25	3.00	3.00	3.00	3.00	3.00
3 month ave earnings	5.30	5.30	5.30	5.00	4.50	4.00	3.50	3.30	3.00	3.00	3.00	3.00	3.00
6 month ave earnings	5.60	5.50	5.40	5.10	4.60	4.10	3.60	3.40	3.10	3.10	3.10	3.10	3.10
12 month ave earnings	5.80	5.70	5.50	5.20	4.70	4.20	3.70	3.50	3.30	3.30	3.30	3.30	3.30
5 yr PWLB	5.00	4.90	4.80	4.70	4.40	4.20	4.00	3.80	3.70	3.60	3.50	3.50	3.50
10 yr PWLB	5.10	5.00	4.80	4.70	4.40	4.20	4.00	3.80	3.70	3.70	3.60	3.60	3.50
25 yr PWLB	5.50	5.30	5.10	4.90	4.70	4.50	4.30	4.20	4.10	4.10	4.00	4.00	4.00
50 yr PWLB	5.30	5.10	4.90	4.70	4.50	4.30	4.10	4.00	3.90	3.90	3.80	3.80	3.80

BALANCE SHEET POSITION

External Borrowing

12. Table 3 below shows that as at 31 December, the Council had external borrowing of £206.871m, of which £158.631m relates to the Housing Revenue Account (HRA). In the first three months of the year the Council has not completed any borrowing or repayments. The next repayment of maturing loan

totals £2.5m and is due in September 2024. Currently there are no proposals to borrow in the current financial year.

Table 3

	Actual	Actual	Forecast	TMSS Forecast	Revised Forecast
Long Term Borrowing	31-Mar-23	30-Sep-23	31-Dec-23	31-Mar-24	31-Mar-24
	£000	£000	£000	£000	£000
Public Works Loan Board	205,648	201,648	201,648	201,648	201,648
Money Market	5,000	5,000	5,000	5,000	5,000
3% Stock (Perpetually irredeemable)	499	467	133	467	133
Other financial intermediaries (Salix)	131	105	79	79	79
Corporate Bonds and External Mortgages	11	11	11	11	11
Total	211,288	207,231	206,871	207,205	206,871

Capital Expenditure

13. The 2023/24 capital programme budgets were approved as part of the budget report to full Council on 21 February 2023. The 30th November revised budget was used in the draft 2024/25 Treasury Management Strategy.

Table 4

	2023/24 Original	2023/24 Revised	2023/24 Revised
	Budget	Budget Q6	Budget Nov-23
	£000	£000	£000
General Fund capital expenditure	25,595	20,840	20,354
General Fund capital loans	3,000	1,000	1,000
HRA	35,656	33,544	33,247
Capital Expenditure	64,251	55,384	54,601

Financing – Nov-23	£'000
Capital receipts	1,043
Capital receipts (ringfenced)	0
Retained "one for one" RTB receipts	6,267
Major repairs reserve	20,250
Contributions and grants	13,566
Revenue contribution	5,823
Revenue contribution from earmarked reserves	43
Greater Norwich growth partnership	533
Community infrastructure levy	1,256
S106	876
Total	49,657
Borrowing need for the year	4,944
Total Financing	54,601

Capital Financing Requirement (CFR)

14. In 2023/24, the Council applied General Fund capital receipts against its Capital Financing Requirement following a review by the Council's Treasury Management advisors. This approach together with the recommended policy changes to the MRP policy has reduced the MRP charge and used borrowing as replacement funding source. Overall, this approach has delivered financial benefits and matched longer life assets against borrowing.

Table 5

	2023/24	2023/24
	Original Estimate	Revised Estimate Dec-23
	£000	£000
Opening General Fund CFR	112,652	112,112
Movement in General Fund CFR	3,384	(20,814)
Closing General Fund CFR	116,036	91,298
Movement in CFR represented by:		
Borrowing need (Incl. LHL loan requirement)	3,000	4,944
Loan repayment	(16)	(56)
Appropriations		
Less MRP and other financing adj.	400	(25,702)
Movement in General Fund CFR	3,384	(20,814)
Opening HRA Fund CFR	208,533	208,532
Movement in HRA CFR	690	0
Closing HRA CFR	209,223	208,532
TOTAL CFR	325,259	299,831

Prudential Indicators relating to Borrowing Activity

- 15. There has been no new borrowing activity to 31st December and there are no plans to borrow for the remainder of 2023/24.
- 16. Authorised Limit This represents the legal limit beyond which borrowing is prohibited and needs to be set and revised by Council. It reflects the level of external borrowing which, while not desired, could be afforded in the short term, but is not sustainable in the longer term. The limit represents the CFR (assumed fully funded by borrowing) plus a margin to accommodate any unplanned adverse cash flow movements. This is the statutory limit determined under section 3 (1) of the Local Government Act 2003. The authorised limit has not been breached; Table 3 above indicates that the level of external borrowing at 31st December 2023 was £207m, is estimated to remain around the same level by March 2024 and is well within the authorised limit in Table 6.

Table 6

Prudential Indicator	2023/24
	£000
Original Authorised Limit for external debt in TMS	355,259
Revised Authorised Limit for external debt	329,831

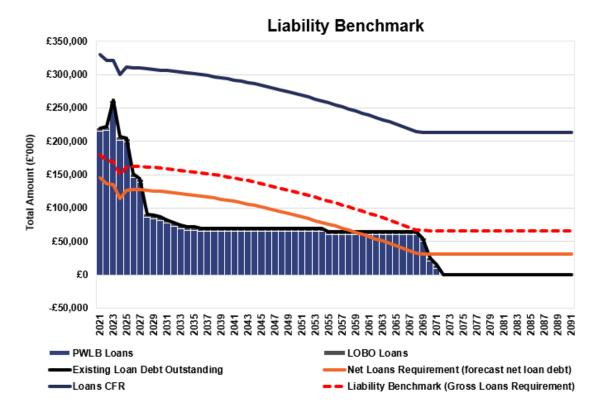
17. Operational Boundary – This indicator is based on the probable external debt during the year; it is set deliberately lower than the authorised limit. This limit acts as an early warning indicator should borrowing be approaching the Authorised Limit. This limit may be breached on occasion under normal circumstances, but sustained or regular breaches should trigger a review of borrowing levels. The operational boundary has not been breached and current external borrowing is well below the Operational Boundary.

Table 7

Prudential Indicator	2023/24
	£000
Original Operational boundary for external debt in TMS	325,259
Revised Operational boundary for external debt	299,831

18. Liability Benchmark - CIPFA introduced the liability benchmark as a new Prudential Indicator for 2023/24. The liability benchmark is a projection of the amount of loan debt outstanding that the authority needs each year into the future to fund its existing debt liabilities, planned prudential borrowing and other cash flows. Chart 1 below shows the Benchmark if no additional borrowing is taken over the maturity of all loans. The chart shows the Council's existing outstanding loan debt in the blue and grey bars bordered by the black line. The dark blue line which shows the Loans CFR. The Orange line shows the net outstanding loan position after deducting treasury management investments. The red dotted line is the Liability Benchmark (Gross Loan requirement) which is net loans plus a liquidity allowance. The liability Benchmark is significantly below the CFR demonstrating the Councils under borrowed and internally borrowed position.

Chart 1



Minimum Revenue Provision Policy (MRP)

19. The Councils MRP policy has been revised and details of the changes were report to the Treasury Management Committee in November as part of the Mid-Year Review report. There are no revisions to the policy to report in the 3rd Quarter.

Consultation

20. The report is the Quarter 3 position statement for Treasury Management activity for 2023/24. The report was considered by the newly formed Treasury Management Committee who noted and endorsed the report for consideration at Cabinet and Council.

Implications

Financial and Resources

21. Any decision to reduce or increase resources or alternatively increase income must be made within the context of the council's stated priorities, as set out in its Corporate Plan and Budget. This report is for information only and there are no proposals in this report that would reduce or increase resources.

Legal

- 22. The Council must have regard to the provisions of the Treasury Management code of practice when undertaking and reporting on its treasury activities. The requirement for Council to approve its Treasury Management Strategy and to receive reports, on its treasury management performance, are requirements of the Code of Practice.
- 23. The mid-year report must set out performance against the approved Prudential Indicators and any breaches of them.

Statutory Considerations

Consideration	Details of any implications and proposed measures to address:
Equality and Diversity	None
Health, Social and Economic Impact	None
Crime and Disorder	None
Children and Adults Safeguarding	None
Environmental Impact	Sustainable investment products are an area of growth in the market. These options will be considered where the investments are in line with approved Treasury Management Strategy. Security, liquidity and yield remain the cornerstones of the Treasury Management Strategy, and it is vital that all investments
	continue to ensure the security of council funds as a priority and remain compatible with the risk appetite of the council and its cash flow requirements.

Risk Management

24. Managing risk is a major part of treasury management activity. All the limits and indicators in place to reduce the level of risk have been adhered to so that risks are at an acceptable level as in the treasury management strategy.

Risk	Consequence	Controls Required
Future interest rate changes can offer both opportunity and risk. Cashflow requirements are know to avoid the need for unplanned borrowing or overdraft facilities to meet expenses as they fall due.	Future loan interest rate changes need to be assessed against the cost of borrowing and the council's ability to fund expenditure from its own cashflows (internal borrowing). Investment rates offer an opportunity to generate income in support of council priorities subject to the achievement of security and liquidity considerations.	To mitigate the risk, we will work closely with our treasury advisors to review interest rate forecasts to assess when we should borrow. Surplus cash for investing is only available on a short-term basis until required to meet ongoing or capital expenditures. The existence of reserves provides some longer-term opportunities to generate investment returns but must be undertaken alongside an assessment of risk and knowledge of the council's cashflow requirements.

Other Options Considered

25. No other options have been considered. The report is to inform the treasury management committee and the council of the treasury activity for the period 1 April 2023 to 31 December 2023.

Reasons for the decision/recommendation

26. To ensure the treasury management committee and Council are kept informed of treasury activity in line with the Financial Regulations.

Background papers: None

Appendices: None

Contact Officers:

Name: Robert Mayes

Telephone number: 01603 989648

Email address: robertmayes@norwich.gov.uk

Name: Caroline Knott

Telephone number: 01603 987615

Email address: carolineknott@norwich.gov.uk

Page	232	of	252
------	-----	----	-----





Committee name: Council

Committee date: 12/03/2024

Report title: Funding Approval for Three Carbon Reduction Projects

Portfolio: Councillor Hampton, Cabinet member for climate change

Report from: Interim executive director of major projects

Wards: All wards

OPEN PUBLIC ITEM

Purpose

This report advises the council on actions undertaken to deliver on the climate agenda. It keeps members appraised on the recently submitted bid to improve the energy efficiency of the Council's social housing stock. Also due to recent news of a successful solar panel bid and the identification of opportunities to obtain grant funding for an energy heat network business case, delegated authority is being sought to progress with the development of the business case during the pre-election period.

Recommendation:

Subject to Cabinet approval on 6 March 2024 to recommend that Council delegates authority to the council's Chief Finance (s151) Officer in consultation with the Cabinet portfolio holder for Resources, the following actions:

- a) Sign a memorandum of understanding (MoU) with the Department of Net Zero and Energy Security (DESNZ) to agree terms and conditions for Social Housing Decarbonisation funding up to a value of £3m.
- b) Increase the HRA Capital Programme by an amount equivalent to any DESNZ grant funding agreed plus the match funding element from the council, currently anticipated to be £2.7m.
- c) Increase the General Fund Capital Programme by £0.895m for the solar panel project on Riverside Leisure Centre and formally sign any related grant documentation for £0.520m. Note that the funding requirement from the council of £0.375m can be funded from borrowing.
- d) Apply and sign a grant application for heat networks feasibility and business case.

Noting, subject to approval on the 6 March 2024, that Cabinet delegated authority in consultation with the Portfolio holder for climate change the following actions:

e) to the Executive Director of Housing and Community Safety in combination with the Section 151 Officer to sign subsequent delivery contracts for the energy efficiency works on its social housing stock.

- f) to the Executive Director of Housing and Community Safety to sign subsequent delivery contracts for the solar panel project at Riverside Leisure.
- g) to the Chief Finance Officer to sign subsequent procurement contracts for the energy network items detailed within the report.

Policy framework

The council has five corporate priorities, which are:

- People live independently and well in a diverse and safe city.
- Norwich is a sustainable and healthy city.
- Norwich has the infrastructure and housing it needs to be a successful city.
- The city has an inclusive economy in which residents have equal opportunity to flourish.
- Norwich City Council is in good shape to serve the city.

This report meets the Norwich is a sustainable and healthy city corporate priority.

Background

- The Council has declared a climate emergency and has a clear carbon reduction commitment for its own activities and across the city. The council will also be developing detailed service plans behind the Corporate Plan policy strands that link to net zero over the coming months.
- 2. In the meantime, the council has been identifying opportunities where it is clear there will be a financial return at least covering cost or where the direction of travel on achieving net zero is already clear.
- 3. The three opportunities in this paper fit the overall corporate goal of targeting carbon reduction measures on its own activities.

Social Housing Stock Energy Efficiency Measures

- 4. Following the success of the council's Social Housing Decarbonisation Fund (SHDF) Wave 1 project and as part of the council's ongoing and ambitious programme to improve the energy efficiency of its own social housing stock, a bid for £2.5m of funding was submitted to the SHDF Wave 2.2 funding round at the end of January 2024. This includes proposed match funding of £2.7m from the HRA capital programme. The total project value is therefore provisionally £5.2m which is planned to be spent over a 24-month period.
- 5. To enable flexibility and given the possibility that the funder may offer a sum greater than the funding bid for, the request for delegated authority has been limited to £3m.
- 6. The bid will deliver 672 energy efficiency measures on 261 dwellings including external wall insulation, improved ventilation, solar PV and loft insulation. The improvements are focused on the council's least energy efficient properties constructed using the 'Wimpey no-fines' post war method of building, which results in high heat loss through walls.

- 7. The scheme supports residents by improving comfort, making homes healthier to live in and reducing energy bills, whilst at the same time reducing greenhouse gas emissions from our social housing stock.
- 8. The Council will not find out whether it has been successful in winning the funding until March 2024 therefore, due to the timing of the pre-election period, to accept the funds and progress the improvements in accordance with the proposed timetable officers have sought delegated authority to accept the funds and incorporate into the capital programme.

Solar Panels on Riverside Leisure Centre

- Officers have been proactively targeting grants that would meet its aspirations of reducing the carbon emissions attached to its own energy usage. A successful bid has been made to add solar panels at Riverside Leisure Centre.
- 10. It is anticipated that adding solar panels will reduce 33% in electricity usage and save 82kg CO₂ per annum.
- 11. The carbon emissions associated with the production and installation of solar PV systems, known as embodied carbon, are typically offset within 2 years of operation. Solar panels have a life span of 25-30 years or more and produce clean energy throughout their operational life. The emissions saved from using solar energy over this period outweighs the emissions produced during manufacturing and installation making them carbon negative.
- 12. The Council anticipates £53k of savings on operational (utility) costs before the capital financing costs of the scheme.
- 13. The full cost of the project is £895k for which the Council was successful in achieving £520k of grant, as the grant was not allowed to cover the cost of the canopy upon which the solar panels are situated. Additional council resources of £0.375m are therefore required to allow this proposal to proceed.

Heat Networks

- 14. It has long been identified that heat networks are a potential low carbon source of energy for Norwich. There are three specific opportunities in Norwich which will likely use large scale heat air pumps, although there are other options in the future such as waste heat from industrial processes.
- 15. It is important that the Council understands the financial opportunities so that it chooses the best delivery model, which maximises the benefit for the city, its residents and its taxpayers. During this process, there is the potential for the council to invest in the new infrastructure but that will be subject to future rigorous business cases.
- 16. There is a funding round that is anticipated to take place in June. Due to the timing of the elections (and pre-election period), to access these opportunities, the council is being asked to delegate authority to key officers to pursue these opportunities. The resultant business case will be brought back to Cabinet for future decisions.

Consultation

- 17. The social housing decarbonisation fund bid has been collaboratively developed across teams with relevant officers and members. Tenants of properties chosen for improvement will be consulted with as part of the project's delivery arrangements.
- 18. Heat networks will require extensive consultation with key stakeholders, including the county council, local residents and businesses. This would take place post award as part of the feasibility and business planning exercise.
- 19. Cabinet members will be consulted on the best route forward for Heat Network funding routes once more information is obtained and the business case completed.

Implications

Financial and resources

- 20.£2.7m of HRA resources would need to be earmarked for providing the match funding for this programme of expenditure. However, most of these energy efficiency measures are assumed to be pursued within the 30-year HRA Business Plan which includes assumptions around government funding and HRA resources to achieve EPC (C) and net zero for its housing stock. Earmarking those resources against this project is achievable within the overall business plan assumptions
- 21. The solar panel bid would have a net cost to the authority of £375k but will deliver estimated savings of £53k per year, it has a payback period of 7 years. Net of capital financing costs, it will deliver approximately £25k per year of additional savings on an on-going basis. This can be added to the MTFP, reducing the size of the savings gap.
- 22. The funding bid for a Heat Networks business case and options appraisals is intended to cover 75% cost of an external party undertaking the work. The council will be undertaking a procurement exercise to establish the most cost-effective option to pursue. At present, early indications are that the maximum cost to the council would be £200k and that would represent bidding for not just the feasibility analysis but a full business case. At this point those resources have not been identified and this must happen before the work is commissioned.

Legal

23. Council has authority to delegate the approval of key decisions to the s151 officer and other Directors to ensure that the projects can be progressed during the preelection period. Given the timeline of these projects it is not advisable to delay.

Statutory considerations

Equality and diversity	These projects could assist in the equitable
	access to heat in the long run, affordable access to sports facilities

Health, social and economic impact	The Social Housing Decarbonisation Grant will improve living conditions and health outcomes and reduce energy costs for tenants.	
Crime and disorder	N/A	
Children and adults safeguarding	N/A	
Environmental impact	As set out above.	

Risk management

Risk	Consequence	Controls required
Not targeting corporate plan outcomes and achieving net zero in line	Negatively affecting the reputation of the council.	The risk assessment should consider:
with the council	The council has less	the most efficient way to
deadlines.	resources to use for other activities and outcomes.	deliver council outcomes.
The council needs to manage the contracts carefully as they represent significant resources.		The council has adequate procurement and financial control mechanisms over its capital programme.
		The council should examine and pursue the most efficient grant arrangement for the heat networks.

Other options considered

24. The Council has considered letting commercial partners take the lead and meet all costs but this creates a risk of sub optimal outcomes for the city and residents and that the council gives away large commercial opportunities for no benefit.

Reasons for the decision/recommendation

25. The recommendation is to delegate the decisions to the relevant officers (in consultation with the relevant portfolio holders) due to the upcoming pre-election period interfering and/or delaying the projects and grant funding opportunities.

Background papers: None

Appendices: None

Contact officer: Environmental Strategy Manager

Name: Phil Hunt

Telephone number: 01603 987853

Email address: philhunt@norwich.gov.uk



If you would like this agenda in an alternative format, such as a larger or smaller font, audio or Braille, or in a different language, please contact the committee officer above.





Committee name: Council

Committee date: 12/03/2024

Report title: Adjustment to the 2024-2025 budget and capital programme.

Portfolio: Councillor Kendrick, Cabinet member for resources

Report from: Interim chief finance officer (S151)

Wards: Multiple wards

OPEN PUBLIC ITEM

Purpose

To consider approving adjustment to the 2024-2025 budget and capital programme.

Recommendation:

Subject to cabinet approval on 6 March 2024, it is recommended to approve an increase to the general fund capital programme of £0.585m in 2024/25, to provide the necessary funding for design, and feasibility work relating to the development pipeline.

Policy framework

The council has five corporate priorities, which are:

- People live independently and well in a diverse and safe city.
- Norwich is a sustainable and healthy city.
- Norwich has the infrastructure and housing it needs to be a successful city.
- The city has an inclusive economy in which residents have equal opportunity to flourish.
- Norwich City Council is in good shape to serve the city.

This report meets the 'Norwich has the infrastructure and housing it needs to be a successful city' corporate priority

This report addresses the following priority or action in the Corporate Plan

- Provide and encourage others to provide new homes, open spaces and infrastructure for residents
- Secure and manage funds from a range of sources to invest in the city

This report helps to meet the housing strategy, adopted policy of the Council

Background

- 1. At its meeting of 6 March 2024, cabinet will consider a report, entitled Development site pipeline. The recommendations to cabinet are:
 - 1) Note the progress on the development site pipeline work;
 - 2) Delegate the disposal of the assets listed within the exempt appendix to the executive director of development and city services, in consultation with the Section 151 officer and cabinet member for resources; and

To recommend to council:

- 3) The adjustment to the 2024/25 general fund capital programme, to fund further design, feasibility and infrastructure works to the sites detailed in the exempt appendix to the cabinet report.
- The detail of the work, these funds will allow, is included within the report and the associated exempt appendix, but will include further surveys, design and infrastructure works in order to aid business case development or to enhance asset value.
- 3. The works, once undertaken, will allow further decisions to be taken on the associated sites, which may include development by the council or disposal.

Consultation

4. Officers have consulted with cabinet members and scrutiny committee on the proposals to carry out further design, feasibility and infrastructure works to the proposed sites as detailed in the cabinet paper of 6 March 2024.

Implications

Financial and resources

- 5. Any decision to reduce or increase resources or alternatively increase income must be made within the context of the council's stated priorities, as set out in its Corporate Plan 2022-26 and budget.
- 6. The financial implications of approving the recommendations are an increase to the general fund capital programme of £0.585m in 2024/25.
- 7. It is proposed that the additional capital expenditure is funded initially from borrowing but may be recovered through future capital receipts.

Legal

8. Full details of the legal implications are included in the report to cabinet (Cabinet, 6 March 2024) "Development site pipeline" and the associated exempt appendix.

Statutory considerations

Consideration	Details of any implications and proposed measures to address:	
Equality and diversity	No implications	
Health, social and economic impact	The feasibility work will allow further decisions to be taken regarding disposal or development of assets including new employment and housing sites.	
	The provision of homes and employment opportunities will provide construction opportunities for local contractors, supported by local suppliers, and will generate additional local spending for the benefit of the wider economy. Providing more housing and employment sites is important in supporting sustainable economic growth and prosperity	
Crime and disorder	No implications	
Children and adults safeguarding	No implications	
Environmental impact	Any new homes or employment uses will be designed to achieve high sustainability standards to ensure they are future proof against further changes to building regulations.	

Risk management

9. Full details of all risk management implications are included in the report to cabinet (Cabinet, 6 March 2024) "Development site pipeline" and the associated exempt appendix.

Other options considered

10. Full details of all options considered are included in the report to cabinet (Cabinet, 6 March 2024) "Development site pipeline' and the associated exempt appendix.

Reasons for the decision/recommendation

11. To provide the financial budget for further design and feasibility work to allow business case development for development pipeline sites.

Background papers: None

Appendices: None

Contact officer:

Name: Andrew Turnbull

Telephone number: 01603 989607

Email address: andrewturnbull@norwich.gov.uk



If you would like this agenda in an alternative format, such as a larger or smaller font, audio or Braille, or in a different language, please contact the committee officer above.

Item 12(a)

12 March 2024

Subject: Scrap CIL ECR for private developers

Proposer: Councillor Davis

Seconder: Councillor Stutely

This council notes:

1) In Greater Norwich we have adopted a unique arrangement. Once the amount for neighbourhood CIL and an administration fee is deducted, the remaining balance is transferred to a 'shared pool' called the Infrastructure Investment Fund (IIF)

- 2) This pooling process simplifies the delivery of cross border projects where the benefits can be realised by residents in multiple districts
- 3) Four infrastructure types are eligible to apply to the IIF for funding: transport, education, green infrastructure, and community facilities
- 4) The grant of ECR for phase 1 and phase 2 Anglia Square development relieves the developer from payments of CIL, amounting to £2,162,419 (after Social Housing Relief). This amount if paid would be distributed as follows: • CIL Administration (5%): £108,125 • Neighbourhood Community Infrastructure (NCIL)(15%): £324,322 • Greater Norwich Growth Board Pooled (80%): £1,729,702
- 5) The 2023/24 neighbourhood CIL across the city is £275,000 neighbourhood CIL contributions from phases 1 and 2 of Anglia Square would have been £324,322; more than doubling the budget available to the council.
- 6) This council **RESOLVES** to ask cabinet to:
 - a) Scrap the CIL ECR policy for private developers
 - b) Continue to allow CIL ECR for charitable and/or social housing relief claims
 - c) Inform charities/ social housing providers of ECR and how to apply; and
 - d) Continue to allow ECR for self-builds and residential annexes.

Page	244	of 252	
------	-----	--------	--

Item 12(b)

12 March 2024

Subject: Multi-faith working

Proposer: Councillor Jones

Seconder: Councillor Padda

Norwich has a proud and positive history of welcoming people to the city, which also includes creating an environment in which people of all faiths can practice without fear or persecution. As far back as the 14th century, Norwich became home to those fleeing religious persecution and today as a City of Sanctuary we are proud to continue to welcome those escaping persecution.

But sadly, recent years has seen a rise of politics of the hate, with far-right groups fuelling fear. We must take every opportunity to challenge this within our city, celebrating the benefits that come from diversity and the important role different faiths play in our city.

Religious or faith-based hatred is one of the most common motivations for hate crimes in the UK. As recent as 2022/23 religious hate crime reported to the police has more than doubled. As hate crimes increase and religious divisions heighten, there has never been a more important time to ensure that we elected members are listening and responding to all faith groups in our city.

There is no space for hate crime of any form in our city and as elected members and leaders in our community, it is crucial that we reject this in all forms. As elected representatives, we should actively engage in promoting community cohesion and engaging inclusively with all faith groups in our city and in doing so, gaining a better understanding of the challenges they face.

Council RESOLVES to

- 1) Invite representatives of the city's diverse faith groups to a multi-faith working group to collaborate with the council on:
 - a) supporting its engagement with members of faith groups throughout the city
 - b) better understanding the challenges faced by faith communities in our city.
 - c) promoting community cohesion across the city

- 2) Work collaboratively with religious or faith representatives to explore opportunities to support and share the celebration of faith-based festivals, recognising the diversity of faith groups in the city and their contribution.
- 3) To explore other forums where the city council can engage with all faiths in the city and continue to work with local faith partners, networks, and forums, aligning this with our Equality, Diversity and Inclusivity Action Plan when next agreed by the council.

Item 12(d)

12 March 2024

Subject: Democratic models of governance

Proposer: Councillor Stutely

Seconder: Councillor Catt

This council notes that:

1) Under Norwich City Council's current 'Leader and Cabinet' model, Council is responsible for some decisions and the Executive (the collective term for the Leader, the Cabinet and Cabinet Members) is responsible for others. While the Executive is accountable to Council, it does not act under delegated authority from it, and it is not the case that Council could choose to take the decisions itself which are in practice taken by the Executive.

- 2) In a Committee System, there is no Executive. There is still a Leader, elected by Council in the same way as in the Leader and Cabinet model, but they do not have executive powers. There is no Cabinet and no Cabinet Members, and thus decision-making by individual councillors is restricted.
- 3) Instead, all decisions are in principle taken by Council, but in practice the decisions which, in this Council's current model are taken by the Executive, are in a Committee System taken by politically-balanced Service Committees operating under delegated authority from Council. These Service Committees are generally thematically based, with each committee being responsible for a range of issues and/or a range of council services.
- 4) In most models there is one additional committee, often known as the Policy and Resources Committee, whose membership usually includes senior councillors from each political group and often the financial lead councillors for each political group. This committee differs from a Cabinet primarily in that it is politically balanced, but also in that it is the 'first among equals' in relation to the other committees, which typically retain broad decision-making autonomy.
- 5) It is important to bear in mind that the changes being considered only affect the way that decisions currently taken by Cabinet or Cabinet Members are made. Regulatory Committees such as Planning, Licensing, Audit and Standards, which are all committees of the Council rather than of the Executive, would be unaffected.
- 6) The role of Full Council would in practice also remain unchanged. Council is currently responsible for agreeing the overarching policy and budget frameworks which the Executive proposes to it and within which the Executive then has to

- operate, and this would be the same under a committee system. The framework would be proposed to Council by one or more service committees, and once it was adopted, all service committees would take their decisions in accordance with it.
- 7) The Scrutiny Committee is an essential component of the Leader and Cabinet model, intended to provide Council at large with a mechanism for holding the Executive to account for its decision-making. Within a committee model, Scrutiny is usually embedded into the work of individual committees, with each committee responsible for monitoring budgets and performance relating to its functions. In addition, members of the committee could highlight areas of concern and request reports on issues relating to their functions.

This council believes that:

- 8) In a Council under No Overall Control, a Coalition, or with a slim majority administration, the committee system provides democratic engagement and accountability for elected members from all political groups.
- 9) Further benefits of adopting a committee style of governance are, predominantly:
 - a) Increased involvement of all elected members in decision-making;
 - b) Politically proportional decision-making across all committees;
 - c) Returning more decision-making power to the Full Council;
 - d) More regular and focused scrutiny of decision-making and implementation of Council policy

This council **RESOLVES** to:

- 10) Support the adoption, at the earliest opportunity, of a Committee System of Governance.
- 11) Examine the options for a more democratically representative Committee System via a report to the Constitution Working Party by August 2024, including risk, resource, inclusivity, and environmental implications.
- 12) Ensure full implementation of the new system at the Council's AGM in May 2025, with the establishment of a Committee Model Working Group of Councillors to hear from experts and stakeholders about how this system will work.
- 13) Ensure the 2024/25 Constitution Working Party and the new Committee Model Working Group are politically balanced with representatives from all political groups.
- 14) Examine the options for the establishment of a Housing Scrutiny Committee to scrutinise the housing and homelessness service under this Council, via a report to the Constitution Working Party by August 2024. The Committee should not only consist of councillors, but also elected tenant and leaseholder representatives. This Committee would exercise similar powers to the current Scrutiny Committee, and would replace the current Tenant Involvement Panel and Annual Review Group.

Item 12(e)

12 March 2024

Subject: Norwich Nature Networks

Proposer: Councillor Champion

Seconder: Councillor Fox

The ecological crisis represents one of the most significant existential threats that humanity has faced since the dawn of civilisation. Current rates of extinction may be 1,000 times greater than global natural background levels; it is imperative that addressing this is treated as the emergency that it is, and that bureaucracy not be allowed to hinder immediate action. The UK has lost half of its biodiversity, and without action one in six species are at risk of being lost from Great Britian.

Biodiversity loss is a systematic challenge and demonstrates our failure as human species to live within the planetary boundaries. To address this challenge Norwich City Council introduced the Biodiversity Strategy, which aims to create a city where biodiversity can sustainably recover and thrive, halt species decline and increase species diversity and abundance by 2030 or sooner. The council's commitment to lead and coordinate nature recovery in the city is an important step and this motion aims to support and enhance this work. It is imperative that the council's expands its capacity to follow through with these aims as a matter of urgency.

For nature to recover, as outlined by the Biodiversity Strategy, we need 25% of the population – 1 in 4 people – to visibly act, which would create a social 'tipping point', where the majority will follow. As the strategy states, "opportunities to create stepping stones within the network will be sought in the form of smaller green spaces in the built environment, such as residents' gardens, on a voluntary basis. As such, there is a need to increase inclusiveness of decision making, to foster an enabling environment for local participation, and to be more effective in the communication of these goals.

There are significant citizen science initiatives that would both benefit the local environment, and the ecological literacy of our citizens. By taking a leading role in communicating these initiatives, the council would enhance it's understanding of the levels of biodiversity within the city and identify areas and measures to increase these levels. One of main ways in which the Council can help publicise these initiatives is by becoming more proactive in it's use of its publications and social media channels to generate interest and to increase participation and impact.

Council notes:

- Norwich City Council acknowledges the Climate and Ecological emergencies, with the establishment of the Climate and environmental emergency executive panel, and as such there is a need for urgency on matters relating to biodiversity and climate resilience in Norwich.
- 2) That the city council, as noted in the Biodiversity Strategy of 2022, "has an important leadership role to play as an anchor institution in creating sustainable communities where biodiversity can thrive".
- 3) The strategy also notes that "in order to maintain and improve biodiversity across the city, action will need to be taken at every level, from individuals to large organisations, and from gardens to road verges and our green spaces, to our industrial estates and new developments".
- 4) Further to this, the biodiversity strategy also references educational benefits.

Council **RESOLVES** to:

- 5) Inform, enable and support residents to participate in the already stated goals of the biodiversity strategy.
- 6) Publish, in every Citizen Magazine, information on activities beyond the council's own work about local wildlife, conservation and other environmental events
- 7) Publish a minimum of two social media posts a month from Council channels on nature and conservation initiatives in the city, in addition to publishing posts celebrating environmental awareness days.
- 8) Create a page on the Council's website, accessible from the Council's Home Page, with information packs on environmental topics in the city, a glossary to improve resident's ecological literacy, and an assessment of the impact of biodiversity loss and climate change impact on Norwich, informed by panels such as the CEEEP committee.
- 9) To identify, once the Biodiversity Strategy Officer has been recruited, potential areas of the city for nature recovery purposes that are unsuitable for commercial development, with a view to establishing interconnected nature corridors across the city building on the evidence provided in the Biodiversity Baseline Survey, and to undertake further work to understand initial and ongoing resource requirements to develop these.
- 10) Advertise the newly created Biodiversity Strategy Officer role by the end of April.

Page 2	51 of	252
--------	-------	-----