Report to Planning applications committee

Item

8 November 2018

Report of Head of Planning Services

Subject Application no 18/01104/F – 2 Quebec Road,

Norwich, NR1 4AU

Reason for

referral

Objections



Ward	Thorpe Hamlet
Case officer	Lara Emerson -laraemerson@norwich.gov.uk

Development proposal						
Single storey side and rear ex	tension.					
Representations - original scheme (July 2018)						
Object	Comment	Support				
5	0	18				
Representations - revised scheme (October 2018)						
Object	Comment	Support				
3	0	3				

Main issues	Key considerations
Design & heritage	Height, scale, form & architectural details. Impact on
1. Design & nemage	conservation area.
2. Amenity	Loss of light, outlook and privacy.
Expiry date	14 November 2018 (extended from 17 September 2018)
Recommendation	Approve



© Crown Copyright and database right 2018. Ordnance Survey 100019747.

Planning Application No 18/01104/F

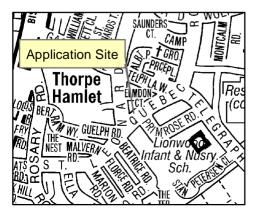
2 Quebec Road

Site Address

Scale 1:500







The site and surroundings

- 1. The property is a detached residential dwelling which has been significantly modified and refurbished over recent years.
- 2. The surrounding properties are large detached residential dwellings set well back from the road.
- 3. The property is located on a hill so that properties to the west are on lower ground and properties to the east are on higher ground. The driveway of the subject property is a steep slope so that the property is on much higher ground than the street.

Constraints

4. The site sits on the edge of the Thorpe Hamlet Conservation Area and the neighbouring property, 30a St Leonards Road, is locally listed.

Relevant planning history

Ref	Proposal	Decision	Date
14/01607/F	Replacement roof to rear extension	APPR	11/12/2014
17/00095/F	Enlargement of side extension and replacement roof	APPR	03/03/2017

The proposal

- 5. Retrospective permission for a single storey side extension with pitched roof, front terrace and rear projection.
- 6. Following the grant of planning permission for works to the existing side extension in 2017 (17/00095/F), the development was carried out, but not in accordance with the approved plans. Officers identified that the extension had been built 1m higher than approved, the fenestration and terrace were larger than those approved and a rear extension had been added. The applicant initially put in an application to regularise the as-built extension but following negotiations, some amendments have been made to the proposed plans (reduction of bargeboard, removal of ornamental ridge detailing and changes to the terrace balustrades).

Representations

- 7. The application was first advertised on site and in the press in July 2018. Adjacent and neighbouring properties were also notified in writing. Following the submission of revised plans, an additional public consultation was carried out in October 2018.
- 8. Representations are available to view http://planning.norwich.gov.uk/online-applications/ by entering the application number unless they were made by letter and contain personal details.

Representations - original scheme (July 2018)						
Object	Comment	Support				
5 (including 1 from the						
Norwich Society)		40				
All outside	0	18				
consultation period						
Issues	Response					
Overdevelopment		See Main Issue 1: Design				
Loss of light, outlook and privi	See Main Issue 2: Amenity					
Concern that this could becor	ne a second dwelling	See Main Issue 2: Amenity				
The extension dominates the	main property	See Main Issue 1: Design				
Allowing this retrospective pla	The application should be					
make a mockery of the planni	ng process	judged on its merits				
The applicant has caused cor	Not the subject of this					
		planning application				
Not in keeping with the conse	rvation area	See Main Issue 1: Design				
Loss of view		Not a material planning				
Edda di view		consideration				
-	ations - revised scheme (Oc	1				
Object	Comment	Support				
5	0	3				
4 inside the						
consultation period						
1 outside		_				
Issues	Response					
The proposed plans still read	See Main Issue 1: Design					
Incrementally, the owners have	The application should be					
would not have been allowed	judged on its merits					
submitted as one complete so						
Harm to the conservation are	See Main Issue 1: Design					
New trees are being planted v	Not the subject of this					
]	planning application					

Consultation responses

9. Consultation responses are summarised below the full responses are available to view at http://planning.norwich.gov.uk/online-applications/ by entering the application number.

Design and Conservation

- 10. NB: These comments relate only to the 'as-built' plans which were initially submitted. They have been used as a tool in the negotiations. We have not received comments on the amended plans.
- 11. Local policy requires developers to consider height, scale, massing and form within new development to ensure that extensions and/or alterations to existing buildings are not dominant or incongruous. The proposed is contrary to this policy due to its overall height and scale, which results in an insensitively designed extension. This is further exacerbated by the following design/architectural features of the 'extension':

- a) Oversized barge boards which are not in keeping with the proportions of the host building, or indeed the extension itself,
- b) Front terrace which is too 'high' up the front of the extension and is thus the dominant feature when the property is approached/viewed,
- c) Front door which is oversized for the extension and thus reads as the principal entrance,
- d) Steps up to the front door which are oversized and too 'high' up the front of the extension,
- e) Timber posts which are incorrectly proportioned for the extension and thus distract from the overall aesthetic
- 12. All of the above has resulted in an alteration to the host building which does not read as an extension, but instead appears as a separate infill property.
- 13. It would be preferable if the issues raised above were addressed, but I doubt whether these alterations alone would increase the appropriateness of the extension. In order for the extension to be compliant with local and national policy I strongly recommend that it would be preferable for the ground floor of the extension to be lower than the ground floor of the host and that the overall height of the extension should not exceed the eaves level of the host building.

Assessment of planning considerations

Relevant development plan policies

- 14. Joint Core Strategy for Broadland, Norwich and South Norfolk adopted March 2011 amendments adopted January 2014 (JCS)
 - JCS2 Promoting good design
- 15. Norwich Development Management Policies Local Plan adopted December 2014 (DM Plan)
 - DM1 Achieving and delivering sustainable development
 - DM2 Ensuring satisfactory living and working conditions
 - DM3 Delivering high quality design
 - DM9 Safeguarding Norwich's heritage

Other material considerations

- 16. Relevant sections of the National Planning Policy Framework 2018 (NPPF)
 - Section 12: Achieving well-designed places
 - Section 16: Conserving and enhancing the historic environment

Case Assessment

17. Planning law requires that applications for planning permission must be determined in accordance with the development plan unless material considerations indicate otherwise. Relevant development plan polices are detailed above. Material considerations include policies in the National Planning Policy Framework (NPPF), the council's standing duties, other policy documents and guidance detailed above

and any other matters referred to specifically in the assessment below. The following paragraphs provide an assessment of the main planning issues in this case against relevant policies and material considerations.

Main issue 1: Design & heritage

- 18. Key policies and NPPF paragraphs JCS2, DM3, DM9, NPPF Sections 12 & 16.
- 19. The plans approved under 17/00095/F are a material planning consideration in this case. The principle of a dual pitched roof side extension has been established.
- 20. It should be acknowledged that the built height of the side extension exceeds that which would normally be deemed appropriate for a side extension. Specifically, the ridge height exceeds the eaves height of the main dwelling. However, changes to the 'as-built' design (listed below) have reduced the dominance of the side extension to a point at which the design and impact on the conservation area are considered acceptable.
 - The oversized bargeboard has been reduced in size and dropped below the ridge line to reduce its impact
 - b) The ornamental ridge detail has been removed to reduce the apparent height of the extension
 - c) The timber posts of the hand rails and balustrades to the terrace have been halved in size and the wooden spindles have been replaced with steel tension wires to reduce the prominence of the terrace and the steps and to allow the property's main entrance to stand out.
- 21. The rear extension has no visual impact on the property or the surrounding conservation area.

Main issue 2: Amenity

- 22. Key policies and NPPF paragraphs DM2, NPPF Section 12.
- 23. The amendments to the approved extension make little difference to the impact on the sunlight, daylight, privacy or outlook of neighbouring properties. The impact on amenity is considered acceptable. Ample external amenity space is retained for the subject property.
- 24. A number of objections have raised concerns about the extension being turned into a separate dwelling. This subdivision would require planning consent, but to make it clear an informative is recommended which would clarify that there shall be no subdivision without planning permission.

Equalities and diversity issues

25. There are no significant equality or diversity issues.

Local finance considerations

26. Under Section 70(2) of the Town and Country Planning Act 1990 the council is required when determining planning applications to have regard to any local finance

considerations, so far as material to the application. Local finance considerations are defined as a government grant or the Community Infrastructure Levy. Whether or not a local finance consideration is material to a particular decision will depend on whether it could help to make the development acceptable in planning terms. It would not be appropriate to make a decision on the potential for the development to raise money for a local authority. In this case local finance considerations are not considered to be material to the case.

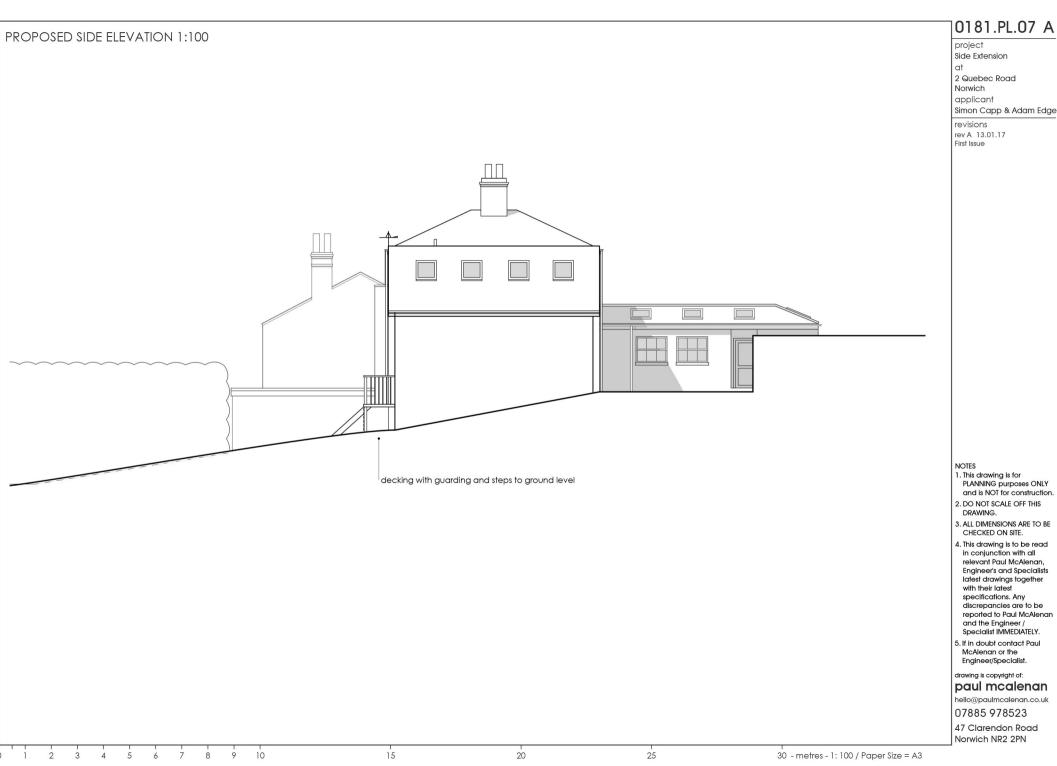
Conclusion

27. The development is in accordance with the requirements of the National Planning Policy Framework and the Development Plan, and it has been concluded that there are no material considerations that indicate it should be determined otherwise.

Recommendation

To approve application no. 18/01104/F - 2 Quebec Road, Norwich NR1 4AU and grant planning permission subject to the following conditions:

- 1. Standard time limit;
- 2. In accordance with plans;



0181.PL.07 A

Side Extension

2 Quebec Road Norwich

applicant

Simon Capp & Adam Edge

rev A 13.01.17

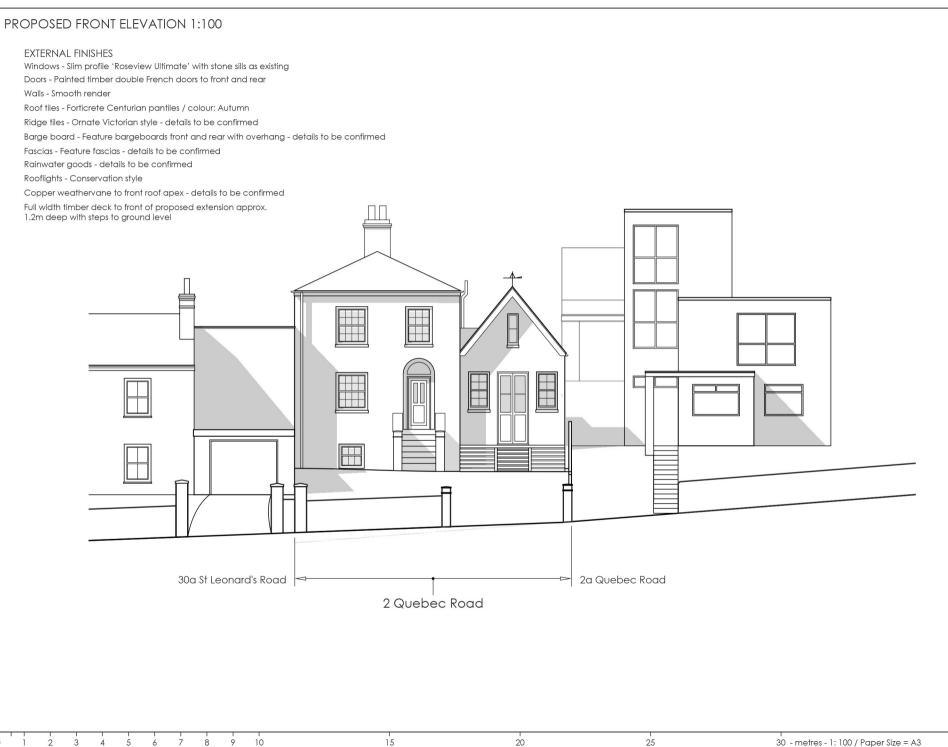
- This drawing is for
 PLANNING purposes ONLY and is NOT for construction.
- 2. DO NOT SCALE OFF THIS DRAWING.
- 3. ALL DIMENSIONS ARE TO BE CHECKED ON SITE.
- This drawing is to be read in conjunction with all relevant Paul McAlenan, Engineer's and Specialists latest drawings together with their latest specifications. Any discrepancies are to be
- 5. If in doubt contact Paul McAlenan or the Engineer/Specialist.

drawing is copyright of:

paul mcalenan hello@paulmcalenan.co.uk

07885 978523

47 Clarendon Road Norwich NR2 2PN



0181.PL.05 A

project

Side Extension

2 Quebec Road Norwich

applicant

Simon Capp & Adam Edge

revisions

rev A 13.01.17

rev A 13.01.1 First Issue

OTES

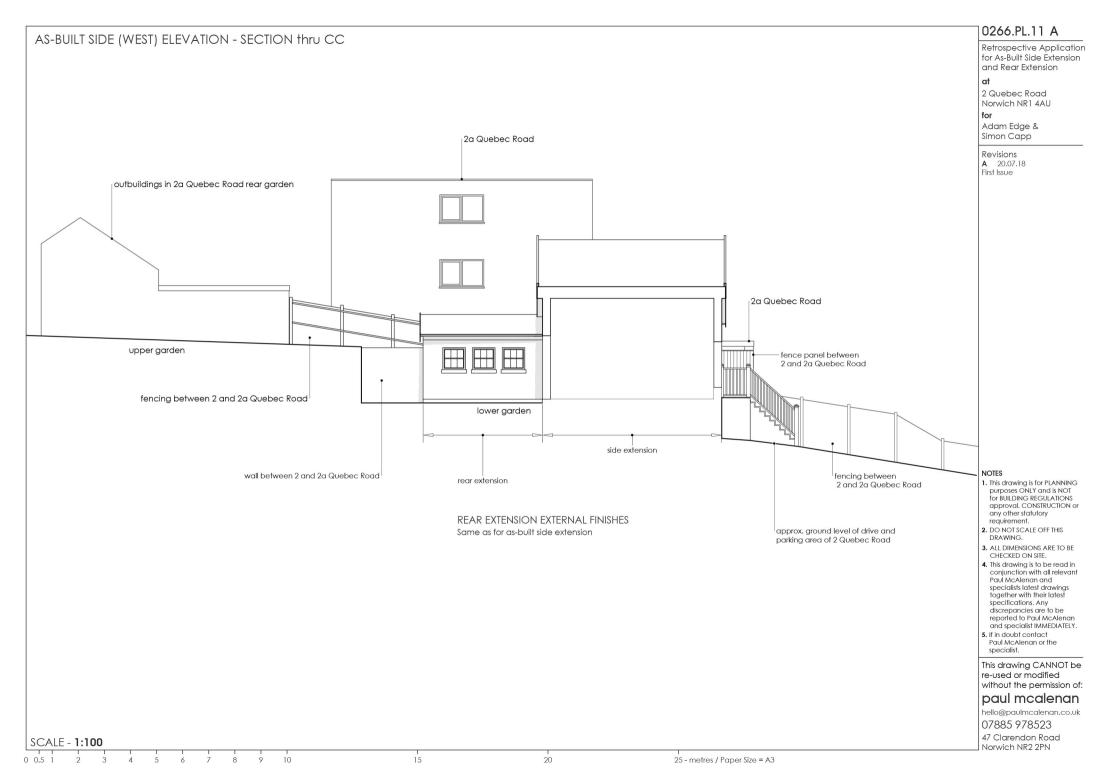
- This drawing is for
 PLANNING purposes ONLY
 and is NOT for construction.
- 2. DO NOT SCALE OFF THIS DRAWING.
- 3. ALL DIMENSIONS ARE TO BE CHECKED ON SITE.
- This drawing is to be read in conjunction with all relevant Paul McAlenan, Engineer's and Specialists latest drawings together with their latest specifications. Any discrepancies are to be reported to Paul McAlenan and the Engineer / Specialist IMMEDIATELY.
- If in doubt contact Paul McAlenan or the Engineer/Specialist.

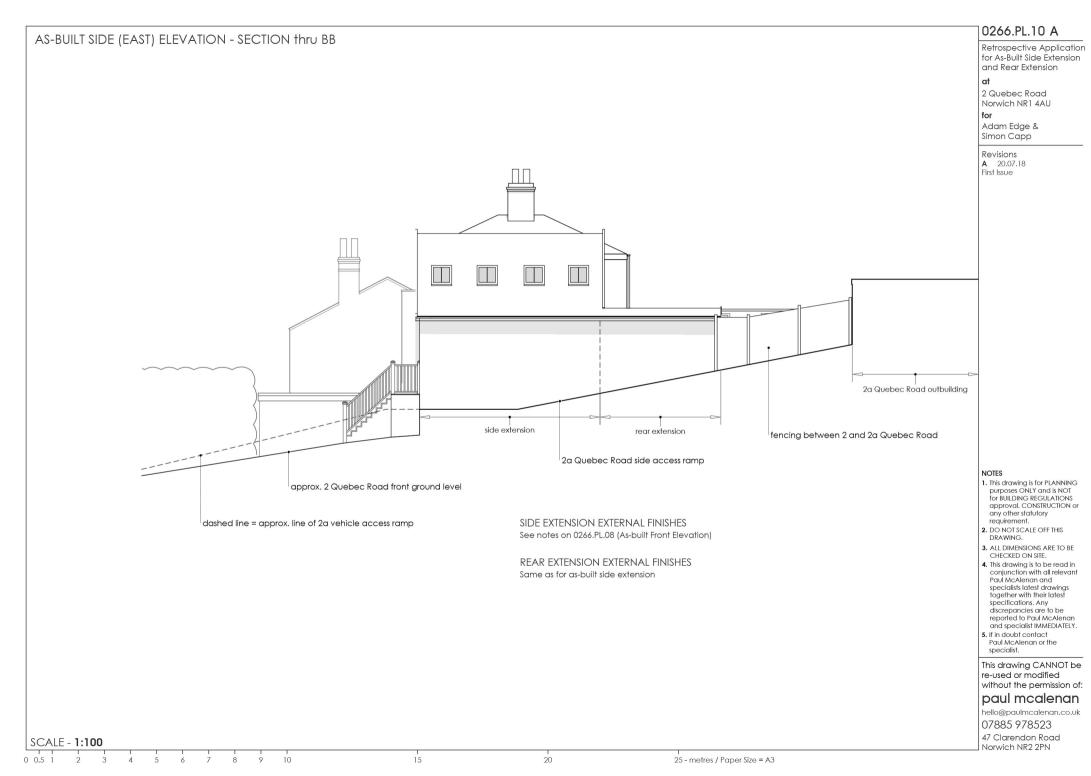
drawing is copyright of:

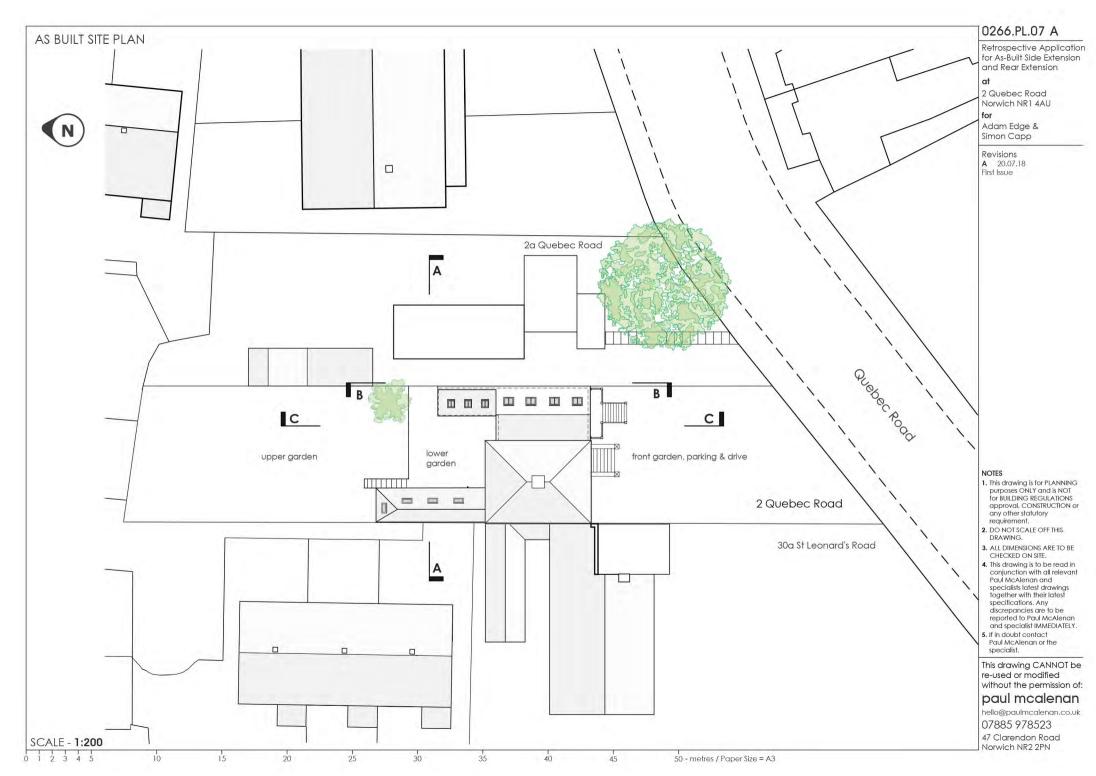
paul mcalenan
hello@paulmcalenan.co.uk

07885 978523

47 Clarendon Road Norwich NR2 2PN









0266.PL.08 A

Retrospective Application for As-Built Side Extension and Rear Extension

2 Quebec Road Norwich NR1 4AU

Adam Edge & Simon Capp

Revisions A 20.07.18 First Issue

- NOTES

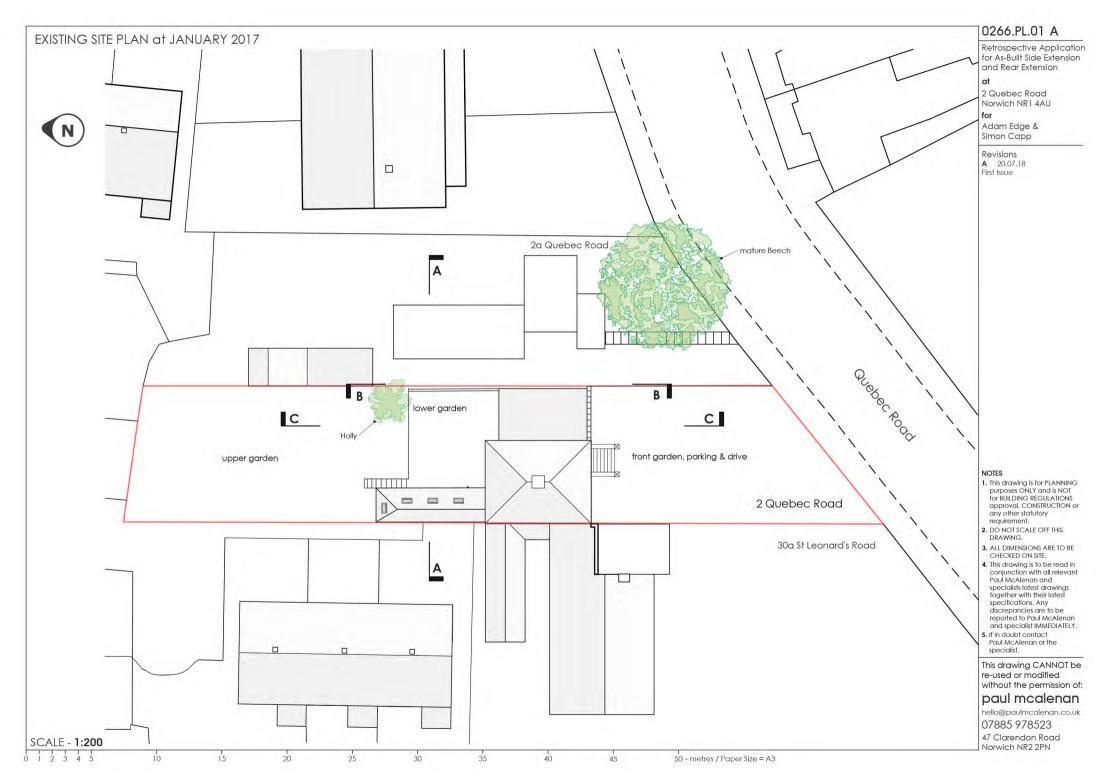
 1. This drawing is for PLANNING purposes ONLY and is NOT for BUILDING REGULATIONS approval. CONSTRUCTION or any other statutory requirement.
- 2. DO NOT SCALE OFF THIS DRAWING.
- 3. ALL DIMENSIONS ARE TO BE CHECKED ON SITE.
- 4. This drawing is to be read in conjunction with all relevant Paul McAlenan and specialists latest drawings together with their latest specifications. Any discrepancies are to be reported to Paul McAlenan and specialist IMMEDIATELY.
- 5. If in doubt contact Paul McAlenan or the specialist.

This drawing CANNOT be re-used or modified without the permission of:

paul mcalenan

hello@paulmcalenan.co.uk 07885 978523

47 Clarendon Road





0266.PL.02 A

Retrospective Application for As-Built Side Extension and Rear Extension

2 Quebec Road Norwich NR1 4AU

Adam Edge & Simon Capp

Revisions **A** 20.07.18 First Issue

- NOTES

 1. This drawing is for PLANNING purposes ONLY and is NOT for BUILDING REGULATIONS approval. CONSTRUCTION or any other statutory requirement.
- 2. DO NOT SCALE OFF THIS DRAWING.
- 3. ALL DIMENSIONS ARE TO BE CHECKED ON SITE.
- 4. This drawing is to be read in conjunction with all relevant Paul McAlenan and specialists latest drawings together with their latest specifications. Any discrepancies are to be reported to Paul McAlenan and specialist IMMEDIATELY.
- 5. If in doubt contact Paul McAlenan or the specialist.

This drawing CANNOT be re-used or modified without the permission of:

paul mcalenan

hello@paulmcalenan.co.uk 07885 978523

47 Clarendon Road Norwich NR2 2PN

