

Mousehold Heath Conservators

Date:Friday, 15 June 2018Time:14:00Venue:Mancroft room City Hall, St Peters Street, Norwich, NR2 1NH

Committee members:

For further information please contact:

Councillor Bradford Councillor Brociek-Coulton Councillor Button Councillor Kendrick Councillor Lubbock Councillor Maxwell Councillor Peek Councillor Price Councillor Price Councillor Sands (M) Clare Cohen, Mousehold Heath Defenders Matthew Davies, Norwich Fringe Project John Trevelyan, The Norwich Society Committee officer: Alex Hand t: (01603) 212459 e: <u>alexhand@norwich.gov.uk</u>

Democratic services City Hall Norwich NR2 1NH

www.norwich.gov.uk

Information for members of the public

Members of the public and the media have the right to attend meetings of full council, the cabinet and committees except where confidential information or exempt information is likely to be disclosed, and the meeting is therefore held in private.

For information about attending or speaking at meetings, please contact the committee officer above or refer to the council's website.



If you would like this agenda in an alternative format, such as a larger or smaller font, audio or Braille, or in a different language, please contact the committee officer above.

Agenda

Page nos

1	Appointment of chair To appoint the chair for the ensuing civic year	
2	Appointment of vice chair To appoint the vice chair for the ensuing civic year	
3	Apologies	
	To receive apologies for absence	
4	Public questions/petitions	
	To receive questions / petitions from the public.	
	Please note that all questions must be received by the committee officer detailed on the front of the agenda by 10am on Tuesday 12 March 2018.	
	Petitions must be received by the committee officer detailed on the front of the agenda by 10am on Thursday 14 March 2018.	
	For guidance on submitting public questions or petitions please see appendix 1 of the council's constutition.	
5	Declarations of interest	
	(Please note that it is the responsibility of individual members to declare an interest prior to the item if they arrive late for the meeting)	
6	Minutes To approve the accuracy of the minutes of the meeting held on 16 March 2018.	5 - 8
7	Mousehold Heath Conservators budget - Provisional outturn 2017-18 Purpose - To provide a provisional revenue and capital outturn position for the Mousehold Heath Conservators budgets 2017/18.	9 - 12
8	Mousehold Heath quarterly management update Purpose : To provide a quarterly update for the period 6 March to 7 June 2018, reporting activities on and relating to Mousehold Heath which contribute to the delivery of the management plan objectives.	13 - 16

9 Mousehold Heath Conservators annual report 2017-18 17 - 26 Purpose - To report on the work carried out on Mousehold Heath on behalf of the Mousehold Conservators for the period 1 April 2017 – 31 March 2018.

10Mousehold Heath management plan 2018-2028 progress27 - 172update

Purpose - To update the Mousehold Conservators on progress with the management plan and to provide a draft of the first four objectives of part two of plan.

Date of publication: Thursday, 07 June 2018



Minutes

Mousehold Heath Conservators

14:00 to 15:15

16 March 2018

Present: Councillor Maxwell (chair), Price (vice chair), Bradford, Brociek-Coulton, Kendrick, Lubbock, Packer and Raby, and Clare Cohen (Mousehold Heath Defenders), Matthew Davies (Norwich Fringe Project) and John Trevelyan (The Norwich Society)

Apologies: Councillor Sands (M)

1. Public Questions/Petitions

There were no public questions or petitions.

2. Declarations of interest

There were no declarations of interest.

3. Minutes

RESOLVED to approve the accuracy of the minutes of the meeting held on 19 January 2018.

4. Mousehold Budget Monitoring Statement – April to December 2017

The finance business partner (LGSS) presented the report. He advised the Conservators that the top line of the table in paragraph 5 should be corrected to 2017-18.

The vice chair commented on the capital position and said that the 10 year plan would identify where it should be used. A reserve was being built up. He said that the accounts showed accurate forecasting.

The service accountant explained that the forecasts did not take into account central services such as HR where the recharge was 33 per cent and would not necessarily result in an underspend. He pointed out that the charge for PC use had been reduced because the wardens were not office based staff and therefore did not require the same level of support.

RESOLVED to note the current budget monitoring position.

5. Mousehold Heath 2018-2028 Management Plan Review (progress update and development of part two of the plan)

The parks and open spaces manager presented the report and apologised that the purpose of the report had not been updated from a previous report and was to update the Conservators on the progress of the management plan review, consider the development of the 10 year strategy and consider a proposal to revise the timetable for implementation and extend the current management plan for one year. Members were also advised that agenda pages 23 to 40 had been included in error.

During discussion, the parks and open spaces manager answered questions. He said that he had discussed the list of strategic projects with the chair, vice chair and the wardens, and it would be unrealistic to try to deliver more than one project in any one year. Appendix A showed the year that each project would be "active". The review of formal and informal sports provision would take place in year one of the 10 year strategy. The review would inform any capital investment that needed to be made for both formal and informal sports provision on the heath. The tree safety inspection policy would be a risk based assessment of trees and could be used as evidence in court if someone was hurt or injured. This did not mean that where a tree was dead or dying it had to be removed if it was safe to leave it. The wardens monitored trees as part of the discharge of their duties.

The vice chair commented on the progress of the management review and commended the parks and open spaces manager and his team for their contribution to the review of the management plan. He welcomed the new approach and said that extending the implementation by 1 year would mean that they would be ready to commit to the 10 year strategy.

Discussion ensued on the strategic projects and the flexibility of the plan to move priorities from one year to the next. Some members were concerned about the practicality of the sports review in year 1 and that by not looking at interpretation until year 4, gave rise to concerns it would result in a piecemeal approach and result in a clutter of signs on the heath. The parks and open spaces manager explained the range of the interpretation strategy and said that it was set out in the project specifications. The formal and informal sports facilities review would need to consider a whole range of issues. The use of GIS mapping meant that pathways and defined routes for running or walking could be made available in pdf form for users of the heath. The chair pointed out that a map of the heath was included in the annual report. A member suggested that officers included links to the works of a local historian. Another member expressed concern that a new facility or sports activity might be agreed on in year 1 but not implemented until the interpretation strategy had been agreed in year 4. The vice chair said that the interpretation strategy would make the heath more inclusive with its activities and interpretation of history and other information.

A member said that she was pleased to see that the public toilet provision would be reviewed so early in the strategy as public conveniences were vital for users of the heath.

The chair said that she considered that the strategic projects listed in Appendix A were in the right order. The parks and open spaces manager responded to comments made by members. He explained that it was a realistic programme but

had some flexibility if it was necessary to bring forward a strategic project. The volunteer strategy was "active" in the plan for year 4. The current arrangements worked well and its position in the plan was not a reflection of the value that the council and the Conservators placed on the volunteers. However, should a problem arise and it was necessary to bring a strategic project forward it might be possible to move back another project. This could be the case for the Britannia car park or the car park resurfacing review. The programme would be reviewed annually and any changes subject to approval by the Conservators.

The chair thanked the members of the sub-group and officers for their hard work in putting together the 10 year management plan.

RESOLVED to:

- (1) note the progress to date:
- (2) approve the prioritised 10 year programme for large strategic and policy projects;
- (3) approve the revised timetable for the completion of the plan;
- (4) approve a one year extension of the current plan for the year 2018-19 based on the 2017-18 work programme.

6. Annual work programme 2018-19

The parks and open spaces manager presented the report and answered members' questions. This included confirmation that the maintenance of disabled access routes was part of the general maintenance of the heath and the Mousehold Heath wardens' patrols. As parks and open spaces manager he was aware of changes to legislation and best practice as applied to open spaces from journals and other sources. Matthew Davies represented the council on the Norfolk Biodiversity Partnership. Legislation for natural areas was different from parks. As an outcome of case law it might be necessary to review tree safety policy across all of the council's sites, including the heath.

RESOLVED to approve the draft work programme for 2018-19.

7. Mousehold Heath Quarterly Management Update 6 January to 5 March 2018

The parks and open spaces manager presented the report. Members' attention was drawn to the approach officers had taken during the cold weather to assist rough sleepers and homeless people, and that a total of 904 volunteer hours had been undertaken during the last quarter.

During discussion the vice chair commented on the application of the council's rough sleeping strategy and considered that it was a positive approach for the wardens to contact the council's single homeless and rough sleeper coordinator who could then assist rough sleepers to find accommodation. The chair said that she was concerned that as the summer approached there would be more campers on the heath.

RESOLVED to note the content of the report.

8. Committee Schedule 2018-19

RESOLVED to agree, subject to approval at the city council's annual council, the schedule of meetings for the civic year 2018-19, all meetings to be at 14:00 and held at City Hall:

Friday, 15 June 2018 Friday, 21 September 2018; Friday, 18 January 2019 Friday, 15 March 2019.

CHAIR

Report to	Mousehold Heath Conservators	ltem
	15 June 2018	
Report of	Chief finance officer (Section 151 Officer)	
Subject	Provisional Outturn 2017/18	

Purpose

To provide a provisional revenue and capital outturn position for the Mousehold Heath Conservators budgets 2017/18.

Recommendation

To note the provisional revenue and capital outturn positions.

Corporate and service priorities

The report helps to meet the corporate priority value for money services

Financial implications

The report states the provisional outturn position for Mousehold Heath Conservators, and the financial implications are discussed within the report.

Ward/s: Crome

Cabinet member: Councillor Kendrick - Resources

Contact officers

Vicki Reynolds (Service accountant)

01603 212493

Background documents

None

Report

- 1. Conservators approved a budget for financial year 2017/18 of £223,012 at their meeting of 20 January 2017. This equated to a precept of £221,293.
- 2. The Conservators have requested that budget reports be brought to their meetings on a regular basis. Appendix A details the provisional revenue outturn for Mousehold Heath as at the end of 2017/18, and comparison of the provisional outturn against the annual budget. Explanations for variances are given in paragraph 3 below.
- 3. The letters preceding the explanation below cross reference with the corresponding letter shown in Appendix A.
 - A. Depreciation is budgeted for but does not impact on balances, since it is reversed out of the revenue accounts.
- 4. Overall the budget report shows an underspend of £6,832 against the budget. However, in the calculation of the surplus or deficit attributable to Conservator's balances, the adjustments referred to above need to be applied to the actual expenditure & income of £217,232 incurred, leaving an underspend against the precept of £5,780.
- 5. The revenue surplus/deficit attributable to Conservators' balances can be summarised as:

Item	2017/18
	£
Net Revenue 2017/18	215,513
Less: Precept 2017/18	(221,293)
Surplus 2017/18	5,780

Balances

- 6. At their meeting of 21 June 2013, the Conservators' opted to take up the council's offer to spread a £28,077 pension deficit charge, incurred as a result of a contractor's failure, over ten years. The Conservators' balance will therefore be reduced by the amount of £2,808 (being the sixth of ten instalments) as well as the addition of the revenue surplus.
- 7. The impact of the revenue surplus and pension costs on the level of balances is therefore:

Item	2017/18
	£
Balance brought forward from 2016/17	(4,988)
Less: Revenue Surplus 2017/18	(5,780)
Less: Pension costs – 6 th of 10 instalments	2,808
Provisional balance c/f to 2018/19	(7,960)

- This level of balances is above the level of balances anticipated by Conservators when setting the precept for 2017/18 at their meeting of 20th January 2017.
- 9. Conservators may wish to review the 2017-18 work programme should they wish to reduce spend in the year and contribute to reserves.

Capital

10. The position on capital is as follows, with no spend incurred in 2017/18:

Item	£
Rangers House balance b/f	- £100,766
Balance of receipts c/f	- £100,766

Summary

- 11. The Conservators' financial position at the end of the 2017/18 financial year is consistent with the financial planning, budgets, and precept for 2017/18.
- 12. To maintain this position for the current and future financial years, Conservators will need to continue to monitor income and expenditure and ensure that the level of future precepts takes account of the need to maintain a prudent level of reserves, and the impact of the remaining instalments of the pension deficit costs.

404000	A		Year: 20		Period:	12 (1VIč
421020 I	Mousehol	d Heath Conservators		Citywide	Services	
pproved	Current		Budget To	Actual	Variance To	
Budget	Budget		Date	To Date	Date	
		EXPENDITURE				
		Employees				
69,050	69,050	1405 Salaries Full Time	69,050	68,623	-427	
9,083	9,083	1406 Salaries Employer PF Contrib'ns	9,083	9,030	-53	
5,052	5,052	1935 Pension Added Years share	5,052	4,886	-166	
11,299		1939 Pension Deficit Recovery share	11.299	9,949	-1,350	
507		1990 Employee/Liability Insurance	507	454	-53	
94,991		Subtotal Employees	94.991	92,942	-2,049	
94,991	94,991		54,391	92,942	-2,049	
		Premises				
0		2090 Day to Day Repairs (ex R100)	0	8,966	8,966	
9,000		2100 General Repairs & Maintenance	9,000	0		
250	250	2600 Grounds General Mtce & Upkeep	250	766	516	
0	0	2605 Special Maintenance City Works	0	440	440	
74,225	74,225	2651 Grounds Maintenance contract	74,225	74,203	-22	
4,380	4,380	2655 Treeworks	4,380	4,378	-2	
1,209	1,209	2810 Electricity	1,209	1,212	3	
76	76	2851 Water Charges Metered	76	33	-43	
7,198		2875 Contract Cleaning	7,198	7,216	18	
22		2900 Fire Insurance Buildings/Conts	22	23		
		Subtotal Premises	96,360	97.238	878	
96,360	90,360		90,360	97,238	8/8	
		Transport				
800		3080 Car and Cycle Allowances	800	764	-36	
800	800	Subtotal Transport	800	764	-36	
		Supplies & Services				
445	445	3259 Specialist Supplies	445	150	-295	
450	450	3370 Equipment - Purchase	450	450	0	
650	650	3371 Equipment - Repairs/Maintenance	650	636	-14	
550	550	3389 Other Equipment and Tools	550	626	76	
500		3550 Clothing and Uniforms General	500	406	-94	
745		3804 Refreshments	745	768	23	
500		3815 Staff Conference & Course Fees	500	298	-203	
6,000		3871 Projects	6,000	5,627	-373	
7,110	7,110	4102 Other Contractual Services	7,110	7,110	0	
16,950	16,950	Subtotal Supplies & Services	16,950	16,071	-879	
		Capital Financing				
1,719	1,719	5701 Depreciation	1,719	1,719	0	A
1,719	1,719	Subtotal Capital Financing	1,719	1,719	0	
210,820	210,820	Subtotal EXPENDITURE	210,820	208,734	-2,086	
		INCOME				
		Receipts				
-1,404	-1 404	8123 Football	-1,404	-1,228	176	
-15,000		9039 Other Rents	-15,000	-15,000	0	
-1,800		9132 Catering Concessn Pitch & Putt	-1,800	-1,800		
-18,204	-18,204	Subtotal Receipts	-18,204	-18,028	176	
		Government Grants				
-2,204	-2,204	7097 Government Grants: Specific	-2,204	-2,209	-5	
-2,204	-2,204	Subtotal Government Grants	-2,204	-2,209	-5	
-20,408	-20,408	Subtotal INCOME	-20,408	-20,237	171	
		INDIRECT				
		Centrally Managed				
0	949	P100 Programmed Maint (ES/Prop Grp)	949	1,319	370	
0		R100 Day to Day Reps (ES/Prop Grp)	103	7		
0		Subtotal Centrally Managed	1,052	1,897		
v	1,032		1,032	1,037	0+0	
E 004	E 00 1	Recharge Expenditure	E 00 1	F 000		
5,824		4040 CDS IT Services Recharge	5,824	5,923		
100		5021 CDS Legal Services Recharge	100			
5,059		5022 CDS HR Services Recharge	5,059			
1,250	1,250	5024 Property Services Recharge	1,250	1,391	141	
6,229	6,229	5026 CDS Finance Services Recharge	6,229	6,549	320	
6,745	6,745	5044 CDS Management Support	6,745	6,176	-569	
2,306	2,306	5047 CDS Comms + Research Recharge	2,306	2,362	56	
5,087		5097 Recharge from AHOs/One Stop Shops	5,087	0		
32,600		Subtotal Recharge Expenditure	32,600	26,838		
32,600		Subtotal INDIRECT	33,652	28,735		
223,012		Total Mousehold Heath Conservators	224,064	217,232		
££3,012	224,004	rotar mousenoru neatri conservators	224,004	217,232	-0,032	
		A divertime and a				
		Adjustments				
		Total Mousehold Heath Conservators		217,232		
		Depreciation		-1,719		
		Net Revenue 2017/2018		215,513		
		Precept		-221,293		
		Provisional Position at 31st March 2018		-5,780		

Report to	Mousehold Heath Conservators	ltem
	15 June 2018	
Report of	Head of citywide services	8
Subject	Mousehold Heath quarterly management update 6 March to 7 June 2018	U

Purpose

To provide a quarterly update for the period 6 March to 7 June 2018, reporting activities on and relating to Mousehold Heath which contribute to the delivery of the management plan objectives.

Recommendation

To note the content of the report.

Corporate and service priorities

The report helps to meet the corporate priority a safe, clean and low carbon city.

Financial implications

Any financial implications arising from this report will have or will be met from approved budgetary provision.

Ward/s: Crome

Cabinet member: Councillor Packer – Health and wellbeing

Contact officer

Simon Meek, parks and open spaces manager	01603 212403
Will Stewart, Mousehold Heath warden	01603 213310
Nigel Hales, Mousehold Heath warden	01603 213310

Background documents

None

Report

Background

1. The report details the work, activities and issues arising on, and relating to, Mousehold Heath.

Infrastructure management

2. A vandalised and rotting wooden bench has been repaired by the Mousehold Heath wardens.

Tree safety

3. Following a stormy winter, the six monthly tree safety inspection of all well used paths, tracks and car parks, carried out by the Mousehold wardens, located 30 dead, dying or dangerous trees and/or branches. A further 18 windblown trees and branches adjacent to or blocking paths, have been cut down and removed by the Mousehold wardens, with the help of volunteers. There are still low risk trees which require further remedial work. These works will be prioritised and completed so as not to disturb hibernating insects and nesting birds.

Management for nature

4. A range of habitat and site management tasks have been carried out by the Mousehold wardens, volunteers and contractors, to help deliver the management plan objectives relating to habitats on the and the Higher Level Stewardship (HLS) agreement priorities relating to heathland. These have included scrub clearing, cutting invasive bracken and gorse, humus stripping and brushcutting/raking grassland areas.

Woodland management:

- 5. Work to maintain paths and clear windblown branches, through a section of woodland adjacent to Gilman Road and the Long Valley has continued. This work has been carried out to reduce anti-social behaviour and increase community access to a formally impenetrable area, with the aim of improving biodiversity and creating a more diverse environment for fauna and flora to become established.
- 6. Encroaching bracken and scrub has been cut back in other woodland glades to allow a diversity of plants to grow and flower.

Heathland and Grassland management

7. As this period fell in the bird nesting season, there has been a limited amount of habitat work undertaken, however a number of ecological surveys have taken place.

- 8. Seedlings and saplings in heathland and grassland areas have been pulled out using the new tree poppers tools.
- 9. There has been a large gorse fire adjacent to the Vinegar Pond. Large areas of old and leggy burnt gorse has been cut back, to aid natural regeneration and reduce the visual impact of the burnt material.
- 10. The labour intensive work facilitates community access to many areas of the heath. It also produces large swathes of land covered in a carpet of blues and purples when the heather flowers in August and September. The flowering heather is an important source of nectar for the large number of bees, butterflies and other insects.
- 11. The Mousehold Heath Defenders have undertaken wild flower surveys on Mustard Pond Glade, the wildflower meadow and St James Hill. A member of the Defenders has been working with a Mousehold warden to survey Bumblebees on St James Hill.
- 12. Bird and butterfly surveys have also been undertaken by the Mousehold wardens assisted by volunteers

Path maintenance.

- 13. Three footpaths which have been encroached upon by vegetation, such as those behind the Vinegar Pond, have been cut back by the Mousehold wardens, with the help of individual volunteers and volunteer groups, to maintain access to the site.
- 14. Fifteen paths have been cut on Gilman Road Open Space and the wildflower meadow by the Mousehold wardens with the help of a volunteers.

Litter management

- 15. A number of areas formerly used for camping have been cleared and rubbish removed by the wardens with assistance from the NorwichNorse Environmental litter picker, as part of his daily work.
- 16. A member of the Mousehold Defenders has continued to carry out weekly litter picks.

Misuse and antisocial behaviour

- 17. Patrols by the Mousehold Wardens have been stepped up in the cold conditions, to locate homeless people so that accommodation can be found for them. Two separate campers have been found on the heath. The wardens verbally advised them about camping on the heath being against the bylaws and they were advised to leave. If they claimed to be homeless, the Norwich City Council single homeless and rough sleeper coordinator was contacted so that she could make contact with the persons.
- 18. The Mousehold Heath wardens have been working with Norfolk Police and Area Management Officers, to report and remove a burnt-out van, damaged bollards and paint spillage in Britannia Road car park, St James Hill.

Volunteers

- 19. A total of 665 volunteer work hours have been undertaken on site in the last quarter by the following groups:
 - The Conservation Volunteers (TCV)
 - The Assist Trust.
 - Mousehold Heath Defenders
 - Mousehold Heath Mousketeers
 - City College Duke of Edinburgh Award Scheme group
 - George White School students
 - Norwich High School for Girls
 - DEVELOP
 - Talent Match Employment Group
 - Many volunteers from the community
- 20. Ongoing support provided by the volunteer groups has provided an opportunity for the community to become involved with the management of the heath, to increase their understanding of the projects being undertaken, the importance of the heath and to engender a sense of ownership and pride in the space.

Events

- 21. There has been a range of events to increase understanding, involvement and enjoyment of the site have been organised or hosted on the heath in the last quarter:
 - Four tasks involving one hundred and one George White School students have been helping the wardens to cut back encroaching woodland glade vegetation behind the Pavilion.
 - ROOTS environmental education activities reconnect with Nature took place on the second Sunday in the month which involved young people's stay and play wildlife activities. For children aged 3-11 years organised by Norwich City Council Events and overseen by the wardens.
 - Two moth survey evenings have recorded 9 new moth species for the site.
 - A guided history and wildlife walk was organised for a Norfolk Wellbeing Group led by a Mousehold warden.
 - To celebrate International Dawn Chorus Day, a community survey walk was undertaken on 08.05.18 at 4.15am.

Report to	Mousehold Heath conservators
	15 June 2018
Report of	Head of citywide services
Subject	Mousehold Heath Conservators annual report 2017-18

Item

Purpose

To report on the work carried out on Mousehold Heath on behalf of the Mousehold Conservators for the period 1 April 2017 – 31 March 2018.

Recommendation

- 1) To note the contents of the report.
- 2) To produce a simplified summary version of the report highlights, in a colour, A3 folded version, including photographs.
- 3) To include information about the heath to raise awareness of its value as an open space and the opportunities it has to offer for residents and visitors.
- 4) To delegate authority to the Parks and open spaces manager to produce the finished version of the summary report with the communications team .
- 5) To produce a PDF version of the finished summary report for the Norwich City Council website, a hard copy of the document for each member of the committee, and also copies for circulation to local schools.

Corporate and service priorities

The report helps to meet the corporate priority city of character and culture

Financial implications

Any financial implications arising from this report will have or will be met from approved budgetary provision

Contact officers

Simon Meek Parks and open spaces manager	01603 212403
Will Stewart Mousehold warden	01603 213110
Nigel Hales Mousehold warden	01603 213310

Background documents

None

Report

Background

- 1. In recent years, the Mousehold Conservators have prepared a full colour, multi page annual report.
- 2. The purpose of the report was to provide an overview of management works undertaken during the course of the year, to highlight the level of community involvement in the site, a summary of any biological surveys undertaken.
- 3. The report had an element of looking forward within it.
- 4. The document was lengthy and required considerable resources to produce it
- 5. Following the publication of the previous year's report the Conservators asked that the format of the report be considered for a review, with regards to the aims of making people aware of the work of the Conservators, the value of the heath as unique city open space and also the opportunities it has to offer for formal and informal recreation and education.
- 6. This year a detailed annual report has been produced to inform the Mousehold Conservators Committee of the work carried out this year on their behalf. A simplified summary version of the report highlights, in a full colour, A3 folded version, including photographs will be produced.
- 7. The summary report will include highlights of the year, to raise awareness of its value as an open space and the opportunities it has to offer for residents and visitors. It will also highlight key projects happening in the current reporting year.

2017 – 2018 report

People

Volunteering

- 8. During the reporting period 4278 hours of volunteer time were recorded for the site in the last year. The tasks were organised and supervised by the Mousehold wardens, to ensure that the practical works were carried out in a safe working environment and adhering to the management plan objectives.
- 9. Since its inception in early 2017, the Mousehold Heath Mouseketeers Volunteer Group, led by the Mousehold wardens, has developed considerably, with in excess of 15 volunteers contributing on a regular basis.
- 10. A wide range of practical management tasks were undertaken including; bracken and grass cutting and raking, path maintenance, coppicing, woodland thinning, tree safety works, litter picking, installation of bollards and benches, sapling pulling, and wildlife surveys.
- 11. The volunteer programme provides an opportunity for the community to be involved with the management of the site and also from the mental and physical health benefits of being active in the outdoors.

- 12. Volunteering improves people's understanding and enjoyment of the site, builds up a sense of pride and ownership and enables projects to be delivered beyond the scope of the available budget.
- 13. The following groups contributed to the delivery of the management plan this year:
 - i) The Conservation Volunteers (TCV)
 - ii) Mousehold Heath Mousketeers Volunteer Group
 - iii) Mousehold Heath Defenders
 - iv) The Assist Trust
 - v) Norwich City College Duke of Edinburgh group
 - vi) Easton College Foundation student group
 - vii) RBS, Aviva, Amey, Ethical Investment, Naked Wine Company Corporate groups
 - viii)Students from George White and Charles Darwin School
 - ix) City College student group
 - x) Duke of Edinburgh Gold Award work placement.
 - xi) Norwich High School for Girls
 - xii) Friends of Ketts Heights
 - xiii)Many individual volunteers from the community

Community involvement

- 14. Through guided walks, education activities, volunteer work days and other activities, there has been an increase in partnership working this year.
- 15. Community groups, business and education organisations that have been worked on and used the heath are Norwich High School for Girls, Norwich School, City College, George White/Mousehold Avenue/Parkside Schools, Assist Trust, Norwich Workers Educational Association (WEA), Aviva corporate group, etc.
- 16. Corporate Community Action Days were held involving employees from Amey, RBS and the Naked Wine Company, who undertook practical tasks to improve the site for people and wildlife.
- 17. The site, with its accessible city centre location, is an ideal environment for children to experience the 'great outdoors'. The conservator's ongoing development of environmental education has continued this year.
- 18. Work has been done to encourage and implement Forest School activities and other environmental education and conservation management activities. Pupils from Mousehold Avenue infants, Parkside, Charles Darwin and over 100 pupils from George White School. These events were popular with the pupils and also parents.
- 19. The activities increase involvement, understanding and enjoyment for local children and local community groups regarding nature conservation and its importance.
- 20. A memorial service was held for Pat Siano at the band stand on the Fountain Ground celebrate her life and dedication to Mousehold Heath. In recognition of her voluntary work as a member of the Mousehold Conservators and Mousehold Heath Defenders a plaque was installed on the Band Stand, dedicated to her memory.

Partnership working

21. A bat box survey was put in place working with the Norwich Bat Group and The Ecological Consultancy, to enable data to be collected relating to the bats which use the heath. This will help to inform management decisions made in the future.

Activities and events

22. While the heath is used considerably for informal recreation, the Conservators have continued their work to increase the opportunity for appropriate walks, events and activities to be held on the heath.

745 attended the walks and events programme; an increase of 428 people compared to last year.

- 23. A guided walks and events programme was organised and led by the wardens and local naturalists, to increase involvement, understanding and enjoyment of the site.
- 24. Walks this year included:
 - i) Wildlife Watch Walks organised in Winter/Spring/Summer and Autumn in partnership with a local wildlife expert. All were very well attended.
 - ii) Fungi forays.
 - iii) Dawn chorus walk
 - iv) Butterfly and site management walk.
 - v) Four moth survey evenings.
 - vi) Two Norwich HEART Heritage Weekend walks were organised. The first was a geological themed, superbly led walk by Tim Holt-Wilson, supported by the wardens. The second was a fascinating social and landscape history walk, focussing on the stories of St William's Chapel and Kett's Rebellion by local historian Colin Howey. Both walks were fully booked and a great success.
 - vii) A number of additional walks were led by the wardens for specific groups and members of the community throughout the year on request, including walks for Norwich WEA, Corporate groups and Charles Darwin School.
- 25. Events this year included:
 - A Winter solstice gathering was organised by the Mousehold Defenders to mark the shortest day and longest night of the year, which was held adjacent to the wild flower meadow, Gilman Road
 - ii) Two Brass Band concerts took place at the Fountain Ground on June 11th and 23rd July; these were free for the public to attend.
 - iii) Charles Darwin School (Mini Mouseholders) environmental activities.
 - iv) Roots weekly forest fitness classes have been a success taking place on Sunday mornings adjacent to the Pavilion starting at 8.30am to 09.45. In addition, two Yoga classes aimed at women are also being trailed from 12.00 till 16.00.
 - v) Stay and play children's environmental activities are ongoing, and proving to be very popular.
 - vi) Armistice Remembrance Day service taken place at the Airman's Plaque war memorial arranged by the Mousehold Heath Defenders.
 - vii) A Playdays event was organised by the Norwich City Council Events team on 24th July, from 11.00am to 3.00pm, on the Fountain Ground, including environmental education activities with the RSPB, face painting and other

organised outdoor activities. This was very well supported and enjoyed by local residents.

viii)A local teacher formed the Mousehold Heath Theatre Company, organising a number of activities for children, with the support of the Norwich City Council events team and Mousehold wardens.

Sports

Football Pitch

- 26. A full sized football pitch is available at the Fountain Ground Sports Pitch, Gurney Road, including changing rooms, showers and toilets. During the 2016/17 season.
- 27. Income from the hire of the football pitch in 2017 18 was £1,228.
- 28. A review of formal and informal sports provision on the heath will take place in 2019/20.

Nature

Heathland management

- 29. Lowland heathland is a scarce and threatened habitat and only a sixth of the heathland that was present in England in 1800 now remains.
- 30. However, Britain still has 20 per cent of the world's total area of heathland and this makes it important to conserve the existing heathland areas and look for opportunities to extend them.
- 31. The Government UK Biodiversity Action Plan for Lowland Heathland includes targets for establishing more lowland heathland to provide space for wildlife and open access to members of the community.
- 32. Similar declines have been seen in acid grassland habitat. Both of these habitats can be found at Mousehold and provide a home to a high number of scarce and threatened species.
- 33. One of the priority management objectives is to address the reduction of open heathland and acid grassland across the site, which has been happening over the last 40 years. Of the total area of 88 hectares, only 9 hectares of Mousehold is covered by heathland.
- 34. In 2012, Norwich City Council secured on behalf of the conservators grant funding from Natural England's Higher Level Stewardship Scheme (HLS), to restore and conserve areas of heathland and acid grassland over a 10 year period.
- 35. A grant of £30,600 was awarded to be paid in equal annual payments until the year 2022. This funding has been allocated to restoring heathland and acid grassland, removing scrub, mowing with a tractor-mounted Rytec mower, grinding stumps and stripping humus, giving heather seeds in the seed bank a chance to grow. This has resulted in existing heathland areas being enlarged and linked up.

- 36. The funding has enabled the Conservators to access specialist contractors to achieve this objective as part of the HLS agreement.
- 37. Ongoing habitat conservation improvements were carried out through the HLS agreement during 2017-18.
- 38. This year, a further 0.7ha of poor quality, degenerating heathland habitat, covered in dense bracken and bramble growth had works carried out to encourage recolonisation by heather plants.
- 39. Removal of encroaching trees, scrub and bracken from existing heathland area's has been carried out, these works are usually undertaken by volunteers, in compliance with the Higher Level Stewardship (HLS) agreement. The works also include humus stripping and the use of a cut and collect machine to control nutrient enrichment of soil, in line with management plan objectives.
- 40. Future management will increasingly move from heathland restoration to maintenance as areas in the agreement are restored.

Grassland management

- 41. Important areas of Acid Grassland were also included in, the HLS agreement, with the Desert, Ant Hills, St. James Hill, and the area adjacent to the wildlife pond, cut once a year, in early to late autumn, depending on weather conditions.
- 42. All arisings were removed from the site, to minimise nutrient enrichment of the soil. This management technique maintains the acidic soil conditions required by specialist grasses and wildflowers found on the heath
- 43. The removal of any encroaching scrub and trees also takes place following regular plant surveys carried out with the help of volunteers to monitor plant biodiversity.
- 44. Where present the conservation of ant hills is ensured through sympathetic management techniques.
- 45. Natural England who is overseeing the HLS agreement, carried out an annual habitat condition assessment and complimented the quality and quantity of the works undertaken this year and the progress of the HLS agreement to date.

Woodland management

- 46. Mousehold today is largely covered in secondary woodland and scrub, consisting mainly of oak and birch, with some rowan and sycamore. These are species which readily invade open areas.
- 47. Natural woodland regeneration continues to be encouraged, rather than the importation of new trees, which ensures the trees within the woodland are of local provenance, minimising the spread of pests and disease.
- 48. Woodland areas were managed through a number of techniques to diversify and enhance the habitat through ride creation, coppicing, and pollarding.

- 49. Work has continued through clearance to restore woodland glades to provide a more diverse structure to the vegetation which in turn improves biodiversity.
- 50. Work to restore a section of woodland adjacent to Gilman Road by clearing dead and overgrown vegetation and thinning trees was continued. This work has been carried out to increase community access to a formally impenetrable area and improve biodiversity.
- 51. There has been a large amount of woodland management work carried out by the Mousehold wardens and volunteers.

Tree safety management

- 52. Due to exceptionally high winds experienced through parts of 2017-18 and particularly during storm force winds on 18.01.18 (which brought down over 50 trees), an above average number of tree works were carried out by the Mousehold wardens to make dangerous trees safe, especially next to and over main pathways. Over one hundred individual tree issues were identified by the wardens on tree safety surveys, routine patrols and reported by members of the community.
- 53. Tree surveys carried out by the Mousehold Wardens on a six monthly basis, in September 2017 and March 2018, identified a total of 45 trees, adjacent to or blocking pathways, which were dead, dying or dangerous and requiring, in some cases, urgent attention or ongoing monitoring..
- 54. Where possible, dead/dying trees were retained, to encourage a diverse structure to the woodland and to ensure there is a supply of dead and decaying wood for those specialist species which require it. Trees identified as posing an unacceptable level of safety risk were removed.
- 55. Norwich Norse (Environmental) Ltd, the council's joint venture company carried out essential tree safety works along Gurney Road.

Ecological surveying and monitoring

Butterflies

- 56. Two Butterfly Conservation Butterfly Monitoring Scheme (BMS) transects were surveyed by the wardens, on a weekly basis, between April and October.
- 57. The BMS is the largest and longest running biological survey in the country (established in 1976). Data is collected from over 1,200 sites in the UK, with 29 sites surveyed in Norfolk.
- 58. Butterflies are uniquely placed among British terrestrial insects and other invertebrate groups to act as indicators of the state of the environment. The results of the surveys are used by the national government to assess the impacts of climate change and the progress of governmental policy initiatives such as the UK Biodiversity Action Plan and Higher Level Stewardship (HLS) schemes.
- 59. Not only are butterflies biologically suitable as indicator species, having rapid lifestyles and, in many cases, high sensitivity to environmental conditions, but the

recording and monitoring volunteer and datasets built up by Butterfly Conservation and the Centre for Ecology and Hydrology, enable accurate assessment of their trends.

- 60. When taking into consideration that butterfly numbers nationally and in Norfolk decreased in 2017, it is pleasing to see that butterfly numbers on Mousehold, when taking into account annual weather fluctuations and national population changes are increasing. The heath is bucking the decreasing county trend with both transects seeing an upward trend.
- 61. There were 474 (an increase of 66 compared with 2016) butterflies recorded during the survey on the Western side of Gurney Road. Sections 1, 11, which are through woodland glades. Sections 2, 5, 7, through heathland/acid grassland areas show high abundance of butterflies.
- 62. Recently restored open habitat areas, such as section 7, the heathland area near Wingfield, have seen a significant increase in abundance in the last two years). All Western transect route numbers are marked on the map in Yellow 1 to 11.
- 63. The Mousehold Heath East BMS transect survey recorded a big total of 792 (a massive 264 increase compared to 2016) butterflies, mainly in the recently managed and restored areas of the anthills (section 1) and heathland (sections 4, 5 and 6).

Moths

- 64. Six public moth survey evenings, along with ad hoc surveys were completed. Over 100 moths were recorded during the surveys, including 12 species new to the site (up from 7 last year). Many colourful and characteristic heath species were recorded during the surveys, including an impressive Black Arches viewed on 15.08.16 and an attractive Small Dusty Wave recorded on 12.09.16
- 65. These surveys have taken place adjacent to Gilman Road and Gurney Road resulting in the site species list increasing to 233 species.

Birds

- 66. A Common Bird Census (CBC) survey was carried out by the wardens with the help of volunteers. 30 species of bird were recorded as having breeding territories based on the CBC methodology. There was a general increase in territories during the 2016 nesting season, with Blackbirds, Greenfinches, Long tailed tits, Tree creepers and Great spotted woodpeckers, having a particularly good year. The gradual increase in the total number bird territories, suggests that conservation management work undertaken to increase habitat diversity, age and structure, along with an increasing dead wood habitat, is having a positive effect.
- 67. One of the many highlights out on the site this year, has been watching two young Kestrels fledge from an owl box which had been put up by the Mousehold Defenders and wardens some years ago.

Plants

68. A monthly plant survey on St James' Hill, was carried out by members of the Mousehold Heath Defenders and wardens.

- 69. Two further monthly surveys in the New Pond/Hawthorn Glade and the Desert wildflower area, have been carried out by members of the Mousehold Heath Defenders, recording a wide variety of nectar providing wild flowers.
- 70. The surveys provide important data to site managers to monitor and inform habitat conservation and management decisions. The data also increases interest, understanding and enjoyment of the site by visitors.

Bumblebees

- 71. A monthly Bumblebee Conservation Trust, Bee Walk survey was carried out by the Mousehold wardens, with the help of members of the Defenders, on St James Hill.
- 72. The transect survey recorded a number of bee species, including Buff-tailed bumblebee, White-tailed bumblebee, Red-tailed bumblebee and Common carder bee.
- 73. Bee numbers increased along the transect route in 2017, suggesting that habitat management work such as opening up the Cavalry Track and clearing scrub from St James Hill, to conserve grassland, is having a positive effect.

Damselflies and dragonflies

- 74. A number of species have been recorded such as Large red, Common blue and Azure damselflies; along with the Norfolk hawker, Red darter and Emperor dragonflies. Over 100 Migrant hawkers been recorded feeding over heathland vegetation in August. The Norfolk hawker, which is a nationally threatened and scarce British Red Data Book species, was recorded for the third year in succession. Its nearest breeding site is Thorpe Marshes so they are presumably venturing up to the heath to feed on the abundance of insects in the open habitats.
- 75. Many species are now seen near the Vinegar Pond which following its restoration a few years ago, is now holding water throughout the year.

Reptiles and amphibians

- 76. Common Lizard were recorded in good numbers throughout the spring and summer months, with many seen basking in recently restored open heathland and grassland habitats.
- 77. Due to the exceptionally cold weather in February and March the frogs withheld their spawning activities until the end part of March rather than February. Once the weather improved, it was a particularly good year for spawning frogs and frogspawn with large numbers of both recorded in the Vinegar Pond and a record amount of spawn seen in the Mustard Pond.
- 78. There were ad hoc sightings of both Slow worm and Grass snake at various locations across the site.

Infrastructure

<u>Access</u>

- 79. The Mousehold Heath Defenders working party cleared encroaching vegetation from the Tram Track, pathways adjacent to the Pitch and Putt car park, Pilot project area and the Wingfield open space improving access to the public.
- 80. The Disabled access pathway at Gilman Road open space constructed of Breedon gravel was re-laid as the old surface was suffering from erosion due to high usage.

Car parks

- 81. Annual maintenance regrading works were undertaken at the Pitch and Putt, Britannia Road and the car park in front of the Pavilion.
- 82. Due to the wooden bollard being repeatedly hit at the far end entrance to Britannia Road car park, a metal post was installed to reduce further costs for its repair.

Security

- 83. Due to concerns raised regarding unauthorised vehicular and caravan access onto the Wingfield Open Space two Rhino high security lockable bollards were installed in front of the access gate leading onto the field to improve the security of the site.
- 84. A wooden bollard was installed by a volunteer and Mousehold warden to prevent vehicle access from Mousehold Lane.
- 85. As part of the infrastructure refurbishment programme ten wooded bollards were replaced adjacent to the disabled pathway along Britannia Road.

Report to	Mousehold Heath Conservators	ltem
	15 June 2018	
Report of	Head of citywide services	10
Subject	Mousehold Heath 2018-2028 management plan review progress update and development of part 2 of the draft plan	10

Purpose

To update the Mousehold Conservators on progress with the management plan and to provide a draft of the first four objectives of part two of plan.

Recommendation

To:

- 1) note the progress to date
- review part 2 of the plan and provide any suggested amends by 29 June 2018
- 3) approve part 2 of the plan, subject to any amendments received from the Conservators being incorporated
- 4) approve the consultation process and delegate responsibility for carrying out the consultation to the Parks and open spaces manager

Corporate and service priorities

The report helps to meet the corporate priority a safe, clean and low carbon city

Financial implications

Any financial implications arising from this report will have or will be met from approved budgetary provision.

Ward/s: Multiple Wards

Cabinet member: Councillor Packer - Health and wellbeing

Contact officers

Simon Meek – parks and open spaces manager	01603 212403
Adrian Akester – head of Citywide services	01603 212331

Background documents

None

Report

Background

- 1. At its meeting on 17 November 2017 the Mousehold Conservators approved a revised timescale for the production of the draft management plan.
- 2. It was agreed a draft of the second four objectives of part two of the plan, management prescriptions, project prescription and 10 year work programme would be brought to the 15 June 2018 meeting for consideration and comments.

Progress to date

3. The second four objectives for part two of the have been produced along with management prescriptions (Appendix A), project specifications (Appendix B) relevant project maps (to be displayed electronically at the meeting) and a 10 year work programme (Appendix C).

Next steps

- 4. The information in Appendices A, B and C to be reviewed by the Conservators for approval and any additions or amends to be provided to the Parks and open spaces manager to enable the plan to be revised accordingly.
- 5. The document will then be passed to the communications team for a draft document to be produced for public consultation.
- 6. When the first management plan for Mousehold Heath was produced, consultation was carried out at a public meeting and also a local drop in session near to the heath.
- 7. As this is a revision of the previous plan and due to the amount of resources required to hold these types of events, relative to the feedback received, it is proposed that this form of consultation is not used on this occasion.
- 8. It is proposed that consultation for this plan is carried out online via Survey Monkey for the general public and direct with key stakeholder organisations.

1.A VISION FOR MOUSEHOLD HEATH

'The Mousehold Conservators are committed to safeguarding the long term future of Mousehold Heath as a high quality and accessible natural area for residents and visitors to the city to enjoy.

To manage the heath in a way that protects and enhances the valuable historic and natural features of the site, and provides opportunities for all to be involved in looking after and learning about the site.'

The vision will be achieved through the following objectives, management prescriptions and projects.

Project detail is contained in the Mousehold Heath project register.

2.MANAGEMENT OBJECTIVES

There are eight management objectives.

- A) To ensure Mousehold Heath is a welcoming place for people to visit.
- B) To protect Mousehold Heath and ensure that it is a safe and secure place to visit.
- C) To ensure that Mousehold Heath is clean and well maintained.
- D) To manage Mousehold Heath in a way that has a positive impact on the environment.
- E) To improve habitats and the natural environment for wildlife, to enhance the biodiversity of Mousehold Heath.
- F) To safeguard the historic landscape, archaeological features and buildings of Mousehold Heath.
- G) To provide opportunities local communities to be involved in in all aspect of our work.
- H) To promote Mousehold Heath to increase awareness, knowledge, understanding and sense of pride of Mousehold Heath

E To improve habitats and the natural environment for wildlife, to enhance the biodiversity of Mousehold Heath.

Woodland

Although formerly a large area of heathland Mousehold is now predominantly a secondary woodland habitat. A large amount of the woodland is managed with minimum intervention and natural processes allowed to occur.

A programme of coppicing and felling is used to maintain a diversity of age range and structure in the woodland.

Glade and ride areas are created and maintained linking together areas to further increase diversity within the woodland.

Coppicing is used to create pockets of a more diverse age range within the woodland and also adjacent to path, ride and glade edges to create a transitionary habitat between the open areas and woodland.

Dead and decaying standing deadwood will be retained fallen and pieces will be left as large as possible at their original location.

Grassland and heathland

The majority of the heathland and flower rich meadows have been lost over time. The remaining areas of heathland and acid grassland are vulnerable to being lost too through the encroachment of trees and shrubs.

Existing areas of acid grassland will be cut and the arisings removed and work carried out to remove trees and shrubs from remnant acid grassland to increase the coverage of the grassland.

The areas of existing heathland will be maintained by removing bracken and any encroaching shrubs or saplings. Gorse will be managed in some cases removing it and in others managing it through rotational cutting.

Though the priority remains to maintain the areas of existing heathland and those restored over the life of the last plan, new areas will be created, subject to the resources being available to do this and also maintain what is created. To do this and shrubs will be removed to allow light into the area and then the surface layer of humus stripped, to deplete the nutrient resources and to stimulate the dormant heather seed bank to germinate.

Ponds

The ponds on the heath will be managed to improve biodiversity whenever possible, removing vegetation from within and around them, when necessary and in accordance with industry best practice.

Invasive undesirable species

Invasive and undesirable species will be removed based on an assessment of the threat they pose to a particular habitat.

Where a particular problem is identified the species will be removed by cutting, applying selective herbicide, cutting and pulling.

Recording and monitoring

Information will be collected through a range of different methods about species and habitats to enable the impact of the different management regimes on the site to be measured in terms of effectiveness. This information will also inform on going decision making and guide the development of projects in the future.

E1) To maintain and improve, where appropriate, woodland habitats

<u>MH00 Manage habitat, woodland, coppicing</u> MH00/01 COPPICE

<u>MH03 Manage habitat, woodland, aiding natural regeneration</u> MH03/01 NATURAL REGENERATION

MH04 Manage habitat, woodland, maintaining ride/path/gladeMH04/01GLADE MANAGEMENT, MAINTAINMH04/02GLADE MANAGEMENT, CREATIONMH04/03PAVILION FIRE BREAK

<u>MH08 Manage habitat, woodland, by managing deadwood</u> MH08/01 DEAD AND DECAYING WOOD

E2) To maintain, improve and increase, where appropriate, acid grassland

MH12 Manage habitat, grassland by mowingMH12/01MAINTAIN ACID GRASSLAND

<u>MH14 Manage habitat, grassland by scrub control</u> MH14/01 RESTORE ACID GRASSLAND

E3) To maintain, improve and increase, where appropriate, heathland

<u>MH31 Manage habitat, heath, by scrub, tree control</u> MH31/01 SCRUB AND TREE REMOVAL

<u>MH35 Manage habitat, heath, by cultivation to accelerate leaching</u> MH35/01 HUMUS STRIPPING

MH39 Manage habitat, heath, by other activities

MH39/01	BRACKEN REMOVAL

MH39/02 ROTATIONAL CUTTING COMMON GORSE

MH39/03 COMMON GORSE REMOVAL

E4) To maintain and improve, where appropriate, aquatic habitats

MH60 Manage habitat, open water, general

MH60/01	VINEGAR POND
MH60/02	WILDLIFE POND

E5) To manage invasive species

MH29 Manage habitat, controlling invasive species, other activities

MH29/01	LAUREL
MH29/02	JAPANESE KNOTWEED
MH29/03	HIMALAYAN BALSAM
MH29/04	SYCAMORE
MH29/05	RHODODENDRON

E6) To manage specific species

<u>MS30 Manage species, mammals</u> MS30/01 BAT BOXES

E7) To survey and monitor fauna to assess management impacts and inform future decision making.

RA06Collect data, mammals, list speciesRA06/01MAMMALS SPECIES LIST

<u>RA12 Collect dats, birds, survey</u> RA12/01 COMMON BIRD CENSUS

RA16 Collect data, birds, list speciesRA16/01BIRDS SPECIES LIST

RA26 Collect data, herptiles, list speciesRA2601REPTILES SPECIES LIST

<u>RA42</u> <u>Collect data, lepidoptera, survey</u> RA42/01 BUTTERFLY CONSERVATION SURVEY

<u>RA44 Collect data, lepidoptera, count, estimate, measure</u> RA44/01 MOTH TRAPPING

RA46 Collect data, lepidoptera, list speciesRA46/01BUTTERFLIES SPECIES LISTRA46/02MOTHS SPECIES LIST

RA56 Collect data, odonata, list speciesRA56/01DRAGONFLY SPECIES LISTRA56/02DAMSELFLY SPECIES LIST

<u>RA66 Collect data, orthoptera, list species</u> RA66/01 GRASSHOPPER SPECIES LIST

RA66/02 CRICKET SPECIES LIST

RA76 Collect data, other insects, list speciesRA76/01CRICKET SPECIES LISTRA76/02SOLITARY BEES SPECIES LIST

<u>RA82</u> <u>Collect data, other invertebrates, survey</u> RA82/01 ST JAMES' HILL SOLITART BEE & WASP SURVEY

RA92 Collect data, fauna, surveyRA92/01NBMPRA92/02BAT BOX SURVEY

E8) To survey and monitor flora to assess management impacts and inform future decision making.

<u>*RF03 Collect data, vegetation monitor*</u> RF03/01 HEATHER COVER AND QUALITY MONITORING

RF16 Collect data, trees/shrubs, list species RF16/01 TREE SPECIES LIST

RF22 Collect data, other, vascular plants survey

RF22/01 MUSTARD POND GLADE SURVEY RF22/02 ST JAMES' HILL SURVEY

<u>*RF66 Collect data, fungi, list species*</u> RF66/01 FUNGI SPECIES LIST

F To safeguard the historic landscape, archaeological features and buildings of Mousehold Heath.

Earthworks and archaeological features

Earthworks and historical features are vulnerable to encroachment by vegetation and compaction and erosion from visitors walking and cycling on the site. The features will be maintained by management through the cutting and removal of vegetation, shrubs and trees, using methods sympathetic to the sensitivities of the feature.

Where required, by legislation the work will be done in conjunction with the appropriate local and national agency.

Historic buildings and structures

The historic buildings and structure on the site will be maintained through programmed works and also reactive repairs and maintenance to ensure that they remain in a good condition. Where appropriate and subject to resources work will be carried out to improve them.

Historical information

Information relating to the history of site and the historic features within it will be collected to inform decision making and to assist with future interpretation of the site.

F1) To maintain earthwork features

MC03 Manage cultural features, earthwork, by felling, cuttingMC03/01ST WILLIAMS' CHAPEL - VEGETATION REMOVALMC03/02ST WILLIAMS' CHAPEL - SCRUB TREE REMOVAL

ML40 Liaise stakeholders, local/national authoritiesML40/01HISTORIC ENGLANDML40/03NORFOLK ARCHAEOLOGY SERVICE

F2) To maintain, and where appropriate, enhance historic buildings

MC50 Manage cultural features, historic building/structure

MC50/01	PAVILION
MC50/02	WWII MEMORIAL PLAQUE
MC50/03	BANDSTAND
MC50/04	MOTTRAM MEMORIAL

F3) To maintain industrial archaeology

MC70 Manage cultural features, industrial archaeologyMC70/01OLD QUARRIESMC70/02TRAM TRACK

MC81 Manage cultural features, historic landscape, felling/cuttingMC81/01VIEW FROM MOTTRAM MEMORIALMC81/02BEECH DRIVEMC81/03CAVALRY TRACK

F4) To collect data relating to the history of Mousehold Heath

<u>RC01 Collect data, archaeological</u> RC01/01 ST WILLIAMS' CHAPEL

RC10 Collect data, historic buildingsRC10/01RANGER'S HOUSERC10/02PAVILION

<u>RC20 Collect data, industrial archaeology</u> RC20/10 GENERAL

<u>RC30 Collect data, historic landscape</u> RC30/01 LANDSCAPE

G To provide opportunities local communities to be involved in in all aspect of our work.

Volunteering

The involvement of volunteers with the work taking place on the site is not only important in terms of engendering a sense of ownership and responsibility for looking after the site in the local community; it is crucial in the achievement of the site management objectives. This would not be possible with the available budget and warden resources alone.

A strategic approach to recruiting, retaining and developing volunteers will be taken during the life of the plan to develop this aspect of our work further.

The wardens will also work with other community and volunteer groups managing land adjacent to the heath to develop joint working groups for larger projects on adjacent areas, to share learning and to provide some variation for the voulnteers through working with another group.

G1) To provide and develop volunteering opportunities on the heath and develop volunteers

<u>AP21 P</u>	repare/revise plan strategic planning
AP21/01	VOLUNTEER STRATEGY

AT00 Training and management general AT00/06 VOLUNTEER DEVELOPMENT

AT50 Liaise/supervise volunteers

AT50/01	GENERAL
AT50/02	CORPORATE
AT50/03	MOUSEHOLD DEFENDERS
AT50/04	MOUSEHOLD HEATH MOUSEKETEERS
AT50/05	TCV

RH90 Collect data, other activities, general RH90/05 VOLUNTEERS

G2) To develop initiatives with other community/volunteer groups

ML50 Liaise stakeholders, local community/groupsML50/01NORWICH FRINGE PROJECTML50/02FRIENDS OF KETTS HEIGHTS

AP21 Prepare/revise plan strategic planning AP21/03 VOLUNTEER STRATEGY

H To promote Mousehold Heath to increase awareness, knowledge, understanding and sense of pride of Mousehold Heath

Information and interpretation

The provision of information and interpretation on the site is crucial for people to understand what is allowed and not allowed on the heath as well as teaching them about the natural and historical importance of the site; so that they not only respect the site but also value it more and have a more rewarding visit.

Education

Young people are the next generation who will have a role to play in the future, in terms of using the heath and looking after and protecting it. Their understanding of the historical importance of the heath and the habitats and species it contains is crucial. Work will continue and be developed further relating to providing educational activities and visits on site and in local schools.

Events

The heath provides an excellent venue for events for local people and is inline with the reason the Act gave the heath for the citizens of Norwich to enjoy. Work will continue to provide a range of onsite events, delivered to increase people's understanding or enjoyment of the heath, alongside working with the Norwich City Council's Events team to deliver other future events appropriate to the site.

Media

It is important that the profile of the heath is maintained in the city as a unique and valuable open space. This will be done working in conjunction with the local press, tv and radio wherever possible to keep to maintain the heath and the work of the Conservators in a positive light.

The website and social media are also equally important in terms of raising the profile of the heath and the work. The web pages will be reviewed and developed and publically accessible GIS data to improve peoples understanding of the heath will be developed also.

H1) To provide and maintain signage and interpretative material

ME06 Erect/maintain signs/interpretation boards

ME06/01	FINGER POSTS AND WAYMARKS
ME06/02	GATE ACCESS RESTRICTIONS
ME06/03	INFORMATION PANELS
ME06/04	MOUSEHOLD HEATH WELCOME SIGNS

H2) To provide and maintain information trails

<u>ME06 Erect/maintain signs/interpretation boards</u> ME06/05 NATURE TRAIL

MI10 Inform visitors, onsite information

MI10/04	GEOLOGICAL TRAIL
MI10/06	NATURE TRAIL
MI10/07	BIODIVERSITY TRAIL

H3) To inform visitors on site and off site about Mousehold Heath

<u>MI00 Inform stakeholders</u> MI00/02 WEBSITE

<u>RV70 Create/manage GIS data</u> RV70/01 03 GIS DATA SETS

MI10 Inform visitors, onsite information

MI10/01GENERAL INFORMATION SIGNSMI10/02GENERAL VISITOR ENQUIRIESMI10/03TEMPORARY MANAGEMENT SIGNS

MI10/05 INTERPRETATIVE PANELS

H4) To provide educational opportunities on site and off site

<u>MI00 Inform stakeholders</u> MI00/01 OFFSITE SCHOOL TALKS

H5) To work with local media to raise the profile and awareness in the city of Mousehold Heath

ML70 Liaise stakeholders, media

 ML70/01
 PRESS

 ML70/02
 TV

 ML70/03
 RADIO

H6) To provide events

MI60Provide/manage eventsMI60/01EVENTSMI60/02GUIDED WALKS PROGRAMME

H7) To collect data relating to use of the site

<u>RH31 Collect data, public use, education</u> RH31/01 FOREST SCHOOLS RH31/02 ONSITE EDUCATIONAL VISITS

RH90 Collect data, other activities, general

RH90/01 WEBSITE USE

RH90/02 COUNCIL EVENTS

RH90/03 GUIDED WALKS PROGRAMME

Mousehold Heath Management Plan

2018 - 2028

Project register

(DRAFT)



Items in bold with red shading are active and delivered then



Items in in italics with yellow shading are active at any point as necessary

Ν

Items in normal font and unshaded not active

Pro	ject	ref c	option ual budget for delivering annual work programme Budget $Code Code Elivered by POSM, MW Budget Code Code Elivered f_{S} Elivered by POSM, MW Budget Code Code Elivered f_{S} Elivered by POSM, MW Budget Code Code Elivered f_{S} Elivered f_{S} Budget f_{S} Elivered f_{S} Budget f_{S} Elivered f_{S} Budget f_{S} Elivered f_{S} Budget f_{S}$																		
Bri	ef de	scri	otior	١																	
Dev	/elop	ann	ual b	udge	et for	deliv	/ering	g ann	ual	work	pro	gramr	ne								
Pro lea		POS	SM	Del	iver	ed by	P	OSM,	MW	/]			et		[]				ł	[]
			Ye	ears	acti	ve								Мс	onth	s ac	tive				
18/ 19	19/ 20	20/ 21	-			-				А	М	J	J	А	s	0	Ν	D	J	F	М
Ap by	orov	ed	Μοι	Approval date [15/06/18] Priority [Must]																	
Pro	ject	aims Operational budget developed based on delivering the annual work programme for the forthcoming																			
1. fina	Operational budget developed based on delivering the annual work programme for the forthcoming ancial year.																				
Def	ailec	l pro	ject	des	cript	ion															
draf	t bud	get w	ill be	discu	ussed	d with	the M														
Pro N/A	ject	map	/plar	าร																	
Lin	ks to	add	litior	nal ir	nforr	natic	on														
N/A																					

Pro	ject	ref c	ode	AF	-00/0	2		Pro	oject	t title	В	udget	moni	itorin	g						
Bri	ef de	scri	otior)																	
Dev	/elop	ann	ual b	udge	et for	deliv	/erin	g anı	nual	work	prog	Iramn	ne								
Pro lea		PO	SM	De	liver	ed by	y P	OSM	, MV	[]		Budge ode	et		[]					[]
			Y	ears	acti	ve								Мс	onthe	s act	tive				
18/ 19	19/ 20	20/ 21	21/ 22	22/ 23	23/ 24	24/ 25	25/ 26	26/ 27	27/ 28	Α	М	J	J	Α	s	0	N	D	J	F	м
Apj by	orov	ed	Μοι	ousehold Conservators Approval date 15/06/18 Priority Must																	
Pro	ject	aims	5																		
1.	Project aims																				
Det	ailec	l pro	ject	des	cript	ion															
										be mo dshee		ed whe	en pla	annin	g or (ordei	ring w	orks	by th	ie	
The	budg	jet sit	uatio	n will	l be r	eview	ved m	onthl	y by	the P(which	DSM							1 me	eting	s and	
Pro	ject	map	/plaı	าร																	
N/A																					
Lin	ks to	ado	litior	nal ir	nforr	natic	on														
N/A																					

Frojeci	ref co	ode Al	00/01		Proje	ect title	Green	Flag	Awar	d						
Brief d	escrip	tion														
To achi	eve Gi	reen Fla	g Statu	is for th	e site											
Proj ead	POS	M De	livered	by P	OSM, N	1W]	Budge code	et		[]]
		Years	active						Мс	onth	s act	ive				
8/ 19/ 9 20		21/ 22/ 22 23	23/ 2 24 2	4/ 25/ 5 26	26/ 2 [°] 27 2	7/ 8 A	M J	J	А	S	0	Ν	D	J	F	М
Approv	ved	Mouseho	l L L	servator	s l	Appro	oval date		15/0)6/18	Ì F	Prior	itv	ÍM	lust	
y					- 1				1] _		y	L]	
roject	aims															
• To	e & ain ensure	ns of ent e that eve	ering fo erybody	o r the a has acc	ward	quality gre	e and judg een and o	ther o	open	spac	es, ir	respe				5
 To 	ensure y serve		se spac	es are a		ately mar	naged and	l mee	et the	need	ds of	the c	omm	unitie	es tha	t
• To • To	promo	sh stand te and sh	nare goo	od pract	ice amo	ngst the	green spa rs, staff a			ers.						
 To To To 	promo recogr	sh stand te and sh	nare goo reward t	od pract the hard	ice amo I work of	ngst the g f manage				ers.						
 To To To 	promo recogr nefits o a Gree	ish stand te and sh hise and f winnin en Flag A	nare goo reward t g a Gre ward br	od pract the hard een Flag ings wit	ice amo I work of Award h it a we	ngst the g f manage ealth of be		nd vo om th	olunte e sta	tus o						nue
 To To To 	promo recogr nefits o a Gree ous awa nities.	ish stand te and sh hise and f winnin en Flag A	nare goo reward t g a Gre ward br ramme	od pract the hard een Flag ings wit	ice amo I work of Award h it a we	ngst the g f manage ealth of be	rs, staff a enefits, fro	nd vo om th	olunte e sta	tus o						nue
 To To To The ber Winning Direstigic Direstigic Directing Directing Showca Each ye	promo recogr a Gree us awa nities. <u>sing yo</u> ar, wini	ish stand te and sh nise and f winnin en Flag A ards prog <u>ur award</u> ners rece	nare goo reward t g a Gre ward br ramme	en Flag ings wit through	ice amo I work of Award h it a we to tang	ngst the g f manage ealth of be ible bene	rs, staff a enefits, fro fits such a Communi	nd vo om th as bo	e sta osting	tus o g tou	rism	and c	penii	ng up	reve	
 To To To The ber Winning Direstigic Directigic Dire	promo recogr a Gree us awa nities. <u>sing yo</u> ar, wini reditati	ish stand te and sh nise and f winnin en Flag A ards prog <u>ur award</u> ners rece	nare goo reward t g a Gre ward br ramme sive a G eceive a	en Flag ings wit through	ice amo I work of Award h it a we to tang	ngst the g f manage ealth of be ible bene een Flag	rs, staff a enefits, fro fits such a Communi	nd vo om th as bo	e sta osting	tus o g tou	rism	and c	penii	ng up	reve	

As the international standard for parks and green spaces, holding a Green Flag Award® brings with it a vast amount of prestige. It is also an excellent example of civic achievement and provides communities with a great sense of civic pride.

Improvement

Project specification produced Revised Page 41 of 172 14/11/17SM 25/05/2018 Winning a Green Flag Award® visibly demonstrates to the local community that a clear improvement has been made to a site.

Regeneration

Improving facilities at a park/green space and engaging more with the local community can have a knock on effect to the regeneration of an area.

Upgrading a site to achieve Green Flag status can, for example, bring about improvements to health and education, reduce crime and improve the general cleanliness of an area, whilst at the same time providing a boost to its profile.

Increasing tourism

Having a Green Flag Award® is an excellent attraction for tourism.

Research shows that people will make special trips to award-winning sites. What's more, by holding popular events at your site, you will guarantee yourself repeat visits.

Boosting funding

Having a Green Flag Award® is an excellent lever for obtaining external funding through improvement grants and is a means of maximising revenue opportunities from within the site. An example of a national funding scheme to which winners can apply is the Heritage Lottery Fund.

PR and marketing

Award winners have the opportunity to use the Green Flag Award® logos on all of their publicity and marketing materials, such as stationery, promotional literature, vehicles and uniforms.

Winners are also provided with template press releases throughout the year that they can use as they wish.

Green Flag Award website

Every winner has their own dedicated page on the Green Flag Award® website. This is fully customisable and a whole range of content can be included, such as a description of the park/green space, contact information website address, facilities and events

Project map/plans

N/A

Links to additional information

http://www.greenflagaward.org.uk/

Pro	ject	ref c	ode	AI	30/01			Pro	oject	t title	Ar	nnual	site s	safet	y insp	pectio	on				
Brie	ef de	scrij	ptior	۱																	
Anr	ual s	safet	y ins	pecti	on o	f site	infra	astruc	cture	;											
Pro lead		PO	SM	Del	liver	ed by	y M	IW]					et							[]
			Y	ears	acti	ve								Мо	onth	s act	tive				
18/ 19	19/ 20	20/ 21	21/ 22	Approval date infrastructure does not prevent a hazard to visitors. an annual repair and maintenance programme which will be more proactive than reactive the annual repair and maintenance programme which will be more proactive than reactive the table of the year. The provided of the			F	М													
App by	orove	ed	Μοι	isehc	old Co	onser	vator	s		Appr	Budget code M J J A S O N D J F M J J A S O N D J F M M J J A S O N D J F M M J J A S O N D J F M Image: Construct of the state of the st										
Pro	ject	aims	5																		
1. 2.																ore p	proact	ive th	ian re	eactive	e,
Det	ailec	l pro	ject	des	cript	ion															
1. 2. 3.	o Ir	ut du nform	iring t ation	to be	ear. e reco	orded	l on a	stan	dard	ised b	asis i	dentif	ying i	risk le	evel a	and a	ction	need	ed.		
	ject	map	/plai	าร																	
N/A																					
Lin	ks to	add	litior	nal ir	nforr	natic	on														
N/A																					

Pro	ject	ref c	ode	AI	30/02	2		Pro	oject	title	Тг	ee sa	ifety i	inspe	ction						
Brie	ef de	scri	otior	1																	
	oectio nage		tree	s on	the s	site to	o ens	sure t	hat l	hazaı	rds po	osed	by d	ead	, dis	ease	d and	d dyiı	ng tre	ees is	6
Pro leac		PO	SM	Del	iver	ed by	M	W				udge ode	et		[]]
			Ye	ears	activ	ve								Мо	onth	s act	ive				
18/ 19	19/ 20	20/ 21	21/ 22	22/ 23	23/ 24	24/ 25	25/ 26	26/ 27	27/ 28	А	М	J	J	А	s	0	N	D	J	F	М
App by	orov	ed	Mousehold Conservators Approval date [15/06/18] Priority Must																		
Pro	ject	[Mousehold Conservators] Approval date [15/06/18] Priority [Must]																			
1. 2. 3.	 Approval date [15/06/18] Phonty [Must] roject aims To ensure that the trees on the site are inspected on a regular basis to identify any hazardous trees to enable work to be carried out to manage the risk posed to visitors and property. To carry out tree safety inspections in accordance with the Council's Tree Safety Policy to ensure industry best practice and insurance requirements are fulfilled. 															es to					
Det	aileo	l pro	ject	dese	cript	ion															
	2. : /	reas. ssues rbori	s ider cultu	ntified ral tea	whic am.	h rec	luire f	urthe	r pro	fessio	onal ir	onthly spect ouseł	tion to	o be	pass	ed to	Norw	rich C	ity C	ounci	
Pro	ject	map	/plar	าร																	
Insp	ectio	n zor	ies m	ap b	e inse	erted															
Lin	ks to	ado	litior	nal ir	nform	natio	on														

Pro	ject	ref c	ode	AI	30/03	3		Pro	oject	title	R	lisk as	sess	ment	S						
Brie	ef de	escri	ptior)																	
Risl	k ass	sessr	nent	s pro	duce	ed an	d rev	viewe	ed												
Pro lea		NH]	De	liver	ed by	y [N	IW				Budg code	et							[]
			Ye	ears	acti	ve								Mo	onth	s ac	tive				
18/ 19																М					
App by	20 21 22 23 24 25 26 27 28 A M J J A S O N D J F M proved Mousehold Conservators Approval date [15/06/18] Priority Must Must																				
Pro																					
1.	y roject aims															he					
Det			ject	des	cript	ion															
	2. F a	Risk a an inc	isses ident	smer	nts re	viewe	ed ba	sed o	n risk		l or v	rities o vhen tl				jes ir	ı legis	latior	n or fo	ollowir	ıg
Pro	ject	map	/plar	าร																	
Lin	ks to	o ado	litior	nal ir	nforr	natic	n														

Project ref code AP20/01 Project title New management plan
Brief description
Develop annual budget for delivering annual work programme
Proj lead POSM Delivered by POSM, MW Budget code
Years active Months active
18/ 19 19/ 20 20/ 21 21/ 22 22/ 23 23/ 24 24/ 25 25/ 26 26/ 27 27/ 28 A J J A S O N D J F M
Approved by Mousehold Conservators Approval date 15/06/18 Priority Must
Project aims
1. To produce a new management plan to be adopted and in place for the start of financial year 2028
Detailed project description
The project will developed in stages over the year involving the Mousehold Conservators management Subgroup to develop the plan in stages with each stage being approved by the Mousehold Conservators.
The basic stages will be expanded with timescales nearer the time.
Where are we now? Revision of factual information
Where are we going? Review vision Review objectives
How will we get there? Review and develop management prescriptions Review and develop projects Consultation
How will we know when we get there? Recording and monitoring
Publish document
Project map/plans
Links to additional information

Project specification produced Revised Page 46 of 172

14/11/17SM 25/05/18

N/A

	ject	ref o	code	AP	20/02			Proje	ect title		Manag	eme	nt pla	n re	view					
Bri	ef de	escri	ptior	n																
Anr	nual i	revie	w of	mana	agemo	ent p	olan													
Pro lea		PO	SM	Deli	ivere	d by	PC	DSM, N	/W		Budg code	et		[]					[]
			Y	ears a	activ	е							Mo	onth	is ac	tive				
18/ 19	19/ 20	20/ 21	21/ 22	22/ 23		24/ 25	25/ 26		7/ 8 A	М	J	J	А	s	0	N	D	J	F	М
Apj by	pproved y Mousehold Conservators Approval date 15/06/18 Priority Must																			
To nee nee Rev at th	eviev d to k rision	d pro w the be ma s will buser	mana ade b	desc ageme ased c evelop	ent pla on cha	on an as ange ith th	s requ s in le	uired er egislati	emains nsuring i on, resc d Conse time the	it ren ource	nains a s and ors Ma	a dyn best anage	amic pract	worl	king o	docum	nent.	Revis	sions r approv	nay
ucv	elope	ed.			valor		0			e pre	cpt is i	seia	nd the				orogra	amme	Ð	

Project	ref c	ode:	AF	P21/0	2]		Proj	ect	title	Be	ench	and s	seat p	provis	sion					
Brief d	escri	ptio	า																	
Provisio	on of	seati	ng a	t agr	eed I	ocati	ons a	cros	ss the s	ite.]									
Proj lead	[N⊦	1]	Deliv	/ere	d by		IW]				udg ode	et	4210)20 2	2090	Bı £s	ıdge	t	[]
		Y	ears	acti	ve								Мо	onth	s act	tive				
[18/ 19/ 19 20	20/ 21	21/ 22	22/ 23	23/ 24	24/ 25	25/ 26		27/ 28	АЛ	Л	J	J	А	S	0	N	D	J	F	М
Approv by	/ed	Μοι	usehc	old Co	onser	vators	S]		Approv	/al	date		15/0)6/18		Prior	ity	S	hould	4
Project	y i i i i i i i i i i i i i i i i i i i																			
〔 1.																				
2.																				
	 Locations for future benches to be agreed by committee. 															ent				
Detaile	d pro	oject	des	cript	ion															
2. 3. 4.	Revie Identi Map l	w exi fy app ocatio	sting propr	locat iate s f exis	tions pecif	of sea icatio etain,	ating a ns for (nd if each ng re	t, bench f necess n locatic emove, cation	sary on.	/ rem	ove a	and re							
Project	map	/pla	ns																	
INSERT	MAP	SHC	WIN	G SE	ATIN	G LO	CATIC	NS	AND F	UT	URE	PRO	VISIO	N						
Links t	o ado	ditio	nal ir	nforr	natio	on														
I																				

Pro	ject	ref c	ode	AF	P21/0	3		Pro	oject	title	V	olunte	er st	rateg	у						
Bri	ef de	scri	ptior	า																	
	deve olven					ting t	o the	e mar	ketir	ng, in	creas	sing, ı	reter	ntion	and	devl	opme	ent o	f volu	untee	r
Pro lea		PO	SM	De	iver	ed by	y N	1VV				Budge ode	et		[]					[]
			Y	ears	activ	ve								Mo	onth	s aci	tive				
18/ 19	19/ 20	20/ 21	21/ 22	22/ 23	23/ 24	24/ 25	25/ 26	26/ 27	27/ 28	А	М	J	J	A	s	0	Ν	D	J	F	М
Apj by	orov	Modsenoid Conservators Approvar date [13/00/18 Phonty [Should															•				
Pro	bject aims																				
1. 2. 3. 4.	1. [• 1 • 1 • 1	ncrea Retair Devel d pro Devel ncrea Retair	op a op a se av op a se av on volu	olunte inteer olunte strate warer olunte	eer in rs ers ir eript egy ba ness eer in rs	volve n skill ion ased of vol volve	ment s and on in unter ment	d the r dustr er opp	ange y bes portu	st prac	ctice t	s that o: s that									
	vject ks to				nforr	natio	on														

Pro	ject	ref c	ode	AF	P21/0	4		Pro	jec	t title	S	ignag	je an	d inte	erpre	etatio	on s	strate	gy			
Bri	ef de	escri	ptior	ו																		
		lop a ative						ation s	stra	tegy t	o gui	de th	ne de	evelo	opme	enta	and	l pro	visic	n of		
Pro lea	j		SM		iver	Ū		100				Budg ode	et		[]]					[]
			Y	ears	activ	ve								Μ	ont	hs a	acti	ve				
18/ 19	19/ 20	20/ 21	21/ 22	22/ 23	23/ 24	24/ 25	25/ 26	26/ 27	27/ 28	А	М	J	J	A	s	C	D	N	D	J	F	М
Ap by																						
Pro	Project aims To ensure that all signage, information panels and leaflets etc is recognisable as being the Mousehold																					
2. 3. Def	aileo • 1 • 1	Conse Strate A Mou d pro To de To de rom t	velop velop he M	ors. pproa old Co deso a str a bra ousel key a	eript ach fconser eript ategi and a hold (c app nd co cons nces	prov s bra proac plour ervat and l	ision c nd h to th scher	ne pl ne s	format rovisic o that ages.	ion o n of i all in	n the nform forma	heat nation	h. Ke n anc prov	ey m d key ided	essa / auc is e	ages dien	s etc aces y rec	to the	e hea sed a	th. Is bei	
		map o ado			nform	natio	on															

Pro	oject	ref c	ode	AF	P21/0	5		Pro	oject	t title	A	ccess	hubs	6							
Bri	ef de	escri	ptior)																	
То	deve	lop "	Acce	ss H	lubs'	' to th	ne he	eath a	at the	e mai	n visi	tor ar	rival	poir	its.						
Pro lea		PO	SM	De	liver	ed b	y N	100				ludge ode	et		[]					[]
			Y	ears	acti	ve								Мс	onth	s act	tive				
18/ 19	19/ 20	20/ 21	21/ 22	22/ 23	23/ 24	24/ 25	25/ 26	26/ 27	27/ 28	А	М	J	J	А	s	0	Ν	D	J	F	М
Ap by	prov	ed	Μοι	isehc	old Co	onser	vator	s		Appr	oval	date		15/0)6/18	F	Prior	ity	S	nould	
Pro	oject	aim	S																		
1.										arrive mana			to ori	entat	e the	emsel	ves a	and pi	ovide	e key	
Det	aile	d pro	oject	des	cript	ion															
	• 7	The d	etaile	d pro	oject	descr	iption	n will k	be de	evelop	ed as	part o	of the	e sco	ping	work	for th	nis pro	oject.		
Pro	oject	map	/plai	าร																	
Lin	ks to	o ado	ditior	nal ir	nforr	natio	on														

Proj	ect	ref c	ode	AF	P50/0	1]		Pro	ject	title	N	ehicle/	on s	ite po	olicy]					
Brie	f de	scri	ptio	n																	
Prep	are,	, revi	ise p	lan, :	safet	y.]															
Proj lead		WS	6]	Deliv	vere	d by		IW,.				Budge code	et				Bu £s	Idge	t	[]
			Y	ears	acti	ve								Мо	onth	s act	tive				
	Mousehold Conservators Approval date [15/06/18] Priority [Must															М					
App by	20 21 22 23 24 25 26 27 28 A M J J A S O N D J F M															•					
Proj	ect	aims	5																		
1	. т	o ha	ve pr	oced	ures	in pla	ce to	allow	safe	e vehio	cle a	ccess	to the	e site							
Deta	ilec	l pro	ject	des	cript	ion															
1 2 3 4	2. А 8. А	ll vel Il vel	hicles hicle	s ente drive	ering rs mu	the si ist ha	te mu ve sig	ust hav gned v	ve th vehic		miss site	laws ion of risk as				ounc	sil.				
Proj	ect	map	/pla	ns																	
[
Link	s to	ado	litio	nal iı	nforr	natio	on														

Proje	ect	ref c	ode	AF	250/0	2		Pro	oject	t title	Т	ree sa	afety i	inspe	ction	polic	cy rev	riew			
Brief	de	scri	otior																		
Revie	ew t	he tr	ee s	afety	v poli	су															
Proj lead		PO	SM	Del	iver	ed by	y	IW, A	0			ludge ode	et		[]					[]
			Ye	ears	activ	ve								Мс	onthe	s act	tive				
	19/ 20	20/ 21	21/ 22	22/ 23	23/ 24	24/ 25	25/ 26	26/ 27	27/ 28	А	М	J	J	А	S	0	N	D	J	F	М
Appr by	ονε	ed	Mou	iseho	old Co	onser	vator	s]		Арр	roval	date		15/0)6/18] F	Prior	ity	M	ust	
Proje	ecta	aims	5																		
1. 2. 3.	e T ir T	nable o cai idust o reta	e wor ry ou ry be	k to b it tree st pra andir	be ca e safe actice ng de	rried ety ins e and	out to spect insur	o mai ions i ance	nage n aco requ	the r corda iireme	ted of isk po nce w ents a rood b	sed to ith the re fulf	o visit e Cou illed.	ors a incil's	ind pi s Tree	roper e Saf	ty. ety P	olicy	to en	sure	⊧s to
Deta	iled	pro	ject	deso	cript	ion															
1. 2. 3. 4.	C . T . T . T	ity C o ens o ens o put	ounc sure f sure s t in pl	il's Ti that tl staff a ace a	ree S he ins are tr a robu	afety spect ainec	Polic ion fr I to th cordi	y. equei le sta ng ar	ncy i ndar	s prop d req	otocol oortior uired t g syst	nal to to car	the ri ry ou	sk zo t thei	one. r role	as io	dentif	ied in	the p	oolicy.	
Proje	ect	map	/plar	າຣ																	
Inspe	ctior	ז zon	ies m	ap be	e inse	erted															
Links	s to	add	litior	nal ir	nforn	natic	on														
Link t	o Mo	ouse	hold I	Heath	n Tre	e Saf	ety P	olicy.													

Pro	ject	ref c	ode	AF	P60/0	1		Pro	oject	t title	Ar	nnual	work	c prog	gramr	ne					
Brie	ef de	scri	ptior																		
Dev	elop	ann	ual w	/ork	prog	ramn	ne														
Pro lead		PO	SM	Del	iver	ed by	/ P	OSM	, MV	/]		udge ode	et		[]					[]
			Ye	ears	activ	ve								Мс	onthe	s act	ive				
18/ 19	19/ 20	20/ 21	21/ 22	22/ 23	23/ 24	24/ 25	25/ 26	26/ 27	27/ 28	А	М	J	J	A	S	0	N	D	J	F	М
App by	orove	ed	Μοι	isehc	ld Co	onser	vator	s]		Аррг	oval	date		15/0	6/18]	Priori	ity	M	ust]	
	ject	aims	5																		
1. the											ribute al and							ment	objeo	ctives	in
Det	ailec	l pro	ject	dese	cript	ion															
and Con The Prin Proj Proj Brie Loca Map Bud Mor Proj	finan serva annu ary c ect si rity ect re ect til f dese ation	cial r ators al wo object tatus ef coo tle criptio tion ctive ead	esou Mana ork pr tive it le on of	rces a agem rogran help: work	availa ent S mme s to c	able. Subgro	The c oup fo ach p	lraft v or app	vork prova	progra	consid amme ne Jan de:	will b	be de	velop	oed w	ith th	ie Mo	useh	old		
whe Cas invo subj	re tim es wh Iving ect to	neline nich r the H o no i	ess of equir lead ncrea	a de e a d of ne se in	cisio ecisio ighbo total	n is n on to ourho budg	ot an be m od se jet pr	issue ade i ervice ovisio	es. n bet s and on a	tween d the nd firs	meet chair a t takir busir	ings v and vi ng the	will be ice-cl e mat	e mao hair c ter to	de un If the the r	ider o Mou mana	lelega sehol igeme	ated p d Cor ent St	oowe nserv ubgro	rs vators oup ur	

Project map/plans

N/A

Links to additional information

\\city.norwich.gov.uk\Share\Democracy\Council & Cttee\Drafts\Mousehold Heath Conservators\2016\2016-01-22\REP MHC 07 Terms of reference 2016-01-22.docx

\\city.norwich.gov.uk\Share\Democracy\Council & Cttee\Drafts\Mousehold Heath Conservators\2016\2016-01-22\REP MHC 07 Terms of reference APPENDIX 2016-01-22.docx

Pro	ject	ref o	code	AF	P60/0	2		Pro	ojec	ct title	e A	nnual	work	, proę	gram	me m	nonito	ring			
Bri	ef de	escri	ptio	ו																	
Мо	nitor	deliv	ery o	of the	e wor	k prc	ogran	nme	duri	ing th	ie yea	r									
Pro lea		PO	SM	De	iver	ed by	y P	OSM	, MV	N		udge ode	et		[]					[]
			Y	ears	activ	ve								Мо	onth	s ac	tive				
18/ 19	19/ 20	20/ 21	21/ 22	22/ 23	23/ 24	24/ 25	25/ 26	26/ 27	27/ 28		М	J	J	Α	S	ο	N	D	J	F	м
App by	orov	ed	Μοι	usehc	old Co	onser	vator	s]		Арр	roval	date		15/0)6/18	;] 	Prior	ity	[N	lust	
1.	7	Гo en	sure	that t	he ar	inual	work	plan	is d	eliver	ed eac	h yea	ar.								
Det	aileo	d pro	biect	des	cript	ion															
To r will and	nonit reduc repo	or pro ce the rted t	ogres e risk to the	s del of the	iverin e wor serva	g the k pro	gram	me n	ot b	eing d	imme o Ielivere o to se	ed. It v	will al	so ei	nable	e issu	es ar	ising	to be	e ident	
Mor	nitorir	ng of	the a	nnual	work	c prog	gramr	ne wi	ill be	e alon	gside /	\F00/	02 bi	udget	mor	nitorir	ng.				
Pro	ject	map	/pla	ns																	
N/A																					

Links to additional information

Pro	ject	ref c	21 22 23 24 25 26 27 24 Mousehold Conservators Image: Mousehold Conservators Image: Mousehold Conservators Image: Mousehold Conservators Image: Mousehold the Mousehold Conservators each year. Image: Mousehold Conservators Image: Mousehold Conservators Image: Mousehold the Mousehold Conservators each year. Image: Mousehold Conservators Image: Mousehold Conservators Image: Mousehold the Mousehold Conservators each year. Image: Mousehold Conservators Image: Mousehold Conservators Image: Mousehold the Mousehold Conservators each year. Image: Mousehold Conservators Image: Mousehold Conservators Image: Mousehold the Mousehold Conservators each year. Image: Mousehold Conservators Image: Mousehold Conservators Image: Mousehold the Mousehold Conservators each year. Image: Mousehold Conservators Image: Mousehold Conservators Image: Mousehold the Mousehold the Mousehold Conservators Image: Mousehold Conservators Image: Mousehold Conservators Image: Mousehold the Mouse						oject	title	М	ouseł	nold (Conse	ervat	ors m	neetir	g			
Brie	ef de	scri	ptior	1																	
Μοι	useho	old C	Conse	ervat	ors r	neeti	ng														
Pro lead		PO	SM	Del	iver	ed by	P	OSM,	, MW	/]		ludge ode	et		[]					[]
			Y	ears	activ	ve								Мо	onthe	s act	ive				
18/ 19	19/ 20	20/ 21		-		-			27/ 28	А	М	J	J	А	S	0	Ν	D	J	F	м
App by	orove	ed	Μοι	useho	old Co	onser	vator	s]		Appr	oval	date		15/0)6/18] F	Prior	ity	M	ust	
Pro	ject	aims	5																		
2.	seho T	ld Co o en	onser able 1	vator: the M	s eac louse	h yea hold	ar. Cons											•			I
Det	ailec	l pro	ject	deso	cript	ion															
Α ρι	ıblic r	neeti	ing w	ith pe	ople	allow	ed to	ask a	a que	estion	once	every	/ 6 m	onthe	5.						
Ser	viced	by D	emod	cratic	servi	ces.															
Draf	t repo	orts a	are to	be w	ith D	emoc	ratic	servio	ces 1	0 wor	king (days b	pefor	e the	date	of th	e me	eting.			
Jun App App Prov Mou Mou	e ointm ointm vision seho seho	ient c ient c ients al ou Id He Id Co	of cha of vice to ma t turn eath v onser	air e-cha anage i for fi vork p	emen inanc orogra	ial ye amm	ar e upd	ate													
Bud		onito				amm	e upd	ate													
Prec Ann	ual w																				
	get m			vork p	orogr	amm	e upd	ate													

Project map/plans

N/A

Links to additional information

Norwich City Council Act 1984

Pro	ject	ref o	ode	AF	> 80/0	2		Pro	ojec	t title	М	ousel	nold (Cons	ervat	ors S	ubgro	oup n	neetii	ngs	
Brie	ef de	escri	ptior	ו																	
Мо	useh	old C	Cons	ervat	ors S	Subg	roup	mee	ting												
Pro lea	-	PO	SM	De	liver	ed b	y P	OSM	, MV	v]		udg ode	et		[]					[]
			Y	ears	acti	ve								Мс	onth	s act	ive				
18/ 19	19/ 20	20/ 21	21/ 22	22/ 23	23/ 24	24/ 25	25/ 26	26/ 27	27/ 28	A	М	J	J	А	S	ο	N	D	J	F	М
App by	orov	ed	Μοι	useho	old Co	onser	vator	s		Аррг	roval	date		15/0)6/18]	Priori	ity	M	ust	
Pro	ject	aim	5																		

- To provide a mechanism for consulting on issues arising between Mousehold Conservators meetings. 1.
- To assist with the development and delivery of the annual work programme. 2.
- 3. T exercise the devolved power between Mousehold Conservators meetings

Detailed project description

1 Membership

Members of the Mousehold Heath Conservators management sub-group shall be appointed by the a. Mousehold Heath Conservators at the beginning of the civic year;

b. The Mousehold Heath Conservators management sub-group will consist of the chair and vice chair of the conservators and up to three other conservators (at least half the members to be city councillors).

c. The sub group will elect its chair and vice chair at its first meeting in each civic year.

2. **Attendance at Meetings**

- Any other Mousehold Heath Conservator may attend sub-group meetings; a.
- The Mousehold Wardens will attend as will other officers as required and the meetings will be minuted. b.
- Others shall attend by agreement of the sub group chair; c.

3. **Frequency of Meetings**

At least one meeting shall be held between each of the full meetings of the Mousehold Heath a. Conservators.

b. The schedule of meetings shall be agreed by the Mousehold Heath Conservators at the beginning of the civic year

Responsibilities 4.

To develop the work programme and specific pieces of work to meet the objectives contained within a.

> Project specification produced 14/11/17SM Revised Page 60 of 172

25/05/18

the Mousehold Heath management plan for approval by the Mousehold Heath Conservators;

b. To review the implementation of the annual work programme;

c. To inform decisions required outside of the full Mousehold Heath Conservators meetings that are in line with the conservator's scheme of delegation/devolved power.

5. Reporting

a. The Mousehold Heath Conservators management sub-group minutes will be will submitted to the Mousehold Heath Conservators for its recommendations to be considered.

Project map/plans

N/A

Links to additional information

2016 01 22 Minutes approving ToR

2016 01 22 ToR report

2016 01 22 ToR report appendix

Pro	ject	ref c	ode	AF	R01/0	01]		Pro	ject	title	0	Car Pa	rk su	rfacir	ng rev	/iew]				
Bri	ef de	scri	ptior	۱																	
То	inves	stigat	e alt	ernat	tive o	car p	ark s	urfac	ing, i	incluc	ding	all pu	ıblic	car p	barks	;]					
Pro lea		NH		Deliv	/ere	d by	M	W				Budg code	et]			Bı £s	Idge	t	[]
			Ye	ears	acti	ve								Mo	onth	s ac	tive				
18/ 19	19/ 20	20/ 21	21/ 22	22/ 23	23/ 24	24/ 25	25/ 26	26/ 27	27/ 28	А	М	J	J	A	s	0	Ν	D	J	F	М
Ap by	orov	ed	Μοι	usehc	old Co	onser	vators	s]		Appr	ova	l date		15/0	06/18]	Prior	ity	C	ould]
Pro	ject	aims	5																		
				estiga Icross			itive h	ard s	urfac	ing ai	nd m	nainter	ance	e regi	mes	and I	ifetim	e cos	sts foi	r all pu	ıblic
Def	aileo	d pro	ject	dese	cript	ion															
	2. F 3. C 4. L	Reque Calcu Look i	est co late li nto a	osting fetim ny gr	for v e cos ants	variou sts availa	s surf able.	facing	reco	f re so omme fundir	nda	cing co tions.	ompa	inies.							
Pro	ject	map	/plai	ns																	
[
Lin	ks to	o ado	litior	nal ir	nforr	natio	on														
Ι																					

Pro	oject	refo	code	A	R01/0)2		Pro	oject	t title	F	Public	toilet	prov	ision	revi	ew					
Bri	ef de	escri	ptio	า																		
		ew th ed in				on to	dete	ermin	e if t	the to	ilets	s will b	e re	taine	d ar	id if	so a	re	imp	orove	ed an	d
Pro lea	oj		SM		liver	ed b	y F	POSM	, MV	/]		Budg code	et		[]							[]
			Y	ears	acti	ve								M	onth	is a	ctive	e				
18/ 19	19/ 20	20/ 21	21/ 22	22/ 23	23/ 24	24/ 25	25/ 26	26/ 27	27/ 28	A	М	J	J	A	s	0	N		D	J	F	М
Ap by	prov	ed	Μοι	useho	old Co	onser	vator	rs		Appr	ova	l date	•	15/	06/18	3	Pric	ori	ty	[N	lust	
Pro	oject	aim	S																			
1. 2. 3.	-	Го ех	plore	the c	ption	s for	the r	g the nanag in pla	jeme	ent of t	he to		rogra	ımme).							
Det	taile	d pro	oject	des	cript	ion																
	• ·	The d	etaile	ed pro	oject (descr	iptior	n will k	be de	evelop	ed a	is part	of th	e sco	ping	wor	k for	thi	is pr	oject		
Pro	oject	map	/pla	ns																		
Lin	ks to	o ado	ditio	nal i	nforr	natio	on															
		Jau				naulo	711															

Pro	oject	refo	code	AF	R01/0)3		Pro	ojec	t title	F	ormal	and	inforr	nal s	ports	prov	ision	revie	w	
Bri	ef de	escri	ptio	า																	
			e cur he pr						anc	l infor	mals	sports	s pro	visio	n on	the	heat	h to i	ident	ify ar	y
Pro lea	oj 🛛		SM]		liver			OSM	, MV	V]		Budge ode	et		[]]
			Y	ears	acti	ve								Мо	onth	s ac	tive				
18/ 19	19/ 20	20/ 21	21/ 22	22/ 23	23/ 24	24/ 25	25/ 26	26/ 27	27/ 28	А	М	J	J	A	s	0	Ν	D	J	F	М
Ap by	prov	ed	Μοι	useho	old Co	onser	vator	s		Appr	oval	date		15/0)6/18		Prior	ity	[N	lust	
	oject	aim	s																		
1. 2. De t	7	Γo de		ne wl	hat pi	rovisi						me ba p over		life of	f the	plan	to me	eet vi	sitors	need	s.
	• -	The d	letaile	ed pro	oject (descr	iptior	n will k	be de	evelop	ed as	s part (of the	e sco	ping	work	for th	nis pr	oject	-	
Pro	oject	map	o/pla	ns																	
Lin	ks to	o ade	ditio	nal ii	nforr	natio	on														

Pro	ject	ref c	ode	AF	R01/C)4		Pro	oject	t title	S	Seat ar	nd be	nch s	spons	sorsh	ip scł	neme			
Brie	ef de	scri	ption																		
Dev	relop	a be	ench	spor	nsors	ship s	scher	ne fo	or pe	ople	who	wish	to do	onate	a se	eat/b	ench	i to th	ne he	eath.]
Pro lead		NH		Deliv	/ere	d by	N	1HW]			Budge code	et		[]		Bu £s	Idge	t	[]
			Ye	ears	acti	ve								Мо	onth	s ac	tive				
18/ 19	19/ 20	20/ 21	21/ 22	22/ 23	23/ 24	24/ 25	25/ 26	26/ 27	27/ 28	A	М	J	J	A	S	0	N	D	J	F	М
App by	orov	ed	Mou	sehc	old Co	onser	vator	s]		Appr	ova	l date		15/0)6/18		Prior	ity	S	hould]
	Mousehold Conservators Approval date 15/06/18 Priority Should ject aims To enable enquiries relating to the provision of a seat/bench on the heath to be dealt with quickly without every request requiring approval by the Conservators. To deliver the aims of AP21/02 relating to strategic seat and bench provision. Priority Should																				
1. 2. 3. 4. Det 1. 2. 3. 4.	ν Τ T ailec Γ Α ft C F	vithou o de o be ayme o ma o ma l pro o en agree undin Calcu Prepa	it eve liver ti clear ent. ike the ject of able s what g bein ate co re T& - - -	ry re- he ai about e pro desc eats type ng pr osts type ng pr osts C of abl und dec me no ber the sea on to c	quess ms o ut the ocess and of se ovide for pr spon e to o dertal cision moria furthe nch/s loca ating. occa	t requ f AP2 cost an o ion benc eat an eat an ovision sorsh carry ke to n on v al pla eat. tion c sions s will	iring 21/02 of the nline hes to nd be on an nip to out re repla vhat is que c ms of of the be m	appro relati e ben electi o be p nch w d inst be sig eason ce se s a re s a re s a re flowe bencl e may	oval I ng tc ch a ronic provid vill be allat gnec able ats v asor e inst ers o h/sea v be a	by the ostrate and the one ded and e insta ion of prior basic vhich able i able i able i alled r mem at will a need	Con egic : con egic : con egic : egic : e egic : e egic : e egic : e e e e : e e e : e e : e e : e : e :	servat	ed at be dat h of t dona sed k e ma ch. e atta ation	loca he lo at/be ted b beyor ide b achec appr t for r	tions catio nch. ench d ec y the l or p oved mana	sion. gree iden ns or hes, b onon Mou laced by th	s to w tified n the l nut ca nic re sehol d on c ne con ent re	/hen r in AP neath nnot, pair o d Wa or arou	nakir 21/0 subj unfo r sto r den und t ators	ng 2. ect to rtunati len. Ti s. he	ely, he
r			/plar		GRF	FD 4	S PA)F PI	ROJE	CT S	SEAT A		BENI	CH P	RO\/			BE II	NSER	TED
HEF	RE								,												
Lin	ks to	ado	lition	al ir	nforr	natio	on														
I																					

Project specification produced Revised Page 66 of 172 09/02/2018SM 25/05/18

Proj	ect I	ref c	:ode	A	R01/0)5		Pro	ojec	t title		Britan	nia c	ar pa	rk	orov	visio	n rev	iew				
Brie	f de	scri	ptio	۱																			
To re	eviev	w the	e pro	visio	on of	a cai	r par	k at E	Brita	nnia F	Roa	d											
Proj lead		PO	SM	De	liver	ed b	y F	POSM	, MV	V]		Bude code				[]						[]
			Y	ears	acti	ve								N	lor	nths	s ac	tive					
	19/ 20	20/ 21	21/ 22	22/ 23	23/ 24	24/ 25	25/ 26	26/ 27	27/ 28	А	М	J	J	A		s	0	Ν	D	J		F	М
App by	rove	ed	Μοι	useho	old Co	onser	vato	rs		Appr	'OVa	al dat	е	15	/06	/18		Prio	rity		Mu	st	
Proj	ect a	aims	8																				
1. 2. 3.	th T	ie he o en	eath.	the c						car pa reduc										ls of	vist	iros	to
Deta	ailed	pro	oject	des	cript	ion																	
•	• Т	he d	etaile	ed pro	oject	descr	iptior	n will t	be de	evelop	ed a	as par	t of th	ne sc	opi	ng ۱	work	for t	his p	rojec	xt.		
Proj					oforr	natio	n																
	10-110	aut				meuro																	

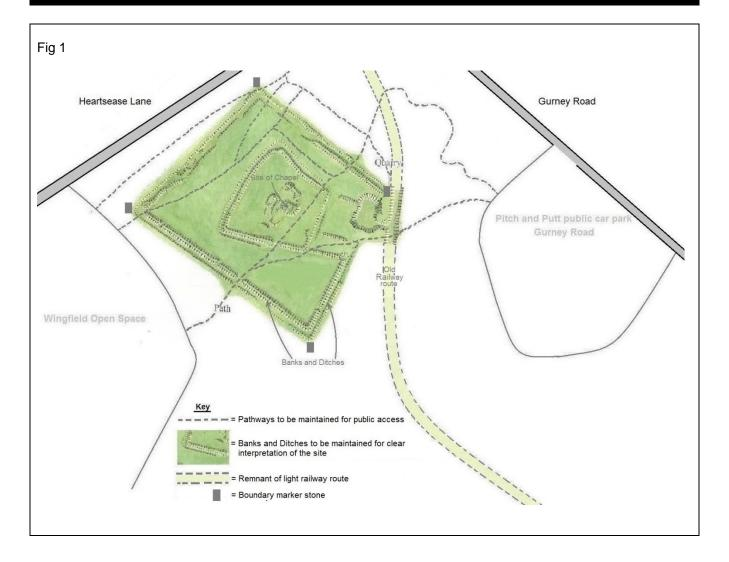
Pro	ject	ref c	ode	M	C03/0	01]		Pro	oject	title	S	St William's Chapel -vegetation cutting										
Brief description																						
Manage cultural features, earthwork, by cutting vegetation																						
Pro lead		WS	6]	Deliv	elivered by				W, VOL.			Budget code			Budget £s							
	Years active									Months active												
18/ 19	19/ 20	20/ 21	21/ 22	22/ 23	23/ 24	24/ 25	25/ 26	26/ 27	27/ 28	А	М	J	J	А	S	0	N	D	J	F	М	
Approved by Mousehold Conservators Approval date 15/06/18 Priority Must																						
Pro	Project aims																					
1.	1. To improve and maintain public access routes and the interpretation of the site.																					
2. To implement the St Williams' Chapel Management Plan by Norfolk County Council's Historic Environment Service as agreed by the Mousehold Heath Conservators.																						
Det	Detailed project description																					
 Keep paths, banks and viewpoint areas open by selective cutting of vegetation with brushcuttersnot mowers There must be no breaking of the ground surface to comprise the integrity of the site. 																						
Project map/plans																						
Links to additional information																						
K:\L	eisur	e and	d Cult	ure\F	Parks	& ор	en sp	ace\N	Mouse	ehold	Hea	th\St.	Willia	ams (Chap	el\Ma	inage	ment	plan			

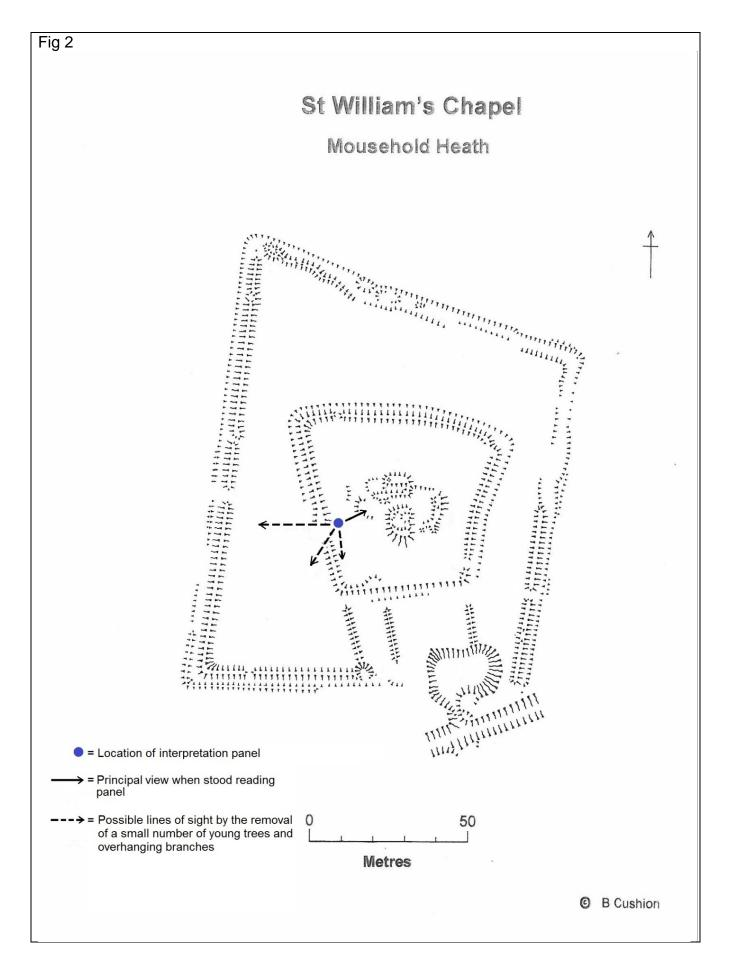
Project ref code MC03/02						Pro	ject	title	S	St William's Chapel – Scrub and tree removal														
Brief description																								
Manage cultural features, earthwork, by felling/cutting trees and scrub.																								
Proj lead WS Delivered by MW, VOL.									[BudgetBudgetcode£s]					
Years active												Months active												
18/ 19	19/ 20	20/ 21	21/ 22	22/ 23	23/ 24	24/ 25	25/ 26	26/ 27	27/ 28	А	М	J	J	А	s	0	N	D	J	F	М			
Apj by	orov	ed	Mousehold Conservators Appro									val date [15/06/18] Priority [Must]												
Project aims																								
1.																								
2.																								
Detailed project description																								
<u>Vegetation</u> To improve public access by removing vegetation including bramble, scrub and sapling growth impeding pathway access for the visiting public including all four corner marker stones, banks and ditches of the inner and outer mounds for improving interpretation of the site.																								
All scrub including brambles and saplings should be cut on a regular basis to prevent them spreading and causing root damage. Saplings and scrub should be cut as close to the ground surface as Possible, with roots and stumps left <i>in-situ</i> and treated to prevent regrowth.																								
Trees																								
Established trees growing on the site of the chapel building/buildings will be retained, selected trees will be removed with roots left <i>in-situ</i> and treated preventing regrowth. Any ivy growing on the trees will be monitored. Where necessary, ivy will be cut back to restrict growth and to prevent trees collapsing under its weight. Ivy should be cut as close to the ground surface as possible, with roots left <i>in- situ</i> and treated to prevent regrowth.																								
Selected trees growing on key sight lines from the interpretation panel will be removed along with overhanging branches. Roots left <i>in-situ</i> and treated to prevent regrowth, ref fig 2.																								
Cut	Cut vegetation including brash and cut timber can be taken off site and burnt in adjacent woodland.																							
						nes ca on ag				ected	locat	ions t	o ser	ve as	inve	ertebr	ate h	abitat	s or u	used 1	to			

Project specification produced Revised Page 69 of 172

11/12/17WS 25/05/18

Project map/plans





Project specification produced Revised Page 71 of 172 11/12/17WS 25/05/18

Links to additional information

K:\Leisure and Culture\Parks & open space\Mousehold Heath\St. Williams Chapel\Management plan

Projec	t ref c	code	M	C50/0	01		Proje	ct title	P	avilio	า]								
Brief d	lescri	ptior	า																
Manag	e acc	ess a	and s	urrou	undin	ng are	ea to ar	d arour	nd b	uildin	g.]								
Proj lead	NH	I]	Deliv	/erec	d by	Μ	W CON	1]		Budg ode	et	4210	20 2	2090	Bu £s	Idge	t	[]
		Y	ears	activ	ve							Мс	onth	s act					
18/ 19/ 19 20	/ 20/ 21	21/ 22	22/ 23	23/ 24	24/ 25	25⁄ 26	26/ 27 27 28	// A	М	J	J	A	S	0	N	D	J	F	М
Appro by	ved	Μοι	useho	ld Co	onser	vators	s]	Appro	oval	date		15/0)6/18	.]//	/Prio	rity	M	ust	
Projec	t aim:	5																	
1. 2. Detaile	To en	sure	the le	aseh	older		keep th gations				-	ty in g	good	repa	iir.				
1.	Monite	or the	e exte	rior o	of the	prope	erty and	order ac	dhoc	repai	rs as	requ	ired.						
2.	Carry	out a	adhoc	insp	ectior	ns of j	oathway	s and tra	acks	leadi	ng up	to b	uildin	ıg.					
3.	Monit	or an	y alte	ratior	าร coi	mpror	mising th	ne histor	ical a	appea	iranc	e of tl	he bı	uilding	g.				
4.	Monit	or the	e use	and p	oositi	oning	of signs	, seating	g, be	enches	s and	litter	bins	•					
5.	Monit	or ma	ainten	ance	work	s car	ried out	by the le	ease	holde	er of t	he pa	avilio	n.					
6.	Build	up a	good	work	ing re	elatior	nship wit	h the lea	ase ł	nolder	and	their	staff	. (ML	00/01)			
Projec	t map	/plai	ns																
INSER	ΓΜΑΡ	SHC	WING	g lo	CATI	ON C	F PAVII	-ION AN	ID D	EMIS	E								
Links	to add	dition	nal ir	nforn	natic	on													
\\city.nc	orwich.	gov.u	ık∖Sha	ared I	Folde	ers\Le	isure an	d Cultur	e∖Pa	rks &	oper	n spa	ce\M	ousel	hold I	Heath	Zak	s\Lea	se

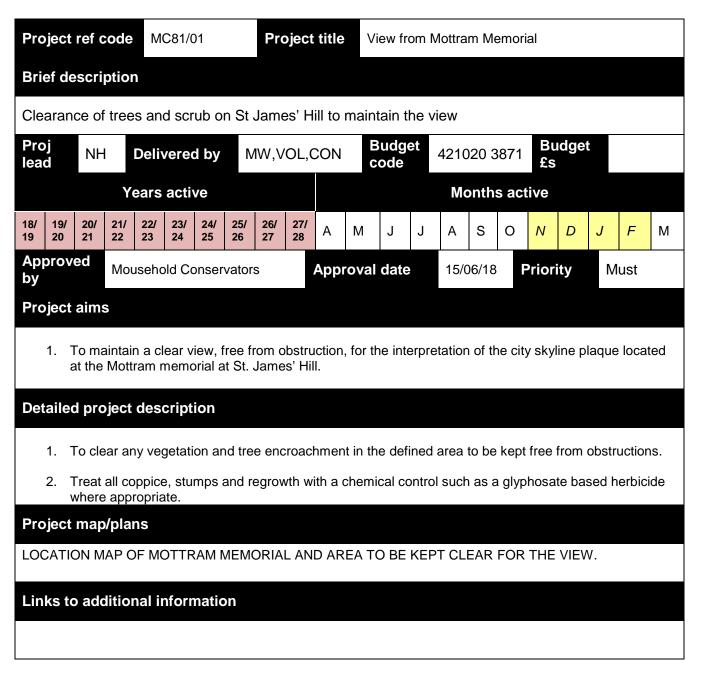
Projec	ct ref code	MC50/02		Project	t title	World	War I	Imen	norial	l plaq	ue				
Brief o	description														
Mainta	ain world wa	r II memoria	l plaque	.]											
Proj lead		elivered by	MV	,VOL,	CON	Budg code	et	4210	20 2	2090	Bu £s	Idge	t	[]
	Ye	ars active						Мс	onthe	s act	ive				
18/ 19 19 20		22/ 23/ 24/ 23 24 25		6/ 27/ 7 28	A	И Ј	J	А	S	0	N	D	J	F	М
Appro by	ved	sehold Conse	rvators		Appro	val date	÷	15/0)6/18] P	Priori	ity	SI	hould	
	t aims														
1.		maintanana	and ror		ke oe or	d whon	roqui	rod							
2.		plaque clear			ns as ai		lequi	ieu.							
3.	To protect th	ne integrity of		norial fo	or our fu	ure gene	eratio	ons, in	reme	embra	ance	of the	ose w	/ho ga	ave
	their lives.														
4.	To maintain	access and o	deliver a	high sta	andard o	of interpr	etatio	n.							
5.	To maintain	to a standard	l not haz	ardous	to users	s of the s	ite.								
]															
Detail	ed project c	description													
1.	Remove any	y graffiti, stick	ers or ar	ny other	items c	bscuring	plaq	lue.							
2.	Maintain and	d remove any	encroad	ching ve	egetation	n includir	ng ov	erhan	ging	tree b	oranc	hes.			
3.	Maintain and	d provide pat	nways le	ading to	o memo	rial ensu	ring c	open a	acces	ss for	all.				
4.	Carry out ad	hoc weekly r	nonitorin	g as pa	rt of pat	rols on tl	ne sit	e.							
5.	Identify read	tive repairs r	equired.												
6.		s will be carri ough NPS No		y the M	ousehol	d warder	ns an	d volu	untee	rs. Sj	pecia	list re	pairs	are	
7.	Encourage a	annual comm	unity Re	membra	ance Da	y service	es.								
Projec	ct map/plan	S													
	DE LOCATIO	N MAP OF F	LAQUE												
Links	to addition	al informati	on												
														1	

Project specification produced Revised Page 74 of 172 14/11/17SM 25/05/18

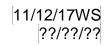
Project specification produced Revised Page 75 of 172 14/11/17SM 25/05/18

Project ref code	MC70/01	Projec	t title	Old qua	arries								
Brief descriptior	ı												
Maintain old quar	ry sites												
Proj lead	Delivered by	MW,VOL		Budge code	et	4210	20 3	871	Bu £s	Idge	t	[]
Y	ears active					Мс	onthe	s act	ive				
18/ 19/ 20/ 21/ 19 20 21 22	22/ 23/ 24/ 23 24 25	25/ 26/ 27/ 26 27 28		J	J	A	S	0	N	D	J	F	М
Approved by	usehold Conser	vators	Approva	l date		15/0	6/18] F	Priori	ity	S	hould]
Project aims													
1. Maintain ar	nd protect old q	uarries											
Detailed project	description												
	nd improve histo y of the site.	orical open qu	arried featu	ires rei	movir	ng en	croad	ching	vege	etation	n enc	ourag	ing
	sion and encou invertebrates.	rage bare ope	en sandy sl	opes, p	orefer	ably	south	ı faci	ng, ei	ncour	aging	g grou	nd
3. Keep open	and maintain c	uarries, incluc	led in the E	arth H	eritag	ge Tra	ail.						
4. Carry out a	idhoc weekly m	onitoring as pa	art of patro	s on th	ie site	Э.							
5. Identify rea	active repairs re	quired.											
	irs will be carrie ough a private		lousehold	warder	is an	d volu	intee	rs. S	pecia	list re	pairs	are	
7. Work in pa	rtnership with G	eological and	other asso	ciated	profe	essior	nal or	ganis	satior	ns.			
Project map/pla	ns												
LOCATION PLAN]												
Links to addition	nal informatio	on											
[

Project ref code	[MC70/02]	Projec	ct title	Tram tr	ack					
Brief description	า									
Maintain and rest	ore tram trac	:k								
Proj lead	Delivered by	MW,VOL	,CON	Budge code	et	421020	0 3871	Budge £s	e t []	
Y	ears active					Mon	ths ac	tive		
18/ 19/ 20/ 21/ 19 20 21 22	22/ 23/ 24/ 23 24 25			1 J	J	A S	s o	N D	J F M	Л
Approved by	usehold Conse	ervators	Approv	al date		15/06/	/18]	Priority	Should	
Project aims										
1. To protect	and enhance	the tram track a	as an histo	orical fea	ture	and ma	aintain a	access to i		
2. To maintai	n and restore	as an open land	dscape fe	ature.						
Detailed project	description									
1. Remove a	ny encroaching	g vegetation.								
	f encroaching o ground leve	trees from ban I.	ks a minir	num of tv	wo m	ietres e	each sid	e to encou	rage sunlight	to
3. Protect from	m erosion and	level out surfa	ce as and	when ne	ecess	sary.				
4. Include in I	main public fo	otpath maintena	ance prog	ramme.						
5. Include in a	any on site inte	erpretation and	promotio	nal mate	rial.					
6. Carry out a	adhoc weekly i	monitoring as p	art of patr	ols on th	e site	е.				
Project map/pla	ns									
[]										
Links to additio	nal informat	ion								



Pro	ject	ref c	ode	M	C81,(02		Pro	ojec	t title	B	eech	Drive)							
Bri	ef de	scri	ptior	۱																	
Mai	nage	cult	ural f	eatu	res,	histo	ric la	ndsc	ape	, fellir	ng/cu	tting.]								
Pro lea		WS	S]	Deliv	/ere	d by	N	1W, \	/OL	• [Budge ode	et		[]		Bu £s	Idge	t]
			Ye	ears	acti	ve								Мо	onth	s act	ive				
18/ 19	19/ 20	20/ 21	21/ 22	22/ 23	23/ 24	24/ 25	25/ 26	26/ 27	27/ 28	А	м	J	J	Α	s	0	N	D	J	F	М
Ap by	orov	ed	Μοι	useho	old Co	onser	vator	s]		Арр	roval	date		20/0	01/18] F	Priori	ity	S	hould	[]
Pro	ject	aims	5																		
1.	Ν	/lainta	ain ar	nd ret	tain a	cces	s alor	ng Be	ech	Drive.											
Det	aileo	d pro	ject	des	cript	ion															
										ion or hen re			n the	Autu	mn.						
Pro	ject	map	/plai	ns																	
[
Lin	ks to	o ado	litior	nal ir	nforr	natic	on														



Pro	ject	ref c	ode	M	C81/(03		Pro	oject	t title		avalry	Trac	ck]							
Bri	ef de	scri	ptior	ì																	
Ma	nage	cult	ural f	eatu	res,	histo	ric la	ndsc	ape,	fellin	g/cut	tting.]								
Pro lea		WS	S]	Deliv	vere	d by	N	1W, \	/OL.			ludge ode	et				Bu £s	Idge	t	[]
			Y	ears	acti	ve								Мс	onth	s act	tive				
18/ 19	19/ 20	20/ 21	21/ 22	22/ 23	23/ 24	24/ 25	25/ 26	26/ 27	27/ 28	A	М		J	A	S	0	N	D	J	F	М
Ap by	orov	ed	Μοι	isehc	old Co	onser	vator	s]		Appr	oval	date		15/0	06/18] F	Prior	ity	S	hould]
Pro	ject	aims	5																		
[1.]	٢	<i>M</i> ainta	ain ar	nd ret	tain a	cces	s alor	ng Ca	valry	/ Tracł	κ.										
Det	1. N 2. (Mainta Cut ba	ack e	kisting ncroa	g trac aching	k by g tree	s and	d scru	ıb wł	ion as nen ree ly sum	quired	d.									
Pro	oject	map	/plai	าร																	
[
Lin	ks to	o ado	ditior	nal ir	nforr	natic	on														

Pro	ject	ref c	ode	M	E01/0	01		Pro	ject	t title	0	Sates,	fenc	ing ar	nd ba	rriers	8]				
Bri	ef de	scri	ptior	۱																	
Pro	vide	and	mair	ntain	gate	s, fer	ncing	and	barı	riers											
Pro lea		NH]	Deliv	vered	d by		1W,V	OL,(CON		Budg code	et	4210)20 2	2090	Bu £s	Idget		[]
			Y	ears	activ	ve								Мо	onth	s ac	tive				
18/ 19	19/ 20	20/ 21	21/ 22	22/ 23	23/ 24	24/ 25	25/ 26	26/ 27	27/ 28	А	М	J	J	A	S	0	N	D	J	F	М
Ap by	orov	ed	Μοι	usehc	old Co	onser	vator	s]		Appr	ova	l date	•	15/0	06/18]	Priori	ity	M	ust	<u> </u>
	ject	aims	5																		
	8	acces	s ont	o the	site.		-					place are no							uthor	ised	
Def	aileo	d pro	ject	des	cript	ion															
	1. (Carry	out a	Idhoc	wee	kly m	onito	ring a	s pa	rt of p	atrol	s on tł	ne sit	e.							
	2. I	dentif	fy rea	ctive	repa	irs re	quire	d.													
		/linor NPS N			ll be (carrie	ed out	: by th	e M	ouseh	old v	varder	ns. S	pecia	list re	pairs	s are o	ordere	ed thi	rough	
Pro	ject	map	/pla	ns																	
INS	ERT	MAP	SHC	WIN	G GA	TE, F	FENC	ING /	AND	BARI	RIER	LOC	ATIC	NS							
Lin	ks to	o ado	litio	nal ir	nforr	natic	on														
Ι																					

Pro	ject	ref c	ode	M	E01/0	2		Pro	ject	t title	В	ollard	ls								
Brie	ef de	scri	ptior	۱																	
Pro	vide	and	main	itain	bolla	rds															
Pro lead		NH		Deliv	/erec	d by	N	IW, C	ON	, VOI		ludg ode	et	4210)20 2	090	Bu £s	ıdge	t		
			Ye	ears	activ	/e								Мо	onth	s act	tive				
18/ 19	19/ 20	20/ 21	21/ 22	22/ 23	23/ 24	24/ 25	25/ 26	26/ 27	27/ 28	А	М	J	J	A	S	0	N	D	J	F	М
App by	orove	ed	Μοι	isehc	old Co	onser	vator	S		Appr	oval	date	÷	15/0	06/18	F	Prior	ity	Μ	ust	
Pro	ject	aims	8																		
1. the s 2.	site.							he site that th									unau	ithoris	sed a	ccess	to
Det	ailec	l pro	ject	des	cript	ion															
1. 2. 3. 4.	lo N C ro F	dentif linor rdere elive eactiv Progra	iy rea repa ed thr er a p ve rep amme	irs wi ough rogra pairs ed wo	repa II be (NPS mme requi orks v	irs re carrie Norv of bo red e vhich	quire d out wich. ollard ach f	by th replacinanci	e Mo cem al ye	ouseh ent. T ear.	old w he nu	arder Imbei	ns an r repl	id voli aced	will d	epen	nd on	the a	mour	nt of	
Pro	ject	map	/plai	าร																	
								DCAT PLAC			ROG	RAM	ME								
Lin	ks to	ado	litior	nal ir	nform	natio	on														

Pro	ject	ref c	ode	M	E02 (01]		Pro	ojec	t title	E	Benche	s/Se	ats/P	icnic	Bend	ches]			
Bri	ef de	scri	ptior	ו																	
Ma	intair	n ben	ches	s, sea	ats a	nd pi	cnic	benc	hes												
Pro lea		NH]	Deliv	vere	d by		1W,V	OL,	NPS		Budge code	et	4210)20 2	2090	Bu £s	dgei	ł	[]
			Y	ears	acti	ve								Мо	onth	s aci	tive				
18/ 19	19/ 20	20/ 21	21/ 22	22/ 23	23/ 24	24/ 25	25/ 26	26/ 27	27/ 28	A	М	J	J	A	s	0	N	D	J	F	М
Ap by	prov	ed	Μοι	usehc	old Co	onser	vator	s]		Appr	ova	date		15/0)6/18]	Priori	ty	M	ust	
Pro	oject	aims	5																		
	1. 1	To ma	aintaiı	n sea	iting t	o ens	sure t	hat th	iey a	are not	a ha	zard to	o use	ers of	the s	site.					
Def	aile	d pro	oject	des	cript	ion															
	1. (Carry	out a	Idhoc	wee	kly m	onito	ring a	is pa	art of p	atrol	s on th	e site	e.							
	2. I	denti	fy rea	ctive	repa	irs as	requ	ired.													
						carrie S Norv		: by th	ne M	ouseh	old v	varden	s an	d volu	untee	ers. S	pecia	list re	pairs	are	
Pro	oject	map	/plai	ns																	
INS	ERT	MAP	SHO	WIN	G SE	ATIN	G LO	CATI	IONS	S											
]																					
Lin	ks to	o ado	litio	nal ir	nforr	natio	on														
Ι																					

Project specification produced Revised

14/11/17SM 31/05/2018

Pro	ject	ref c	ode	M	E04/0	01]		Pro	ojec	t title	Li	itter Pi	ickinę	g]							
Bri	ef de	scri	ptior	۱																	
То	provi	de a	daily	/ litte	r pic	king	servi	ce w	ithin	the b	ounc	dary c	of Mo	busel	nold	Hea	th				
Pro lea		NH		Deliv	vered	d by		IW,N	NE]		Budge ode	et	4210	20 2	651	Bu £s	dgef	ł	[]
			Y	ears	acti	ve								Мс	onthe	s act	tive				
18/ 19	19/ 20	20/ 21	21/ 22	22/ 23	23/ 24	24/ 25	25/ 26	26/ 27	27/ 28	A	М	J	J	Α	s	ο	N	D	J	F	м
Apj by	orov	ed	Μοι	usehc	old Co	onser	vator	s		Appr	oval	date		15/0	6/18]	Priori	ty	M	ust	
Pro	ject	aims	5																		
[1.]		Го ас	hiev	e an	envi	ronm	nenta	l star	ndar	d of c	lean	liness	s that	t is fr	ee fr	om a	all litte	er.			
Det	aileo	d pro	ject	des	cript	ion															
										oick th clearar						1onda	ay to	Frida	y, we	eken	sc
	2. 1	⊺o syr	nchro	onise	opera	ations	s inclu	uding	litter	. colle	ctions	on ve	erges	i.							
	3. 1	To ma	aximis	se the	e amo	ount c	of was	ste ar	ising	, that i	s recy	vcled.									
]		Any ao nade					pped	wast	e fo	und du	iring (operat	tions	will b	e rep	oorte	d and	arrar	ngem	ents	
Pro	ject	map	/plai	ns																	
[
Lin	ks to	o ado	litio	nal ir	nforr	natio	on														
Ι																					

Pro	oject	refo	code	M	E04/0)2		Pro	ojec	t title	[Li	tter bi	ns								
Bri	ef de	escri	ptio	n																	
Pro	vide	and	mair	ntain	litter	bins]														
Pro lea		NH	1]	Deli	vered	d by		1W,N	INE]		udge ode	et	4210	20 2	2651	Bu £s	Idge		[]
			Y	ears	activ	ve								Мо	onth	s act					
18/ 19	19/ 20	20/ 21	21/ 22	22/ 23	23/ 24	24/ 25	25/ 26	26/ 27	27/ 28	Α	М	J	J	A	S	0	N	D	J	F	м
Ар	prov				old Co					Аррі	oval	date		15/0) 6/18		Priori	ity	M	ust	
by Pro	oiect	aim	S							•••				k.					L		
	1.		ovide							acros	s the	heath	enco	ourag	jing v	risitor	s to d	lispos	e of t	heir	
Def	aile	d pro	oject	des	cript	ion															
	1.	All litte	er bin	ns will	be e	mptie	ed on	a dai	ly ba	asis to	ensu	re no	litter	bin is	s mor	e tha	n thre	e qu	arters	s full.	
	2.	The C	Contra	actor	will b	e res	oonsi	ble fo	or the	e supp	ly of r	eplac	eme	nt pla	stic s	sacks	at th	e time	e of e	mptyi	ng.
	:	shall i	ncluc	le rep	blacin	g line	ers, m	issing	, g top	irs to s, ma d the r	intena	ance a	and r	eplac	emei	nt of c	cigare	ette st			
	4.	Ensur	e bin	s hav	/e cle	an up	op aft	er yo	ur do	og stic	kers.										
										bricat rs and									tracto	or if	
		All rep writte						tops	mus	st be r	eplace	ed wit	h like	e for l	ike u	nless	the (Contra	actor	has	
	7.]																			
Pro	oject	map	/pla	ns																	
Litte	er bir	locat	tions	map																	
Lin	ks t	o ado	ditio	nal i	nforr	natic	on														
I																					

14/11/17SM 31/05/18

Pro	ject	ref c	ode	M	E06/0	01]		Pro	oject	t title	Fi	nger	posts	and	wayr	narks	6]				
Bri	ef de	escri	ptior	۱																	
To	insta	ll and	d ma	intair	י wa	ymar	ks ar	nd fin	ger	oosts]										
Pro lea		NH]	Deliv	/ered	d by	M	IW,C	ON,	VOL		udge ode	et	4210	20 3	871	Bu £s	Idget	ł	[]
			Y	ears	acti	ve								Мо	onth	s act	ive				
18/ 19	19/ 20	20/ 21	21/ 22	22/ 23	23/ 24	24/ 25	25/ 26	26/ 27	27/ 28	Α	М	J	J	A	s	0	N	D	J	F	М
Ap by	orov	ed	Μοι	usehc	old Co	onser	vators	s]		Аррі	oval	date		15/0)6/18] F	Priori	ity	S	hould	1]
	ject	aims	5																		
Det Pro	i 2 1 3. 1 2. 2. 3. 4. ject	nform Fo ma hazard Keep Keep Carry dentif Minor Ordere Remo	aintain d to u mate maint oject out a fy rea ed thr ove ar yplan SHC	and n and isers rials r enan desc idhoc active irs wi rough ny gra ns	direc of the used ce co cript wee repa ll be our (affiti c	tions ir fing e site to a h osts to ion kly m irs rea carrie Comm or stic	for vi ger po high q o a m onitor quired d out hunic kers. RKS	sitors osts a juality inimu d. by th ations	, with m. s pa ne M. s Te	vayma h stroi rt of p ouseh am or	n site a arks as ng var atrols nold wa NPS.	s and ndalis on th arden	when m an	n nee Id we e.	eded ather	to en	sure stance	they a	are n	ot a helpii	
		o aut				nauic															

Pro	ject	ref c	ode	M	E06/0	02		Pro	oject	title	G	ate ad	ccess	s rest	rictio	ns					
Brie	ef de	scri	ptior	ו																	
Pro	vide	and	main	Itain	restr	icted	acce	ess s	igns	on ga	ates	and k	barrie	ers							
Pro lea		NH		Deliv	vered	d by	N	IW,C	ON,	VOL		ludge ode	et	4210)20 3	3871	Bu £s	dget		[]
			Y	ears	acti	ve								Mo	onth	s act	ive				
18/ 19	19/ 20	20/ 21	21/ 22	22/ 23	23/ 24	24/ 25	25/ 26	26/ 27	27/ 28	A	М	J	J	A	s	0	N	D	J	F	М
App by	orov	ed	Μοι	usehc	old Co	onser	vators	s]		Appr	oval	date		15/0	06/18	8] F	Priori	ty	S	hould	
	ject	aims	5																		
		To ma acces				gns o	n gate	es ar	e in p	lace a	ind m	nainta	ined	to pr	eveni	t unai	uthori	sed p	arkin	g and	I
Det	aileo	d pro	ject	des	cript	ion															
[1. (Carry	out a	Idhoc	wee	kly m	onito	ring a	is pai	rt of pa	atrols	on th	ie site	ə.							
	2. I	dentif	y rea	ictive	repa	irs re	quire	d.													
		Ainor ordere								ouseho	old w	arden	is an	d vol	untee	ers. S	pecia	list re	pairs	are	
	4. (Carry	out a	ın anı	nual r	eviev	v rega	arding	g con	dition	and	updat	ed in	form	ation	as ar	nd wh	en ne	edeo	d.	
	5. F	Repla	ceme	ents v	vill de	pend	on th	neir c	ondit	ion an	d the	e revie	ew ca	rried	out e	each f	inanc	cial ye	ear.		
]	6. F	Remo	ve ar	ny gra	affiti c	or stic	kers a	and c	lean	when	nece	essary	' .								
INS	ERT	map MAP o ado	SHC	WIN				ess s	ign lo	ocatio	าร										
I																					

Pro	ject	ref o	ode	M	E06/0)3]		Pro	oject	t title	In	forma	ation	pane	ls						
Bri	ef de	escri	ptior	۱																	
Pro	vide	and	mair	ntain	infor	matio	on bo	ards	•]												
Pro lea		NH]	Deliv	vered	d by	N	W,V	OL,0	CON		udge ode	ət	4210)20 3	8871	Bu £s	Idge	t	[]
			Y	ears	acti	ve								Мс	onth	s act	ive				
18/ 19	19/ 20	20/ 21	21/ 22	22/ 23	23/ 24	24/ 25	25/ 26	26/ 27	27/ 28	А	М	J	J	A	s	0	N	D	J	F	М
Ap by	orov	ed	Μοι	usehc	old Co	onser	vator	s]		Appr	oval	date		15/0	06/18	5] F	Prior	ity	M	lust	
	ject	aims	6																		
Det	2. 3. 4 aile 1. 4 2. 4	To ma keep keep d pro Carry	aintain mate maint oject out a fy rea ty rea by a s	n par rials desa adhoc active irs wi speci	nels e used ice co cript : wee repa Il be o alist o	nsure to a h osts to ion kly m irs re carrie contra	e that nigh c o a m onito quire ed out actor.	they quality inimu ring a d.	are r / with im.	the si not a h n stror rt of p ouseh	nazaro ng var atrols	d to u ndalis on th	sers m an ne site	of the	e site athei	resis	stanc	e qua			
		map MAP	-		g inf	FORM	ΙΑΤΙΟ	DN P/	ANEI	L LOC	ATIC	NS									
Lin	ks to	o ado	litio	nal ir	nforr	natio	on														

Pro	ject	refo	code	Μ	E06/0	94]		Pro	oject	t title	V	Velcor	ne to	o Mou	seho	ld roa	adside	e sigr	ns]		
Bri	ef de	escri	ptio	า				_													
Pro	vide	and	mair	ntain	welco	ome t	о Мо	useho	old ro	oadsid	de sig	Ins									
Pro lea		N⊦	1]	Deliv	vered	d by	[N	IW,C	ON,	VOL		Budg code	et	4210)20 3	871	Bı £s	ıdge	t	[]
			Y	ears	activ	ve								Mo	onth	s ac	tive				
18/ 19	19/ 20	20/ 21	21/ 22	22/ 23	23/ 24	24/ 25	25/ 26	26/ 27	27/ 28	Α	М	J	J	A	S	0	N	D	J	F	М
	orov				old Co				20	Anni	ova	date		15/() 06/18		Prior	itv	S	 hould	
by							valor	J			ova	uait	•	10,0	50/10	j		i y		r iouic	
Pro	ject	aim	S																		
					ome : hold H			ain lo	catio	ons, m	nain r	oads a	and c	ar pa	ırks, i	nforn	ning t	he pı	ıblic t	hey a	re
		•			used ice co		•			h stroi	ng va	ndalis	sm ar	nd we	ather	resi	stanc	e qua	lities	helpi	ng to
		To pro hey a		the p	oublic	with	a goo	od firs	st im	pressi	on, p	erson	al to	Mous	seholo	d, info	ormin	g the	m of	where)
]																					
Det	aile	d pro	oject	des	cript	ion															
		To rev strate		igns	and p	orodu	ce ne	w on	es in	acco	rdano	ce with	n an i	emer	ging i	nforr	natior	n and	signa	age	
	2. I	nforn	natior	n inclu	uded	to be	easil	y upd	lated	I.											
	3. I	Кеер	the s	igns	clean	and	well r	nainta	aineo	d.											
	4. (Carry	out a	adhoc	weel	kly m	onito	ring a	is pa	rt of p	atrol	s on th	ne sit	e.							
Pro	ject	map	/pla	ns																	
INS	ERT	MAP	SHC	WIN	g we	LCO	М ТС) MO	USE	HOLE) RO	ADSIE	DE SI	IGN L	.OCA	TION	٧S				
Lin	ks to	o ado		nal II	nforn	natic	on														

Project specification produced Revised Page 90 of 172 14/11/17SM 31/05/18

Pro	ject	ref c	ode	Μ	E06/0)5		Pro	oject	: title	N	ature	Trail]							
Brie	ef de	escri	ptior	า																	
Pro	vide	and	mair	ntain	natu	re tra	ail ma	arker	s												
Pro lead		NH]	Deliv	vered	d by		IW,V	OL,0	CON		udge ode	et	4210	203	8871	Bu £s	Idge	t	[]
			Y	ears	activ	ve								Mo	onth	s act	ive				
18/ 19	19/ 20	20/ 21	21/ 22	22/ 23	23/ 24	24/ 25	25/ 26	26/ 27	27/ 28	A	М	J	J	A	s	0	N	D	J	F	М
App by	orov	ed	Μοι	useho	old Co	onser	vator	s]		Аррг	oval	date		15/0	06/18	5] F	Priori	ity	M	ust	
	ject	aims	5																		
	i 2. ł	nform	natior mate	n and erials	direc used	tions to a l	for vi nigh c	sitors quality	s. y with		on sit ng var							·			
Det	aile	d pro	ject	des	cript	ion															
[Detailed project description 1. Carry out adhoc weekly monitoring as part of patrols on the site.																				
		dentil				-		-	·	•											
	3. I	Repla	ce as	s and	wher	nec ו	essai	y dar	nage	ed Per	spex	identi	fying	disc	S.						
											old w outsc							list re	pairs	are	
	5. I	Remo	ve ar	ny gra	affiti c	or stic	kers	etc.													
Pro	ject	map	/pla	ns																	
INS	ERT	MAP	SHC	WIN	G NA	TUR	E TR	AIL W	/AYN	/ARK	ER P	OST I	LOCA	ΑΤΙΟ	NS						
Lin	ks to	o ado	lit <u>io</u>	nal iı	nf <u>orr</u>	natio	on														

Pro	ject	ref c	ode	M	E12/0	02]		Pro	oject	t title	B	andst	and c	lean	ing						
Brie	ef de	scri	ptior	۱																	
Bar	nd sta	and c	lean	ed																	
Pro lead		NH		Deliv	/erec	d by	N	IW,N	IPS,0	CON		Budge ode	et				Bເ £s	Idge	t	[]
			Y	ears	activ	ve								Мо	onth	s ac	tive				
18/ 19	19/ 20	20/ 21	21/ 22	22/ 23	23/ 24	24/ 25	25/ 26	26/ 27	27/ 28	Α	М	J	J	Α	s	ο	N	D	J	F	м
App by	orov	ed	Μοι	usehc	old Co	onser	vator	s]		Appr	oval	date		15/0)6/18		Prior	ity	M	ust	
	ject aims 1. To clean the bandstand in accordance with the project specification.																				
	1. To clean the bandstand in accordance with the project specification.																				
	1. To clean the bandstand in accordance with the project specification. Detailed project description																				
Det																					
ļ				-			_				•										
			ontra icatio		may ı	lse s	uch n	netho	ds a	pprop	riate	to ach	ieve	the d	esire	ed sta	andaro	ds wit	hin th	ie	
	SPE	CIFIC	ATIC	ON TO	D AC	HIEV	E TH	E All	MS												
	C	lean	ing																		
										areas ne 30t											ıg
										swep appro			stains	s, dep	osits	s etc.	remo	oved a	and s	pot	
	C	bsce	ne ar	nd ho	moph	nobic	graff	iti to b	be re	s up to porteo report	d to S	uperv	ising	Offic	er im						of
	Т	he C	ontra	actor :	shall	unde	rtake	addit	iona	l clear	ning ii	n Apri	land	Sept	emb	er:					
				and s aintwo						wiped ces.	l clea	n and	left i	n a d	ry co	nditio	on, tal	king c	are n	ot to	
										rading and c					es sh	all be	e was	hed d	own	and	
	С		nfect							ng, the ner, bi											
	Т	he C	ontra	actor :	shall	unde	rtake	clear	nsing	in ac	corda	ince w	/ith th	ne sp	ecific	atior	າ.				
																	r			1	

Project specification produced Revised Page 92 of 172

14/11/17SM 31/05/18

Method of Assessment

Customer complaint levels

Monthly quality assessments

Contract monitoring inspections

Project map/plans

Links to additional information

Pro	ject	ref c	ode	M	E12/0)3]		Pro	oject	: title	Ba	andst	and r	naint	enan	ce					
Bri	ef de	scri	ptior	n																	
Bar	nd St	and ı	main	tena	nce]															
Pro lea		NH]	Deliv	/ere	d by		IW,N	IPS,0	CON		udge ode	et	4210 &	20 2 208	1	Bu £s	Idge	t	[]
			Y	ears	acti	ve								Мс	onth	s act	ive				
18/ 19	19/ 20	20/ 21	21/ 22	22/ 23	23/ 24	24/ 25	25/ 26	26/ 27	27/ 28	A	М	J	J	A	S	0	N	D	J	F	М
Ap by	orov	ed	Μοι	usehc	old Co	onser	vator	s		Аррі	oval	date	-	15/0)6/18] F	Priori	ity		lust	
	ject	aims	5																		
Det	a 2. T aileo 1. C 2. C 3. I 4. N	is req o en: I pro Carry Carry Carry dentif	juired sure ject out p out a y rea repa	desc desc desc desc desc desc desc desc	an and ands cript amme : wee repa II be	d mai tand l ion ed ele kly m irs re	ntain look v ectricit onitol quire	to the vell m ty tes ring a d.	e des nainta ts to is pai	sired s ained the port rt of p	e fabri standa and is ower s atrols	ards w s able supply on th	vithin to be y box ne site	the c e use a requ	ontra d for	conc	ecific erts e	ation etc nealth	n and	safet	
Pro	ject	map	/pla	ns																	
Lin	ks to	ado	litio	nal ir	nforr	natio	on														
I																					

Pro	ject	ref c	ode	M	E41/0)1]		Pro	oject	title	F	Provide	and	main	itain i	main	paths	8]			
Bri	ef de	escri	ptior	า																	
Pro	vide	and	mair	ntain	main	path	าร.]														
Pro lea		ws	S]	Deliv	vered	d by		1W, C	GP,∖	VOL.		Budge code	et	0	Core]	Bu £s	dget		n/	a
			Y	ears	acti	ve								Мс	onthe	s act	tive				
18/ 19	9 20 21 22 23 24 25 26 27 28 A M J J A S O N D J F M Approved by Mousehold Conservators Image: Approval date Image: Approval date																				
Ap by	Approved Mousehold Conservators Approval date 15/06/18 Priority Must																				
Pro	Project aims																				
[1.]	Project aims																				
Det	aileo	d pro	ject	des	cript	ion															
		Mainta vhen			ognise	ed an	d ma	pped	mair	n footp	baths	s by cu	itting	back	encr	oach	ing ve	egeta	tion a	as and	Ł
		Carry ssues							s dui	ring pa	atrol	s acros	ss the	e site	and I	respo	ond to	repo	rted	path	
					-																
Pro	ject	map	/pla	ns																	
INS	ERTF	PATH	MAF	D																	
Lin	ks to	o ado	litio	nal iı	nforr	natio	on														

Pro	ject	ref c	ode	M	E41/0)2		Pro	oject	title	[F	Provide	e and	mair	ntain	secoi	ndary	path	s]		
Brie	ef de	escri	ptior	า																	
Pro	vide	and	mair	ntain	seco	ndar	y pat	ths.													
Pro lead		WS	S]	Deliv	vered	d by		1W, C	GP, ۱	VOL.		Budge code	et		[]		Bu £s	Idge		[]
			Y	ears	acti	ve								Мс	onth	s act	ive				
18/ 19	9 20 21 22 23 24 25 26 27 28 A M J J A S O N D J F M Approved Mousehold Conservators Approval date 15/06/18 Priority Should Should																				
App by	19 20 21 22 23 24 25 26 27 28 A M J J A S O N D J F M Approved Mousehold Conservators Approval date 15/06/18 Priority Should																				
Pro	ject	aims	5																		
[1.]	Project aims 1. To maintain access through the site by maintaining path side vegetation																				
Det	aileo	d pro	ject	des	cript	ion															
		Mainta and w				ed an	d ma	pped	seco	ondary	/ foc	otpaths	by c	utting	back	< enc	roach	ning v	egeta	ation a	is
		Carry ssues							s dui	ring pa	atrol	s acros	ss the	e site	and	respo	ond to	repo	rted	path	
]																					
Pro	ject	map	/pla	ns																	
Inse	ertm p	oath n	nap																		
Lin	ks to	o ado	litio	nal ir	nforr	natic	on														

Pro	ject	ref c	ode	Μ	E41 ()3		Pro	oject	title	C	yclew	ays a	and a	ccess	s for a	all				
Brie	ef de	escri	ptior	า																	
Mai	nten	ance	of c	ycle	ways	and	acce	ss fo	or all	route	es										
Pro lead		NH]	Deliv	vered	d by	N	IW,C	ON,	VOL		Budge ode	et	L.	2102	1	Bu £s	Idge	ł	[]
lea			Y	ears	activ	ve						oue			onthe	1					
18/	19/	20/	21/	22/	23/	24/	25/	26/	27/	A	М	J	J	A	S	0	N	D	J	F	М
19 Apr	20 Drov	21 ed	22	23	24	25	26	27	28											,	
by			Μοι	useho	old Co	onser	vators	S		Appr	oval	date	}	15/0	6/18		Priori	ity	M	ust	
Pro	ject	aims	5																		
[1. 1	Fo pro	ovide	a sa	fe en	vironr	nent	for cy	clists	6.											
	2. 1	Гo en	sure	level	surfa	cing	and o	pen a	acces	ss is p	orovid	ed for	acce	ess fo	or all i	route	s.				
	 To provide a safe environment for cyclists. To ensure level surfacing and open access is provided for access for all routes. 																				
Det	aileo	d pro	ject	des	cript	ion															
	 To ensure level surfacing and open access is provided for access for all routes. Detailed project description Liaise with Planning to ensure maintenance and upkeep of the hard surface and lighting is well maintained and any repairs needed are undertaken. 																				
		Fo ma chair a			l upke	eep a	ccess	s for a	all pa	thway	vs en:	suring	level	surfa	acing	is pr	ovide	ed for	safe	whee	I
												ss for evel is						nangii	ng an	d	
	4.	Cut v	egeta	ation	to be	conti	olled	by th	e us	e of a	glyp	nosate	e bas	ed he	erbici	de ap	oplica	tion.			
	5. (Carry	out a	annua	al flaili	ing of	cyclv	vays	to en	sure	overh	angin	ig veç	getati	on is	kept	to a	minim	num.		
	6. (Carry	out a	adhoc	wee	kly m	onito	ing a	s pai	rt of p	atrols	s on th	ne site	Э.							
	7. I	denti	fy rea	active	repa	irs re	quire	d.													
]					nce a rs are						out by	/ the N	Nous	ehold	ward	dens	and	/oluni	teers.		
Pro	ject	map	/pla	ns																	
INS	ERT	MAP	SHC	WIN	G CY	CLE	ROU	TES	AND	ACC	ESS	For A	ALL L	.OCA	TION	1S]					
l in	ks ta	ada	litio	naLiu	nforr	natio	n														
								F	Proje	ect sp	pecif	icatio	on pr	odu	ced		14	/11/1	7SN	Λ	

Project specification produced Revised Page 97 of 172

31/05/18

Project specification produced Revised Page 98 of 172

14/11/17SM 31/05/18

Pro	ject	ref o	ode	M	E44/0)1]		Pro	oject	title		ycle s	tands	s							
Bri	ef de	escri	ptio	า																	
Pro	vide	and	mair	ntain	cycle	e star	nds														
Pro lea		MF	I]	Deliv	vered	d by		IW,V	OL,I	NPSN		udge ode	et	4210	20 2	2090	Bu £s	Idge	t	[]
			Y	ears	activ	ve								Мо	onth	s aci	tive				
18/ 19	19/ 20	20/ 21	21/ 22	22/ 23	23/ 24	24/ 25	25/ 26	26/ 27	27/ 28	А	М	J	J	А	S	0	N	D	J	F	М
Apj by	orov	ed	Μοι	usehc	old Co	onser	vator	s]		Appr	oval	date		15/0)6/18		Prior	ity	S	hould]
	y [Mousehold Conservators] Approval date [15/06/18] Phonty [Should]																				
[
	2.	To ma	aintai	n cyc	le sta	nds t	o ens	ure t	hat th	ney ar	e not	a haz	ard t	o use	ers of	the :	site.				
	 To make sure that cycle stands on the site are in place and fit for purpose To maintain cycle stands to ensure that they are not a hazard to users of the site. Keep materials used to a high quality with strong vandalism and weather resistance qualities helping to keep maintenance costs to a minimum. 																				
Det	aile	d pro	oject	des	cript	ion															
[1.	Carry	out a	adhoc	wee	kly m	onito	ring a	is pai	rt of p	atrols	on th	e site	э.							
	2.	denti	fy rea	active	repa	irs re	quire	d.													
]		Minor ordere						by th	ne Mo	ouseh	old w	arden	is and	d volu	untee	ers. S	pecia	list re	pairs	are	
Pro	ject	map	/pla	ns																	
[
Lin	ks t	o ado	ditio	nal ir	nforn	natic	on														
Ι																					

Pro	ject	ref c	ode	M	H00/(01]		Pro	oject	t title	0	Coppic	e]								
Bri	ef de	scri	ptior	۱																	
Mai	nage	habi	itat, v	wood	lland	/scru	ıb by	copp	oicin	g.											
Pro lea	j d	ws	S]	Deliv	/ere	d by		1W, \	/OL.	•		Budg code	et		[]		Bu £s	Idge	t]
			Y	ears	acti	ve								Mo	onth	s act	tive				
[18/ 19	19 20 21 22 23 24 25 26 27 28 A M J J A S O N D J F Approved Mousehold Conservators Approval date 15/06/18 Priority Should															Μ					
App by	orov	ed	Μοι	useho	old Co	onser	vator	s]		Appr	ova	l date	•	15/0	06/18	;] F	Priori	ity	S	hould	
Pro	ject	aims	5																		
Det	Approved by Mousehold Conservators Approval date 15/06/18 Priority Should Project aims Coppice and thin selected woodland areas to allow in more light to increase flora diversity and create a varied tree age structure. Allow standard trees the light and space to mature Increase access to overgrown areas Reduce anti-social behaviour by opening up dense woodland Detailed project description Cut coppice regrowth on an 8 year rotation. Cut and clear bramble, bracken in coppiced woodland every 3 years using brushcutters. 																				
]	3. (Sut pa	atche	s of k	orami	ole or	i 6 ye	ar roi	tatior	٦.											
Pro	ject	map	/pla	ns																	
INS	ERT	WOC	DLA	ND C	OPP	ICIN	g ma	P													
Lin	ks to	ado	litio	nal ir	nforr	natio	on														

Pro	oject	ref c	ode	M	H03			Pro	oject	t title	٩]	Vatural	Reg	enera	ation]					
Bri	ef de	escri	otior	ו																	
Ma	nage	Hab	itat,	wood	dlanc	l, scr	ub, a	iding	g nat	ural r	ege	nerati	on.]								
Pro lea		ws	8]	Deliv	vered	d by	N	IW, ۱	/OL.	. [Budg code	et				Bu £s	Idge	t	[]
			Y	ears	acti	ve								Мс	onth	s act	tive				
18/ 19	9 20 21 22 23 24 25 26 27 28 A M J J A S O N D J F M Approved Mousehold Conservators Approval date 15/06/18 Priority Should																				
Ap by	prov	ed	Μοι	usehc	old Co	onser	vator	S		Appr	ova	l date		15/0)6/18		Prior	ity	S	hould]
Pro	oject	aims	\$																		
[1. 7	To allo	ow ar	nd en	coura	age th	ie nat	tural	regei	neratio	on of	native	e spe	cies .							
Det	aileo	d pro	ject	des	cript	ion															
		Cut ar																			
1	2. <i>I</i>	Allow	natur	al reg	genei	ration	of ha	abitat	s rati	her tha	an pl	anting	trees	s or o	ther	shrut	os and	d plar	nts.		
Pro	oject	map	/plai	ns																	
[
Lin	ks to	o add	litior	nal ir	nforr	natic	on														

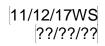
Pro	ject	ref c	ode	M	H04/0	01]		Pro	oject	title	G	lade r	nana	igeme	ent, n	nainta	ain			
Brie	ef de	scri	otior					_												
Mai	Maintain open glades. Budget Proj Maintain open glades.																			
	lead ws benvered by www, vol. code £s																			
	Years active Months active																			
18/ 19	19 20 21 22 23 24 25 26 27 28 A M J J A S O N D J F M															М				
App by	Approved by Mousehold Conservators Approval date 15/06/18 Priority Should																			
Pro	Project aims																			
1. 2.	1. To maintain and increase biodiversity in glades.																			
Det	Detailed project description																			
	 Maintain all recognised and mapped glades by cutting back encroaching woody vegetation every 3 years. Cut vegetation once a year in the Autumn and remove arisings, by brushcutting/raking or by Rytec cut and collect. Leave patches of bramble – cut on 4 year rotation. 																			
Pro	ject	map	/plar	าร																
[INS]	ERT	woc	DLA	ND G	ILAD	E MA	Ρ													
Lin	ks to	add	litior	nal ir	nforr	natic	n													

Pro	oject	ref o	code	M	H04/()2		Pro	oject	t title	G	Blade r	nana	gem	ent; c	reati	on				
Bri	ef de	escri	ptior	า																	
Cre	eate r	new v	wood	lland	glad	les.															
Pro lea		W	S]	Deliv	vered	d by		1W, \	/OL	. [Budge code	et		[]		Bı £s	Idge	t	n/	a
			Y	ears	acti	ve								Mo	onth	s act	tive				
18/ 19	19/ 20	20/ 21	21/ 22	22/ 23	23/ 24	24/ 25	25⁄ 26	26/ 27	27/ 28	А	М	J	J	А	s	0	N	D	J	F	М
Ap by	prov	ed	Μοι	iseho	old Co	onser	vator	s]		ova	date		15/0	06/18]	Prior	ity	S	hould]	
Pro	Project aims																				
1. 2.	1. To increase the area of glades at selected locations and to increase biodiversity.																				
Def	aile	d pro	oject	des	cript	ion															
					nd so aching				ades	s and t	to linl	k up e	xistin	g gla	des/a	acid g	grassl	and.			
Pro	oject	map	/plai	ns																	
INS	ERT	WOC	DLA	ND G	GLAD	E RE	STO	RATI	ON A	AND C	REA	TION	MAP)							
Lin	ks to	o ado	ditio	nal ii	nforr	natio	on														

Pro	ject	ref c	ode	M	H04/0	03		Pro	ojec	t title	P	avilior	n fire	brea	k]				
Bri	ef de	escri	ptior	1															
Ma	ntair	n pav	ilion	fire b	oreak	.]													
	Proj lead WS Delivered by MW, VOL. Budget code Budget £s In/a															a]			
Years active Months active																			
18/ 19 19/ 20 20/ 21 21/ 22 22/ 23 23/ 24 24/ 25 25/ 26 27/ 27 A M J J A S O N D J F															F	М			
Approved by Mousehold Conservators Approval date 15/06/18 Priority Must																			
Pro	Project aims																		
1.]																			
Def	aileo	d pro	ject	des	cript	ion													
										ees fro avilion									
Pro	ject	map	/plar	าร															
[
Lin	ks to	o ado	litior	nal ir	nforr	natic	on												


Pro	oject	ref c	ode	M	H08/(01		Pro	ject	title	D	ead a	nd de	ecayi	ng w	ood			
Bri	ef de	scri	otior	١															
Ma	nage	Hab	itat,	by m	anag	ging	dead	wood	d.]										
Pro lea	Proj lead WS Delivered by MW, VOL. Budget code Budget £s															[]			
	Years active Months active 18/ 19/ 20/ 21/ 22/ 23/ 26/ 27/																		
18/ 19	19 20 21 22 23 24 25 26 27 28 A M J J A S O N D J F N															М			
Ap by	Approved Mousehold Conservators Approval date 15/06/18 Priority Should															d]			
Pro	Project aims																		
	1. Maintain large wood and dead wood piles to maintain and enhance biodiversity.																		
Det	Detailed project description																		
	 If safe to do so, leave standing dying, dead and decaying dead wood, especially if exposed to the sun. Select a small number of trees to be ring-barked to create standing dead wood at appropriate locations. In mainly woodland areas create habitat piles of large pieces of cut, windblown wood and dead wood. 																		
Pro	oject	map	/plai	าร															
[
Lin	ks to	add	litior	nal ir	nforr	natic	on												

Pro	ject	ref c	ode	M	H12/(01]		Pro	oject	t title	M	aintai	in aci	d gra	sslar	nd					
Brie	ef de	scri	ptior	1																	
Mai	ntair	n Acio	d Gra	assla	nd.																
Pro lea		WS	S]	Deliv	/ered	d by		IW, \	/OL.			ludge ode	et		[]		Bu £s	dge	t	n/a	a
			Ye	ears	activ	ve								Мс	onth	s act	ive				
18/ 19	19/ 20	20/ 21	21/ 22	22/ 23	23/ 24	24/ 25	25/ 26	26/ 27	27/ 28	А	М	J	J	А	S	0	N	D	J	F	М
Approved by Mousehold Conservators Approval date 20/01/18 Priority Must																					
Pro	Project aims																				
	2. Maintain access to the acid grassland area.																				
	3. (Create	e sma	all are						5% to nen re			iodive	ersity	and	enco	urage	e see	d ger	minat	ion.
Pro	ject	map	/plar	าร																	
INS	ERT	GRA	SSLA	ND N	MAP																
Lin	ks to	o ado	litior	nal ir	nforr	natio	on														



Pro	ject	ref c	ode	M	414/0)1		Pro	oject	: title	R	estore	e Acio	d Gra	sslan	d]					
Brie	ef de	scri	otior	1																	
Res	tore	remr	nants	s of a	icid g	grass	land]													
Pro lead		ws	3]	Deliv	/erec	d by	N	IW, \	/OL.	[udge ode	et				Bu £s	Idge	t	n/a	a]
			Ye	ears	activ	ve								Мс	onthe	s act	ive				
18/ 19	19/ 20	20/ 21	21/ 22	22/ 23	23/ 24	24/ 25	25/ 26	26/ 27	27/ 28	А	М	J	J	А	S	0	N	D	J	F	М
Approved by Mousehold Conservators Approval date 15/06/18 Priority														ity	SI	nould]				
	Project aims																				
	1. To restore acid grassland areas to increase biodiversity																				
]	4. N	/lainta	ain wi	ith an	nual	Autui	mn cı	ut who	en re	store	d as p	er Mł	H12/C)1							
Pro	ject	map	/plar	าร																	
INS	ERT	GRA	SSLA	ND F	REST	ORA	TION	I MAF	2												
Lin	ks to	add	litior	nal ir	nforn	natic	on														

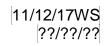
Pro	ject	ref c	ode	M	S00/0	01]		Pro	ojec	t title	La	aurel]								
Bri	ef de	scri	ptior	ı																	
.Ma	Manage species, tree, shrub Laurel																				
	Proj lead WS Delivered by MW, VOL, Budget code Budget £s																				
	Years active Months active 18/ 19/ 20/ 21/ 23/ 24/ 25/ 26/ 27/ 10/																				
18/ 19	19 20 21 22 23 24 25 26 27 28 A M J J A S O N D J F M															м					
Ap by	orov	ed	Μοι	useho	old Co	onser	vator	s]		Appr	oval	date		15/0)6/18]	Prior	ity	S	hould	
Pro	Project aims																				
[1.																					
Det	Detailed project description																				
]	1. [.'	Wher	n and	whe	re rec	quirec	l cut l	Laure	el ano	d remo	ove fro	om th	e site	e and	brus	h stu	mp tr	eat .			
Pro	ject	map	/plai	ns																	
Lin	ke to	ada	litio	nal iu	nforr	natio	a														
		aut				nauc															



Pro	ject	ref c	ode	M	S00/0)5]		Pro	oject	t title	In	ivasive	e Spe	ecies	Rem	oval,	Japa	anese	Knot	tweed]
Bri	ef de	scri	ptior	۱																	
MS	Man	age	Spec	cies,	tree,	shru	ıb, Ja	apan	ese	Knotv	veed	•]									
Pro lea		WS	6]	Deliv	/erec	d by	N	IW,				Budge ode	et				Bu £s	Idge	t	[]
			Ye	ears	activ	ve								Мс	onthe	s act	ive				
18/ 19	19/ 20	20/ 21	21/ 22	22/ 23	23/ 24	24/ 25	25/ 26	26/ 27	27/ 28	А	М	J	J	А	S	0	N	D	J	F	Μ
Ap by	9 20 21 22 23 24 25 26 27 28 Approved by Mousehold Conservators Approval date 15/06/18 Priority Should]					
Pro	y [Nousehold Conservators] Approvar date [15/06/18] Phonty [Should]																				
1. bioc	Project aims																				
Det	aileo	d pro	ject	des	cript	ion															
]					re rec e site.		l cut o	or spr	ay, v	with G	lypho	sate b	aseo	d herl	oicide	e, Jap	anes	e pla	nts ai	nd	
Pro	ject	map	/plai	าร																	
[
Lin	ks to	ado	litior	nal ir	nforn	natic	on														

Pro	ject	ref c	ode	M	S00/0	3		Pro	ojec	t title	ŀ	limala	yan E	Balsa	m]						
Bri	ef de	scri	ptior	۱																	
MS	Man	age	Spec	cies,	tree,	shru	ıb, H	imala	ayar	n Bals	am.]									
Pro lea		WS	6	Deliv	/erec	d by	N	IW,				Budge code	et				Bu £s	dge	t	[]
			Y	ears	activ	ve								Мс	onthe	s act	ive				
18/ 19	20 21 22 23 24 25 26 27 28 A M J J A S O N D J F M Approved Mousehold Conservators Approval date 15/06/18 Priority Should																				
Apj by	9 20 21 22 23 24 25 26 27 28 A M J J A S O N D J F M Approved Mousehold Conservators Approval date 15/06/18 Priority Should Should																				
Pro	y [Nousehold Conservators] Approvar date [15/06/18] Phonty [Should]																				
1. bioc	Project aims																				
Det	aileo	d pro	ject	des	cript	ion															
]					re rec n the		l cut (or spr	ay, v	with G	ilypho	osate t	ase	d hert	bicide	e, Hin	nalaya	an Ba	alsam	i plant	S
Pro	ject	map	/plai	ns																	
Lin	ks to	ado	litior	nal ir	nforn	natic	n														

Pro	ject	ref c	ode	M	S00/0)4		Pro	ojec	t title	[Sycan	nore								
Bri	ef de	scri	ptior	1																	
Ma	nage	spe	cies,	tree	, shru	ub, S	ycan	nore	.]												
Pro lea		WS	S]	Deliv	/ered	d by		1W, \	/OL	• [Budg code	et				Bı £s	ıdge	t	[]
			Ye	ears	activ	ve								Mo	onth	s aci	tive				
18/ 19	19/ 20	20/ 21	21/ 22	22/ 23	23/ 24	24/ 25	25/ 26	26/ 27	27/ 28	А	М	J	J	А	s	0	N	D	J	F	М
19 20 21 22 23 24 25 26 27 28 Approved																					
Pro	by [Mousehold Conservators] Approval date [15/06/18] Prionty [Should]																				
1. cutt 2.	Project aims 1. Prevent Sycamore from dominating woodland under-storey habitat resulting in a loss biodiversity by cutting and removing young plants.																				
Det	aileo	d pro	ject	des	cript	ion															
			ad h possi		asis, (cut ar	nd rei	nove	Syc	amore	e see	edlings	and	saplii	ngs a	and st	ump	treat	with a	a brus	h
Pro	ject	map	/plar	าร																	
Lin	ks to	ado	ditior	nal ir	nforr	natic	on														



Pro	ject	ref c	ode	M	S00/0	95]		Pro	ojec	t title	[]	Rhodo	den	dron]						
Bri	ef de	scri	ptior	1																	
MS	Man	age	Spec	cies,	tree,	shru	ıb, R	hodc	oden	dron.]										
Pro lea		WS	S] [Deliv	/erec	d by	N	IW,				Budge code	et				Bu £s	dge	t	[]
			Ye	ears	activ	ve								Мс	onthe	s act	ive				
18/ 19	19/ 20	20/ 21	21/ 22	22/ 23	23/ 24	24/ 25	25/ 26	26/ 27	27/ 28	А	М	J	J	А	S	0	N	D	J	F	М
Ap by	9 20 21 22 23 24 25 26 27 28 A M J J A S O N D J F M Approved by Mousehold Conservators Approval date [15/06/18] Priority [Should]																				
Pro	y [Modsenoid Conservators] Approvar date [15/06/18] Phonty [Should]																				
1. bioc	Project aims																				
Det	aileo	l pro	oject	des	cript	ion															
]			n and /e froi				l cut d	or spr	ay, v	with G	ilypho	osate b	ase	d hert	bicide	e, Rho	bobc	endro	on pla	nts ar	าd
Pro	ject	map	/plar	าร																	
[
Lin	ks to	ado	ditior	nal ir	nforn	natic	on														

Pro	ject	ref c	ode	M	H31/(01]		Pro	oject	t title	So	crub a	and tr	ee re	emova	al]					
Bri	ef de	scri	ptior	۱																	
Mai	nage	Hab	itat,	heat	h, by	scru	ıb/tre	e co	ntrol	.]											
Pro lea		WS	S]	Deliv	/ere	d by		IW, ۱	/OL.	. [udge ode	et		HLS]	Bu £s	Idge	t	[]
			Y	ears	acti	ve								Mo	onth	s act	tive				
18/ 19	19/ 20	20/ 21	21/ 22	22/ 23	23/ 24	24/ 25	25/ 26	26/ 27	27/ 28	A	М	J	J	А	s	0	N	D	J	F	М
App by	roject aims																				
Pro	 Approval date [15/06/18] Priority [Must] roject aims 1. Restore mapped heathland areas set out in the Higher Level Stewardship Agreement by clearing scrub and trees. 																				
Det	2. N t aileo 1. C 2. S 3. F 4. F 5. V	crub Mainta rees. d pro Cut an Stop r Stop r Stump Retair Remo When nighlig	and the ain and th	dese move wth b h a st ated i mall ti currer on p	prove cript scru y trea ump matur rees nt HL	e exis ion b, tre ating ginde re, lar and s S has	ting h es an cut st r. ndsca apling s finis	neath nd sap umps upe tr gs fro hed (land pling s with ees i 2022		rassla utting nosate thlanc es Hill if ado	dowr e-bas to co ditiona	n to n ed he	ear g erbici d area	roun de us as.	g bac d lev sing a	k enc el. a pain vs acr	tbrus	hing s h or r	scrub	/e
INS	ERT		THLA	ND N		EWA	RDSH	HIP H	IEAT	HLAN	ID MA	١P									
Lin	ks to	ado	litio	nal ir	nforr	natio	on														

Proj	ect	ref c	ode	Μ	H35/(01]		Pro	ojec	t title	H	umus	s Strip	ping]						
Brie	f de	escri	ptior	۱																	
Man	age	Hab	itat,	strip	ping	orga	nic la	ayer a	and	creati	ng b	are g	roun	d]							
Proj lead		WS	S]	Deliv	vere	d by		1W, \	/OL	,CON		Budg ode	et		HLS]	Bı £s	udge	t	[]
			Y	ears	acti	ve								Mo	onth	s ac	tive				
18/ 19	19/ 20	20/ 21	21/ 22	22/ 23	23/ 24	24/ 25	25/ 26	26/ 27	27/ 28	А	М	J	J	A	s	0	N	D	J	F	М
App by	Project aims															1					
	Approvar date [15/06/18] Phonty [Must]																				
Deta	Project aims 1. To implement the Higher Level stewardship Agreement requirement to have bare ground cover of																				
	a	a sma	all dig	ger, t	o ma	intain	and	incre	ase	import	ant a	nd rai	re so	litary	bee a	and	wasp	speci	es.		
Proj	ect	map	/plai	ns																	
INSE	RT	HEA	THLA	ND N	MAP																
Link	ks to	o ado	litior	nal ii	nforr	natio	on														

Pro	ject	ref c	ode	M	H39/(01		Pro	oject	title	В	rackei	n rem	noval]						
Bri	ef de	scri	otior	ì																	
Mar	nage	habi	tat, ł	neath	ו by ו	mana	aging	brad	cken	.]											
Pro lea		ws	S]	Deliv	/ered	d by	M	IW, \	/OL.	[ludge ode	et				Bu £s	dget	t	[]
			Ye	ears	acti	ve								Мс	onth	s act	ive				
18/ 19	19/ 20	20/ 21	21/ 22	22/ 23	23/ 24	24/ 25	25/ 26	26/ 27	27/ 28	А	М	J	J	Α	s	0	N	D	J	F	м
App by																					
Pro																					
Det	aileo 1. (2. H	ll bra o imp d pro	cken oleme ject acke ike of s pull	in the ent H desc n with ff and brack	ese a igher cript	ireas. Leve ion shcut	ter wi	wards	ship h there o woo	is lov	t requ v grov d area	habita uireme wing h as to fe preve	ents. leath	er or nabita	bare at pile	grou es.	nd, in	sum			
L		HEA1 HIGH				EWA	RDSH	HIP H	IEAT	HLAN	D MA	١P									
Lin	ks to	add	litior	nal ir	nforr	natio	n														

Pro	ject	ref c	ode	M	H39/0	02		Pro	oject	t title	R	otatio	nal co	omm	on go	orse o	cutting	3]			
Brie	ef de	scri	ptior	١																	
Rot	ation	al cu	ıtting	of g	orse	stan	ds or	n hea	athla	ind ar	eas t	o cre	ate a	age a	and s	truct	ural	diver	sity.]	
Pro lead		WS	6]	Deliv	/erec	d by	M	IW, \	/OL.	. [udge ode	et				Bu £s	dget		[]
			Ye	ears	activ	ve								Мо	onth	s act	tive				
18/ 19	19/ 20	20/ 21	21/ 22	22/ 23	23/ 24	24/ 25	25/ 26	26/ 27	27/ 28	A	М	J	J	А	S	0	N	D	J	F	М
App by	Approvar date [15/06/18] Phonty [Should]																				
Pro	Project aims Develop and maintain a diverse age a good balance between the ratio of gorse and other heathland																				
cons 2. of he 3. 4. Det	 Project aims 1. Develop and maintain a diverse age a good balance between the ratio of gorse and other heathland vegetation, especially heather, and to create a mosaic of healthy gorse stands of age and structural diversity to conserve and enhance biodiversity. 2. Adhere to Higher Level Stewardship Agreement (HLS) - Common Gorse should cover less than 50% of heathland areas 3. Reduce Fire risk by preventing gorse reaching the mature, leggy stage. 																				
Pro	ject	map	/plar	าร																	
See See Lin	Rota Heat High	tiona hland er Le	l Gor d Are evel s	se cu a Ma tewai	rdship	map o map natio															

Pro	ject	ref c	ode	M	H39/()3		Pro	ojec	t title		ommo	on go	orse r	emov	al					
Brie	ef de	scri	ptior	ì																	
Cut	ting a	and r	emo	val o	f Co	mmo	n go	rse ir	n he	ather	cove	red a	ireas	s.]							
Pro lead		ws	S]	Deliv	/ered	d by		IW, \	/OL	,CON		udge ode	et	COR	E,HL	S	Bu £s	Idge	t	[]
			Ye	ears	activ	ve								Mo	onth	s ac	tive				
18/ 19	19/ 20	20/ 21	21/ 22	22/ 23	23/ 24	24/ 25	25/ 26	26/ 27	27/ 28	A	Μ	J	J	А	S	0	N	D	J	F	М
App by	orov	ed	Μοι	isehc	old Co	onser	vators	s		Appr	oval	date		15/0	06/18]	Priori	ity	M	ust	
Pro	oject aims Develop and maintain a good balance between the ratio of gorse and other heathland vegetation,																				
2. 3. of h	 Project aims Develop and maintain a good balance between the ratio of gorse and other heathland vegetation, especially heather, to conserve and enhance biodiversity. Prevent Gorse from encroaching onto and out competing dwarf shrubs, especially heather Adhere to Higher Level Stewardship Agreement (HLS) - Common Gorse should cover less than 50% of heathland areas and dwarf shrubs (heather) should cover between 30% - 90% of designated heathland areas. Reduce Fire risk by preventing gorse reaching the mature, leggy stage. Increase access to heathland areas by managing encroaching mature gorse. 																				
	2. 8	Cut a Stump	nd re trea	move t cut	e gor: stem	se bu	n a br	ush, ı		s encr g a gly								sible.			
Pro	ject	map	/plai	าร																	
	Heat High					o maj)														
Lin	ks to	add	litior	nal ir	nforr	natic	on														
HLS	S Agre	eme	nt.																		
Pro See See Lin	1 2. S 3. L ject Heat High	Cut a Stump Leave map thland ler Le	nd re trea all W /plan d Are evel s	emove t cut : /este ns a Ma tewa	e gors stem rn Go p rdshij	se bu s with orse i o map	n a bri n situ	ush, ı										sible.			

Project ref code MH60/01 Project title Vinegar pond
Brief description
Maintain and enhance Vinegar pond
Proj lead NH Delivered by MW,VOL, CON Budget code 421020 3871 Budget £s
Years active Months active
18/ 19/ 20/ 21/ 22/ 23/ 24/ 25/ 26/ 27/ A M I I A S O N D I F M
Approved
by Mousehold Conservators Approval date 15/06/18 Priority Should
Project aims
1. To secure and maintain water levels providing good habitat for spawning frogs, newts and other aquatic species.
2. To provide a healthy environment for aquatic plants and invertebrates and improve diversity.
Detailed project description
1. To carry out any works needed to repair leaks.
2. Avoid the introduction of unsuitable non-native plant and animal species.
3. Encourage native non aggressive aquatic plants.
 Control and remove any aggressive aquatic vegetation and non-native species.
5. Control and remove any unwanted vegetation encroachment from marginal areas.
6. Clear debris i.e. sticks, logs plastic bottles etc.
7. Carry out adhoc weekly monitoring as part of patrols on the site.
8. Identify reactive repairs required.
9. Minor repairs will be carried out by the Mousehold wardens and volunteers. Specialist repairs are ordered through private specialist contractors.
Project map/plans
INSERT MAP SHOWING VINEGAR POND LOCATION
Links to additional information

Project specification produced Revised Page 119 of 172

Project ref code MH60/02 Project title Wildlife pond
Brief description
Maintenance and protection of wildlife pond
Proj NH Delivered by MW,VOL,CON Budget 421020 3871 Budget
Iead Milling Derivered by Milling code H21020 00711 £s Years active Months active
19 20 21 22 23 24 25 26 27 28 A M J J A S O N D J F M
Approved byMousehold ConservatorsApproval date15/06/18PriorityShould
Project aims
1. To secure and maintain water levels providing good habitat for spawning frogs, newts and other
aquatic species.
2. To provide a healthy environment for aquatic plants and invertebrates and improve diversity.
Detailed project description
1. To carry out any works needed to repair leaks.
2. Avoid the introduction of unsuitable non-native plant and animal species.
3. Encourage native non aggressive aquatic plants.
4. Control and remove any aggressive aquatic vegetation and non-native species.
5. Control and remove any unwanted vegetation encroachment from marginal areas.
6. Clear debris i.e. sticks, logs plastic bottles etc.
7. Carry out adhoc weekly monitoring as part of patrols on the site.
8. Identify reactive repairs required.
 Minor repairs will be carried out by the Mousehold wardens and volunteers. Specialist repairs are ordered through private specialist contractors.
Project map/plans
Links to additional information

Project specification produced Revised Page 120 of 172

Project specification produced Revised Page 121 of 172

Pro	ject	ref c	code	Μ	100/0 ⁻	1]		Pro	oject	t title	0)ff-site	Sch	ool ta	alks						
Bri	ef de	scri	ptior	า																	
Visi	t sch	ools	to te	ell the	em al	oout	Mou	seho	ld H	eath.]										
Pro lea		ws	5]	Deliv	vered	d by	N	1W.				Budge code	et		[]		Bu £s	Idge	t	[]
			Y	ears	acti	ve								Mo	onth	s act	tive				
18/ 19	19/ 20	20/ 21	21/ 22	22/ 23	23/ 24	24/ 25	25/ 26	26/ 27	27/ 28	Α	М	J	J	А	S	0	N	D	J	F	М
Ap by	pproved Mousehold Conservators Approval date 15/06/18 Priority Should]					
Pro	ject	aims	S																		
[1. C	Delive	er off	site s	choo	l talks	s whe	en req	luest	ed to	instil	a sen	se of	ⁱ pride	e and	own	ership	o of th	ne he	ath.	
]																			
Det	aileo	d pro	oject	des	cript	ion															
	1. C	Delive	er talk	s, as	semt	oles a	ind of	her a	ctivit	ies to	orga	nisatic	ons v	vhen	reque	ested					
D			/																		
Pro	ject	map)/plai	ns																	
Lin	ks to	o ado	ditio	nal ii	nforr	natio	on														
]																					

Pro	ject	ref c	ode	M	00/02	2		Pro	oject	t title	W	ebsite	Э								
Bri	ef de	scrip	otior	ì																	
То	main	tain a	an up	o to c	date	web	page	and	dev	elop	its eff	ectiv	enes	s ov	er th	e life	e of th	ne pla	an.		
Pro lea		POS	SM	Del	iver	ed b	y P	OSM	, MV	/		udge ode	et		[]					[]
			Ye	ears	acti	ve								Мо	onth	s act	ive				
18/ 19	19/ 20	20/ 21	21/ 22	22/ 23	23/ 24	24/ 25	25/ 26	26/ 27	27/ 28	A	М	J	J	A	S	0	N	D	J	F	М
Ap by																					
Pro	Project aims																				
1. 2.	Project aims1. To keep the website page up to date.																				
	• F • k • k n	Reviev dentif mprov nanag	w the y gap ve the geme	curre os in e use ent of	ent p the ir of G the h	rovisi nforma iIS to neath.	ation assis	and p at visit	orodu ors a	on and uce it. and al up to	so the		dens	and o	conse	ervato	ors in	relati	on to	the	
Pro	ject	map	/plar	າຣ																	
Lin	ks to	add	itior	nal ir	nforr	natio	on														

Pro	ject	ref o	:ode	M	10/0	1]		Pro	ject	t title	G	enera	l info	ormat	ion s	igns]				
Brie	ef de	escri	ptio	n																	
Prov	vide	and	mair	ntain	gene	eral ir	nform	natior	n sig	ns or	n site]									
Pro leac		N⊢	1]	Deliv	/ered	d by		IW,C	ON]		Budge ode	et	4210)20 (387 <i>°</i>	B £	udge s	et		.]
			Y	ears	acti	ve								Мо	onth	s ac	ctive				
18/ 19	19/ 20	20/ 21	21/ 22	22/ 23	23/ 24	24/ 25	25/ 26	26/ 27	27/ 28	A	М	J	J	A	S	0	N	D	J	F	М
App by	orov	ed	Μοι	usehc	old Co	onser	vator	s		Аррг	oval	date		15/0)6/18	8]	Prio	rity	S	houl	
	ject	aim	S																		
[1. ⁻	To pro	ovide	and	maint	tain s	ignag	e pro	vidir	ng acc	urate	and u	ıp to	date	site	info	rmatio	on to a	assist	peop	ole
	 To provide and maintain signage providing accurate and up to date site information to assist people visiting the site To ensure all new replacement information can be updated efficiently and economically. To ensure new signage is produced in accordance with the sites signage and information strategy once it is produced. 																				
	 To ensure all new replacement information can be updated efficiently and economically. To ensure new signage is produced in accordance with the sites signage and information strategy once it is produced. 																				
	3. To ensure new signage is produced in accordance with the sites signage and information strategy																				
	 To ensure new signage is produced in accordance with the sites signage and information strategy once it is produced. Keep materials used to a high quality with strong vandalism and weather resistance qualities helping to 																				
Det	once it is produced. 4. Keep materials used to a high quality with strong vandalism and weather resistance qualities helping to																				
		•		Ū	0					Ū	Ū	and ir	nterp	oretati	on s	trate	gy (
				s as r			g as j	ban o	r pat	rols o	n the	site.									
			•	active			auire	d.													
ł	5. I	Minor	repa	irs wi	Il be	carrie	d out			ouseh	old w	arden	is an	d vol	untee	ers. S	Speci	alist r	epair	s are	
]																			
Pro	ject	map	/pla	ns																	
INSE	ERT	MAP	SHC) WIN	g inf	ORN	IATIC	ON SI	GN I	LOCA	TION										
Link	ve tr	a ada	litio	nal ir	oforr	natio															
	13-10					maulu															
																	r			1	
									Re	ect sj viseo 124 o	b	icatic 2	on p	rodu	ced		14	4/11/ 31/	17SI ′05/1	1	

Project specification produced Revised Page 125 of 172

Pro	oject	ref c	ode	M	10/02	2		Pro	ojec	t title	0	Genera	l visit	tor er	nquiri	es					
Bri	ef de	escri	ptior	ı																	
То	deal	with	gene	eral e	enqui	ries,	com	plime	ents	and c	omp	plaints	.]								
Pro lea		NH		Deliv	/erec	d by		W				Budge code	et		[]		Bu £s	Idge	t	[]
			Ye	ears	activ	ve								Мо	onth	s act	ive				
18/ 19	19/ 20	20/ 21	21/ 22	22/ 23	23/ 24	24/ 25	25/ 26	26/ 27	27/ 28	A	М	J	J	A	S	0	N	D	J	F	М
Ap by																					
Pro	Project aims																				
	Project aims 1. To enable people to contact the Council with enquiries about the heath and be provided an informed response within corporate target timescales. Detailed project description																				
Det	aile	d pro	ject	dese	cript	ion															
	 Detailed project description Wardens will provide a verbal response when on site and face to face if they are able to. Include phone and internet contact details on the website Include phone and internet contact details on all site information signs. Include phone and internet details on all site leaflet information. Develop digital self serve as the preferred method for people contacting the council 																				
Pro	oject	map	/plai	าร																	
[
Lin	ks to	o ado	litior	nal ir	nforn	natic	on														
I																					

Project ref code [MI10/03]	Project title	Temporary r	management signs												
Brief description															
Provide temporary notices on giving visitors.	g details of mana	igement work	k and events happ	ening to inform											
Proj lead NH Delivered by	MW	Budget code	421020 3871 <mark>B</mark> L £s	ıdget											
Years active			Months active												
18/ 19/ 20/ 21/ 22/ 23/ 24/ 25/ 19 20 21 22 23 24 25 26	26/ 27/ 27 28 A	M J J	A S O N	D J F M											
Approved by Mousehold Conservato	rs Appro	val date	[15/06/18] Prior	ity Must											
Project aims															
1. Production of onsite temporary signage informing the public of management works, walks and events and health and safety advice.															
and health and safety advice. Detailed project description															
Detailed project description 1. To provide advice regarding health and safety issues.															
 The displaying of the mousehor implementation. 	 To inform the public of any works being carried out and the explanation for the work to improve their understanding of conservation management. The displaying of the mousehold heath byelaws when necessary for protection of the heath and their 														
4. To publicise impromptu local e	vents such a guide	ed walks etc.													
5. Informing the public of emerge	ncy works such as	s tree safety w	orks being carried o	ut.											
Information notifying the public parks restricting their access, p															
7. Onsite information relating to v	olunteer involvem	ent relating to	conservation based	interests.											
8. No parking signs and notices,	as and when requ	ired.													
Project map/plans															
Links to additional information															

Project specification produced Revised Page 128 of 172

Projec	ct ref coo	e M	120/04]		Projec	t title	G	eolog	ical t	rail							
Brief	descripti	on																
Mainta	ain the ge	ologica	al trail	and	asso	ciated	inform	ation										
Proj lead	NH	Deliv	vered	by	MV	V,CON	,VOL		udge ode	et	4210	20 3	871	Bu £s	Idge	t	[]
lead		Years	activ	е					ouc		Мс	onth	s act					
18/ 19			23/			26/ 27/		М	J	J	A	S	0	N	D	J	F	М
19 20 Appro	wed		24			27 28												
by	ĮVI	ouseho		nserva	ators]	Appr	ovai	Gate		15/0)6/18		Prior	ity	IVI	ust	
Projec	 To maintain the Earth Heritage Trail To promote the access and availability of the trail to the public, via leaflets and online 																	
	 To promote the access and availability of the trail to the public, via leaflets and online information. To maintain points of interest and way marker posts to ensure that they are not a hazard to 																	
	 To promote the access and availability of the trail to the public, via leaflets and online information. To maintain points of interest and way marker posts to ensure that they are not a hazard to users of the site. 																	
1	information. 3. To maintain points of interest and way marker posts to ensure that they are not a hazard to																	
Detail	ed proje	ct des	cripti	on														
1.	To provid Heath.	le a lea	aflet co	overing	g eigh	teen po	oints of	inter	est de	etailir	ng the	e geol	logica	al hist	tory o	f Mou	useho	ld
2.	Provide a	access	to a de	ownlo	adabl	e leafle	t from	the in	terne	t thrc	ough t	he N	orwic	h Cit	у Соι	uncil v	web p	age.
3.	To accor City Cou							y of th	ne Ea	rth H	eritag	je Tra	ail to	be fo	und c	on the	Norv	vich
4.	Maintain	and up	keep t	the wa	ay ma	rked po	osts to	be fo	und o	n site	e iden	tifyin	g the	poin	ts of i	ntere	st.	
5.	Replace	as and	when	nece	ssary	damag	ed Per	spex	identi	fying	disc	S.						
6.	Carry ou	t adhoo	: week	ly mo	nitorir	ig as pa	art of p	atrols	on th	ne sit	e.							
7.	Identify r	eactive	repair	rs req	uired.													
8.	Minor reported						louseh	old w	arder	is an	d volu	untee	ers. S	pecia	llist re	epairs	are	
]																		

Project map/plans

INSERT MAP SHOWING EARTH HERITAGE TRAIL POINTS OF INTEREST

Links to additional information

Pro	ject	ref c	code	M	120/0	5]		Pro	oject	t title	Ir	nterpre	etativ	e par	nels						
Brie	ef de	escri	ptio	n																	
		and and i				•	tion	pane	ls to	enha	ance	реор	le's v	visits	and	l incr	ease	und	ersta	anding	g of
Pro	j	NH		Deliv		1	N	W,C	ON,	VOL		Budge	et	4210	20 3	871		udge	t]
lead		l		ears			t		,		'	code		Ma	nth	s act	£s			L	1
18/	19/	20/	21/		23/	24/	25/	26/	27/												
19	20	21	21/ 22	23	23/ 24	24/ 25	26	20/ 27	27/ 28	A	М	J	J	A	S	0	Ν	D	J	F	М
App by	orov	ed	Мо	useho	old Co	onser	vators	3]		Аррі	ova	l date	•	15/0)6/18		Prior	ity	S	hould	I.]
Pro	ject	aims	S																		
	 To provide and maintain interpretation panels and for specialist site information. To provide signs in accordance with the emerging signage and information strategy To update information as and when required. 																				
	 To provide signs in accordance with the emerging signage and information strategy To update information as and when required. 																				
:	2. To provide signs in accordance with the emerging signage and information strategy																				
	 To provide signs in accordance with the emerging signage and information strategy To update information as and when required. To ensure all new replacement information is easily and practically updateable. 																				
	 To provide signs in accordance with the emerging signage and information strategy To update information as and when required. 																				
]																					
Det	aile	d pro	oject	des	cript	ion															
												ng Loo s Mou					ral H	istory	subj	ects	
:	2. I	Jser f	frienc	dly, in	clude	clea	r infor	matio	on as	s to wl	nere	you ar	e and	d hov	v to g	et the	ere.				
:	3	To en	cour	age e	duca	tion w	ith er	njoym	ient,	prote	ction	of the	site	and v	visito	r mar	nager	nent.			
	4. I	Highli	ght s	ite de	esigna	ation	of Loo	al Na	ature	Rese	erve a	and Gr	een l	Flag	Awar	d for	posit	ive fu	ture p	protec	tion.
	5. I	Provid	de a l	positi	ve firs	st imp	ressi	on by	pro	/iding	high	stand	ards	of int	erpre	etatio	nal m	ateria	al.		
	6. 3	Speci	al ne	eds f	riendl	y des	ign.														
	7	The ro	oll of	the M	louse	ehold	Heath	ר Con	serv	ators	and	displa	y of tl	he Mo	ouse	hold	Byela	IWS.			
Pro	ject	map)/pla	ns																	
INSI	ERT	MAP	SHC	OWIN	g in	ΓERP	RET		N PA	NEL	LOC	ATION	1								

Links to additional information

Pr	ojec	t ref o	code	M	120/0	6		Pro	ojec	t title	N	ature	trail]							
Br	ief d	lescri	ptior	۱																	
To	pro	vide. I	Maint	ain a	and p	oromo	ote th	ne na	ture	traui]										
Pr lea		NH	1]	Deliv	vere	d by		IW,∨	OL,	CON		Budg ode	et	4210)20 3	871	Bu £s	Idge	i]
			Y	ears	acti	ve								Мо	onth	s act	tive				
18/ 19	19/ 20		21/ 22	22/ 23	23/ 24	24/ 25	25/ 26	26/ 27	27/ 28	A	М	J	J	A	s	0	N	D	J	F	М
Αp by	pro	ved	Μοι	usehc	old Co	onser	vator	s		Appr	oval	date	•	15/0	06/18]	Prior	ity	M	ust	
Pr	 To provide a nature trail to enable visitors to learn about the site and what is special about it. To promote the nature trail to the public, via on site interpretation boards, hubs, panels and on line 																				
De																					
	1.	To pro trail v										tation	n of th	ne lon	ig and	d shc	ort wa	y mai	rked i	nature)
]	2.	Provid	de ac	cess	to a o	downl	oada	ble le	aflet	from	the ir	iterne	t thrc	bugh 1	the N	orwic	ch Cit	γ Cοι	uncil v	web p	age.
Pr	ojec	t map)/pla	ns																	
IN	SERT	Γ ΜΑΡ	SHC	WIN	G NA	TUR	E TR	AIL L	OCA	TION											
	nks	to ado	ditio	naLiu	oforr	natio	on														

Pro	ject	ref c	ode	M	120,0 ⁻	7]		Pro	oject	: title	Bi	odive	rsity	Trail]						
Bri	ef de	scri	ptior	۱																	
Info	orm v	isitor	s, ec	ducat	tion i	nforn	natio	n.]													
Pro lea		WS	6]	Deliv	vere	d by	C	ON,	MW	,]		udge ode	et				Bu £s	dget		ТВ	C]
			Y	ears	acti	ve								Мс	onth	s act	ive				
18/ 19	19/ 20	20/ 21	21/ 22	22/ 23	23/ 24	24/ 25	25/ 26	26/ 27	27/ 28	А	М	J	J	А	S	0	N	D	J	F	М
App by																					
Pro	Project aims																				
Det																					
Pro	ject	map	/plai	ns																	
Lin	ks to	o ado	litio	nal ir	nforr	natic	on														

Pro	ject	ref c	ode	Μ	160/0	1]		Pro	oject	: title	[E'	/ents]								
Brie	ef de	scri	ptio	า																	
Org	anis	ation	and	plar	ning	of e	vents	;]													
Pro lea		NH		Deliv	vere	d by		W				udge ode	et	4210 &)20 3 410	1	Bı £s	udge		£900	0.00
			Y	ears	acti	ve								Mo	onth	s ac	tive				
18/ 19	19/ 20	20/ 21	21/ 22	22/ 23	23/ 24	24/ 25	25/ 26	26/ 27	27/ 28	A	М	J	J	А	s	0	N	D	J	F	М
App by	orov	ed	Μοι	useho	old Co	onser	vator	s]		Аррі	oval	date		15/0	06/18		Prior	ity		Shoul	d]
Pro	ject	aims	8																		
	 Project aims To improve and widen the understanding of the local history and nature conservation management of the Heath. To increase use of the heath for events which benefit residents and visitors to the city. Detailed project description Mousehold Wardens to produce an events programme for the year. To provide an annual Band Concert programme To liaise with the Events Team to promote events throughout the course of the year. 																				
Det	 the Heath. 2. To increase use of the heath for events which benefit residents and visitors to the city. Detailed project description Mousehold Wardens to produce an events programme for the year. 																				
	2. T 3. T 4. T 5. E 5. E 7. T 7. T 8. T 9. V 10. T	To pro To liai The construction outsid or via Event To via To inc To inc To inc To inc To inc To inc To rec	ovide se w conse al' paa e the the (s tea ation ek fir lude and c in pa cord (an a ith the rvator arame agre Chair m to ancia local local local other rtners dates	nnua e Eve rs to eters eed pa and provie al sup resic Faun ship v	I Band ents T deleg witho aramo /ice (de no port f erts ar lents ar lents a a ano vith n	d Cor eam ate a ut add eters Chair tificat from I nd vo to vo d Flor ation	ncert to pro uthor dition will b unde tion o local lunted a sur al pro	program omotion al co e bro r the f all e group ers to er in r veys jects	ramm e eve the e nsent ought sche events os and b lead regula carrie	e nts th vents from to the me of s book d busi walks	rough team the M Mous deleg deleg deleg deleg deleg s, talk nitorin on ar e Hea	iout the to all louse sehol gatior o the es for s and ig of n anr art He	he co llow e hold ld Co n, if the com the d con moth mual b eritag	ourse event Cons nserv nere i mitte prom serva , Bat pasis. je We	s wh serva vator is ins e via otion ation , But	ich ar ators. s if th ufficie autor o of ev work terfly,	e with Even ere is ent tim matic vents shops	ts wi suff ne. ema	nich ar icient	time
Pro	ject	map	/pla	ns																	
]																					
Lin	ks to	o ado	litio	nal iı	nforr	natio	on														
Wel	osite																				

Project specification produced Revised Page 136 of 172

Pro	jec	t ref o	code	Μ	160/02	2]		Pro	oject	t title	G	uided	l wall	< proç	gramı	me					
Brie	ef d	escri	ptior	า																	
Deli	iver	y of a	n an	nual	guide	ed wa	alks	progi	amr	ne											
Pro lead		N⊦	1]	Deliv	vered	l by	N	IW				Budge ode	et	4210)20 3	3259	Bı £s	ıdge	t	[]
			Y	ears	activ	/e								Mo	onth	s act	tive				
18/ 19	19/ 20	20/ 21	21/ 22	22/ 23	23/ 24	24/ 25	25/ 26	26/ 27	27/ 28	A	М	J	J	A	S	0	N	D	J	F	М
App by	orov	/ed	Μοι	useho	old Co	onser	vator	s]		Appr	oval	date	•	15/0	06/18	;] F	Prior	ity	S	hould	1
	jec	t aim:	S																	[]	
	 oject aims To promote and widen the understanding of Mousehold Heath's history and nature conservation management. To increase involvement, understanding and enjoyment of the site for visitors and local community groups etc. Provide free events to attract low income families. 																				
	 To increase involvement, understanding and enjoyment of the site for visitors and local community groups etc. 																				
	groups etc.																				
Det	aile	d pro	oject	des	cript	ion															
	1.	Produ	ice ar	n ann	iual g	uided	walk	s pro	gran	nme.											
		To tai mana such a	geme	ent in	cludin	g the	pror	notior	n of p	bartne	rship										
	3.	Targe	et und	lersta	Inding	of s	oecie	s dep	ende	ent en	viron	ments	s and	the i	mpor	tance	e of th	neir m	ianag	lemer	nt.
	4.	Arran	ge se	eason	al inte	erest	s as v	vell a	s eai	rly mo	rning	, after	noor	n and	even	ning e	vents	s sucl	n as		
	• •	Dawn Moth Bat su Autun Butter	eveni urvey nn Fu	ing su s Ingi fa	urvey: orays	5	-	S													
		Provis aftern		of Cor	mmur	nity w	ildlife	work	shop	os in a	clas	sroom	n env	ironm	nent (am) :	and s	ite ex	plora	ition ii	n the
		Targe Herita										itional	lly pr	omote	ed ev	vents	such	as N	orwic	h Hea	art
	7.	To ree	cord	dates	, deta	ils , c	organ	iser a	ind n	umbe	r atte	nding	for a	all eve	ents.						

Project map/plans

Links to additional information

Link to annual guided walks programme on council web page

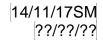
Pro	ject	ref c	ode	M	M20]		Pro	oject	t title	T	ools a	and e	quipn	nent]					
Brie	ef de	scri	otior	า																	
Acc	luire,	maii	ntain	tool	s, eq	uipm	ient.]													
Pro lea		ws	S]	Deliv	/ere	d by		IW,				Budg ode	et				Bu £s	ıdge	t	[]
			Y	ears	acti	ve								Mo	onth	s aci	tive				
18/ 19	19/ 20	20/ 21	21/ 22	22/ 23	23/ 24	24/ 25	25/ 26	26/ 27	27/ 28	A	М	J	J	A	S	0	N	D	J	F	М
App by																					
Pro	Project aims 1. Purchase tools and equipment as and when required within the budget.																				
	Project aims																				
	2. Maintain tools to a safe standard adhering to health and safety regulations/laws/policies.																				
Pro	ject	map	/plai	ns																	
[
Lin	ks to	add	litio	nal ir	nforr	natic	on														

Pro	ject	ref c	ode	M	P00/0	01		Pro	oject	title	[F	Patrol	site p	orese	nce						
Brie	ef de	scri	ptior	ı																	
Car	ry oı	ut pat	trollir	ng ind	cludii	ng up	ohold	ling t	he N	louse	hold	Heat	:h By	relaw	/S						
Pro		NH		Deliv	vered	d by	N	W				Budge	et		[]			ıdge	t	[]
lead		l			activ		L	1			C	ode		M	onth	6 90	£s			l	
18/	19/	20/	21/	22/	23/	24/	25/	26/	27/							5 au					
19	20	21	21/ 22	23	23/	24/ 25	23/ 26	20/ 27	28	A	М	J	J	A	S	0	N	D	J	F	Μ
App by	orov	ed	Μοι	useho	old Co	onser	vator	S		Appr	oval	date		15/0	06/18]	Prior	ity	N	lust	
Pro	ject	aims	5																		
	 To provide seven days a week cover helping visitors feel safe. Provide a swift response to site issues deterring antisocial behaviour and undesirable use of the site. 																				
	 Provide a swift response to site issues deterring antisocial behaviour and undesirable use of the site. To ensure a safe environment for public health and safety. 																				
Det	aileo	d pro	oject	des	cript	ion															
							geme romo				nt of	Mous	eholo	l Hea	ath, fo	ocusi	ing on	day	to da	У	
	2. 1	Fo pro	omote	e the	objec	tives	of th	e Mo	useh	old He	eath r	nanag	geme	nt pla	an.						
	3. F	Provic	de a p	point	of co	ntact	for th	e pub	olic o	n site											
	4. 1	Fo dis	stribut	te info	ormat	tion a	nd de	eal wi	th ge	eneral	enqu	iries.									
	5. E	Enfor	ce an	d upł	nold t	he M	ousel	nold H	leath	n byel	aws.										
	6. I	Monite	oring	of the	e Gro	ounds	Mair	itenai	nce c	contra	ct.										
	7. 1	Monite	or pri	vate	contra	actors	s rega	arding	g con	serva	tion n	nanag	jeme	nt an	d site	e ma	intena	ince a	and r	epairs	i-
	r		cycle	s, fire								ninal o workii								eter fu	ıture
Pro	ject	map	/pla	ns																	
[

Links to additional information

Project ref code					P00/0)2		Pro	ojec	t title	[F	Patrol site boundaries and hotspots											
Bri	Brief description																						
Ca	Carry out boundary and problem hotspot patrols including upholding the Mousehold Heath byelaws																						
Pro lea		N⊦	1]	Deliv	vered	d by	[N	MW]				Budget code						Budget £s					
Years active														Mo	onth	s ac	tive						
18/ 19	19/ 20	20/ 21	21/ 22	22/ 23	23/ 24	24/ 25	25/ 26	26/ 27	27/ 28	Α	м	J	J	A	s	ο	N	D	J	F	м		
Ap by	prov	Mousehold Conservators								Арр	roval	date		15/0)6/18	;] ;	Prior	ity	M	lust]			
Pro	ojec	taim	S																				
	 To provide seven days a week cover to patrol the site and identify any boundary encroachment issues, flytipping, or illegal or undesirable activities. 																						
	2. Provide a swift response to site issues deterring future issues.																						
	3.	. To ensure a safe environment for visitors.																					
1	4.	Prose	cute	perpe	etrato	rs wł	ien aj	oprop	riate	e and i	in the	public	c inte	rest.									
Detailed project description																							
	1.	 Wardens working split weeks to ensure 7 day a week presence except on occasions due to annual leave 													I								
	2. Fly tipping issues to be reported to Area management officers for initial investigation and passed to Environmental Protection team if sufficient evidence for a prosecution.)								
]	3.	Bound	dary e	encro	achm	nent is	ssues	to be	e pa	ssed t	o NPS	SN for	r inve	estiga	ition.								
Pro	ojec	t map)/pla	ns																			
[
Lin	ks t	o ado	ditio	nal ir	nforr	natio	on																
[3. D jec	Enviro Bound	dary e	ntal F encro ns	Protec	nent is	team	if suf	ficie	nt evic	dence	for a	pros	ecutio	on.	nvest	igatio	on and	d pas	sed to)		

Project ref code MS30/01 Project									oject	t title	[]	Maintain Bat Boxes										
Brief description																						
Ма	nage	spe	cies,	man	nmal	•]																
Proj lead WS Delivered by MW, CON. Budget code Budget £s											t	[]									
Years active														Mo	onth	s act	ive					
18/ 19	19/ 20	20/ 21	21/ 22	22/ 23	23/ 24	24/ 25	25/ 26	26/ 27	27/ 28	A	М	J	J	А	S	0	N	D	J	F	М	
Ap by	Approved Mousehold Conservators									Appr	ova	l date	9	[15/06/18] F			Priority			Should		
Pro	Project aims																					
1. Monitor and repair or replace bat boxes when required.																						
Detailed project description																						
 Visually check bat box condition once a year in the Autumn and carry out repairs when required. Keep bat box location map up to date. Replace boxes with IFF Schwegler bat boxes as recommended by Norwich Bat Group (see link below). 4. 																						
Project map/plans																						
Bat Box Location Map																						
Lin	ks to	o ado	litio	nal ii	nforr	natio	on															
	<u>)://\</u> ://ww				<u>m/1</u> 1	ff-sc	hwe	gler-	bat-	<u>box-</u>	<u>with</u>	-built	-in-w	<u>ood</u>	en-r	ear-	pane					



Project ref code RA06/01 Project title]	Mammal species list												
Brief description																						
Rec	Record sightings of mammals and maintain a site species list.																					
Proj lead WS Delivered by MW.											Budg code	et	[]				Budget £s]		
Years active												Months active										
18/ 19	19/ 20	20/ 21	21/ 22	22/ 23	23/ 24	24/ 25	25/ 26	26/ 27	27/ 28	A	М	J	J	A	s	0	N	D	J	F	М	
App by	Approved Mousehold Conservators A									Appr	ova	al date	•	[15/06/18] P			Priority			Should		
Proj	ject	aims	6																			
1. To keep a record of mammals seen on the site.																						
Deta	aileo	l pro	ject	des	cript	ion																
 To record and keep an up to date list of mammals seen on Mousehold Heath. Transfer new species seen onto species list. Receive ad-hoc sightings from the visiting public and record new species on site species list. To forward notable or rare mammal species recorded to the Norfolk Biodiversity Information Service (NBIS). 																						
Project map/plans																						
[I]																						
Link	ks to	ado	litior	nal ir	nforr	natio	on															
http:/	//ww	w.nbi	s.org	.uk/																		

Pro	oject	ref c	ode	R	412/0	1]		Pro	oject	t title	C	ommo	on bir	d ver	ารนร	(CBC	C) Tra	Insect	t Sur	vey	
Bri	ef de	escri	ptior	n																	
Un	derta	ke a	СВС	sur	vey																
Pro lea		WS	S]	Deliv	/ere	d by	Ν	1W,V	OL.]		Budge ode	et		[]		Bı £s	Idge	t	[]
			Y	ears	acti	ve								Мс	onth	s act	tive				
18/ 19	19/ 20	20/ 21	21/ 22	22/ 23	23/ 24	24/ 25	25/ 26	26/ 27	27/ 28	A	м	J	J	А	S	0	N	D	J	F	М
Ap by	Approved Mousehold Conservators Approval date 15/06/18 Priority Should																				
Pro	oject	aims	5																		
[1.]	Project aims To carry out CBC transect survey to monitor bird species and abundance on the site.																				
Det	aile	d pro	ject	des	cript	ion															
	2. (ome Collat	early e and	y mori d inpu	nings it dat	and a onto	eveni o the	ings. CBC	table	Э.		een M the No								-	BIS).
Pro	oject	map	/plai	ns																	
ICB	C Su	rvey	Trans	sect N	Лар																
Lin	ks to	o ado	litior	nal ir	nforr	natio	on														
http	://ww	w.nbi	s.org	<u>.uk/</u>																	

Pro	ject	ref c	ode	RA	\16/0	1		Pro	oject	t title	B	ird spe	ecies	list							
Bri	ef de	scri	ptior)																	
Red	cord	sight	ings	of bi	rds a	ind m	nainta	ain a	site	spec	ies li	st.									
Pro lea	oj d	WS	S]	Deliv	/erec	d by		1W,V	OL,(GP.		Budge ode	et		[]		Bu £s	Idge	t	[]
			Y	ears	activ	ve								Мо	onth	s act	tive				
18/ 19	19/ 20	20/ 21	21/ 22	22/ 23	23/ 24	24/ 25	25/ 26	26/ 27	27/ 28	A	М	J	J	А	s	0	N	D	J	F	М
Ap by	orov	ed	Μοι	isehc	old Co	onser	vator	s		Appr	oval	date		15/0)6/18		Prior	ity	S	hould]
Pro	ject	aims	5																		
[1.	٦	o ke	ep a	recor	d of b	oirds s	seen	on th	e site	Ð.											
Def	aileo	d pro	ject	des	cript	ion															
	s 2. F	pecie Recei	es list ve ac	I-hoc	sight	ings t	from	the vi	siting	g publi	ic an	on the d reco the No	rd ne	w sp	ecies	s on s	site sp	pecies	s list.		BIS).
Pro	ject	map	/plai	าร																	
[]																					
Lin	ks to	o ado	litio	nal ir	nforn	natic	on														
http	://ww	w.nbi	s.org	.uk/																	

Pro	ject	ref c	ode	R/	426/0	01]		Pro	oject	t title	R	eptiles	s spe	ecies	list						
Bri	ef de	scri	ptior	1																	
Red	cord	sight	ings	of re	ptile	s and	l mai	intair	nas	ite sp	ecies	s list.]								
Pro lea		WS	S]	Deliv	vere	d by	Ν	1W.				Budge ode	et				Bu £s	Idge	t	[]
			Y	ears	acti	ve								Мо	onth	s act	tive				
18/ 19	9 20 21 22 23 24 25 26 27 28 A M J J A S O N D J F M Approved Mousehold Conservators Approval date 15/06/18 Priority Should															М					
Apj by	19 20 21 22 23 24 25 26 27 28 A M J J A S O N D J F M Approved by Mousehold Conservators Approval date 15/06/18 Priority Should Should]					
Pro	ject	aims	5																		
[1.]	Project aims																				
Det	aileo	d pro	oject	des	cript	ion															
]	s 2. F	specie Recei	es list ve ac	i. I-hoc	sight	ings t	from	the vi	siting	eptiles g publi s seer	ic and	d reco	rd ne	w sp	ecies	s on s	ite sp	ecies	s list.		IS).
Pro	ject	map	/plai	ns																	
I																					
Lin	ks to	o ado	ditior	nal ir	nforr	natic	on														
http	://ww	w.nbi	is.org	.uk/																	

Pro	ject	ref c	ode	RA	42/0	01]		Pro	ojec	t title		Butterfly Survey			ation	(BC)), But	terfly	Mon	itoring	1
Brie	ef de	scri	ptior	١																	
Car	ry ou	ut Bu	tterfly	y Co	nser	vatio	n Su	rvey]												
Pro lea		ws	6	Deliv	/ere	d by		IW, \	/OL]		Budge code	et				Bu £s	Idge	t	[]
			Ye	ears	acti	ve								Мс	onthe	s act	tive				
18/ 19	19/ 20	20/ 21	21/ 22	22/ 23	23/ 24	24/ 25	25/ 26	26/ 27	27/ 28	A	М	J	J	A	S	0	N	D	J	F	М
App by	orov	ed	Μοι	isehc	old Co	onser	vator	S		Appr	ova	al date		15/0)6/18] F	Prior	ity	N	lust	
Pro	Approved Mousehold Conservators Approval date 15/06/18 Priority Must Project aims Project aims																				
[1.]	Project aims																				
Det		-	ject																		
	2. I 3. T	nput	all BN ward	/IS da	ata in	to BC	Trar	nsect	Wall	ker on	line	ly basis portal i the No	n Oc	tober							
Pro	ject	map	/plar	าร																	
INS	ERT	MOU	SEH	OLD	HEA	TH BI	MS N	IAPS													
Lin	ks to	o ado	litior	nal ir	nforr	natic	on														
http	://ww	w.nbi	s.org	.uk/																	
Lin	ks to	o ado	litior	nal ir				IAFS													

Pro	ject	ref c	ode	R	44/0	01]		Pro	oject	t title	M	oth tra	appin	ng sui	rvey]					
Bri	ef de	escri	ptior	ì																	
Red	cord	moth	is tra	ppeo	d and	l mai	ntain	a sit	e sp	ecies	list.]									
Pro lea		WS	S]	Deliv	/erec	d by	N	IW,V	OLS	GP.		udge ode	et				Bu £s	Idge	t	[]
			Ye	ears	acti	ve								Мс	onth	s act	tive				
18/ 19	19 20 21 22 23 24 25 26 27 28 A M J J A S O N D J F M Approved by Mousehold Conservators Image:															М					
Ap by	orov	ed	Μοι	isehc	old Co	onser	vator	s]		Appr	oval	date		15/0)6/18] F	Priori	ity	S	hould	
Pro	ject	aims	5																		
1.	Project aims																				
Det			oject																		
	s 2. 1	specie	es an ward	d kee	ep an	up to	date	list c	f mo	/s usir ths re es see	corde	d on t	the si	ite.							
Pro	ject	map	/plai	าร																	
[
Lin	ks to	o ado	ditior	nal ir	nforr	natic	on														
http	://ww	w.nbi	is.org	.uk/																	

Pro	ject	ref c	ode	R	446/0	1]		Pro	ojeci	t title	[Butter	ly Sp	ecies	list						
Bri	ef de	scri	ptior	۱																	
Red	cord	sight	ings	of bu	utterf	lies a	and n	naint	ain a	a site	spe	ecies I	ist.								
Pro lea		WS	6]	Deliv	vered	d by	Ν	1W,V	′OL,	GP		Budg code					Βι £s	ıdge	t	[]
			Y	ears	acti	ve								Mo	onth	s act	tive				
18/ 19	9 20 21 22 23 24 25 26 27 28 A M J J A S O N D J F M Approved Mousehold Conservators Approval date 15/06/18 Priority Should																				
Ap by	Approved by Mousehold Conservators Approval date 15/06/18 Priority Should																				
Pro	by Approvardate [15/06/18] Prionty Should																				
[1.]	Project aims																				
Det	aileo	d pro	ject	des	cript	ion															
	 Detailed project description To record and keep an up to date list of Butterflies seen on the site. Transfer new species seen onto species list. Receive ad-hoc sightings from the visiting public and record new species on site species list. To forward notable or rare Butterfly species seen to the Norfolk Biodiversity Information Service (NBIS). 																				
Pro	ject	map	/pla	ns																	
[
Lin	ks to	o ado	litio	nal ir	nforr	natic	on														
http	://ww	w.nbi	s.org	<u>.uk/</u>																	

Pro	ject	ref c	ode	R	446/0	2]		Pro	oject	t title	[Moth S	pecie	es list							
Bri	ef de	escri	ptior	ı																	
Red	cord	sight	ings	of m	oths	and	mair	ntain	a sit	e spe	cies	s list.									
Pro lea		WS	S]	Deliv	vered	d by	N	1W,V	OL,	GP		Budg code	et		[]		Bı £s	ıdge	t	[]
			Y	ears	activ	ve								Mo	onth	s act	tive				
18/ 19	9 20 21 22 23 24 25 26 27 28 A M J J A S O N D J F M Approved Mousehold Conservators Approval date 15/06/18 Priority Should																				
Ap by	Approved Mousehold Conservators Approval date 15/06/18 Priority Should																				
Pro	by Mousehold Conservators Approval date [15/06/18] Prionty Should																				
[1.]	Project aims																				
Det	aileo	d pro	ject	des	cript	ion															
	 Detailed project description 1. To record and keep an up to date list of Moths seen on the site. Transfer new species seen onto species list. 2. Receive ad-hoc sightings from the visiting public and record new species on site species list. 3. To forward notable or rare Butterfly species seen to the Norfolk Biodiversity Information Service (NBIS). 																				
Pro	ject	map	/plai	ns																	
[I]																					
Lin	ks to	o ado	litio	nal iı	nforr	natio	on														
http	://ww	w.nbi	s.org	<u> .uk/</u>																	

Pro	ject	ref c	ode	R	456/0)1]		Proje	ect title	9	Dra	gonfl	y sp	ecie	s list]					
Brie	ef de	scri	ptior	۱																	
Rec	cord	sight	ings	drag	onfli	es ar	nd ma	aintain	a site	spe	cies	list.]								
Pro lea		WS	S]	Deliv	vere	d by	N	IW, GF	P, VOL]	Bu co	dget de	1				Bı £s	ıdge	t		[]
			Y	ears	acti	ve								Мс	onth	s act	tive				
18/ 19	19/ 20	20/ 21	21/ 22	22/ 23	23/ 24	24/ 25	25/ 26		27/ 28 A	М	, ,	J	J	A	S	0	N	D	J	F	М
App by	Approved by Mousehold Conservators Approval date 15/06/18 Priority Should															[b					
Pro	by Mousehold Conservators Approval date [15/06/18] Priority [Should]																				
1.	Project aims 1. To keep a record of Odanata seen on the site.																				
Det																					
	 To keep a record of Odanata seen on the site. Detailed project description To record dragonfly species and abundance when carrying out BMS transects and record on the monitoring form. Transfer new species seen on site onto species list. Send odanata information to BMS. Receive ad-hoc sightings from the visiting public and record new species on site species list. To forward notable or rare odanata species seen to the Norfolk Biodiversity Information Service (NBIS). 																				
Pro	ject	map	/plai	ns																	
INS	ERT	BMS	MAP	S																	
Lin	ks to	ado	litior	nal ir	nforr	natic	on														
)://dra ://ww				uk/																

Pro	ject	ref c	ode	RA	456/0	2		Proj	ject	title	[[Damse	elfly s	pecie	s list]					
Brie	ef de	scri	ptior	١																	
Rec	cord	sight	ings	of da	amse	lflies	anc	l mair	itair	n a si	te sp	pecie	s list.]							
Pro lead		ws	S]	Deliv	/erec	d by	M	IW, G	P, \	/OL		Budg code					Bı £s	ıdge	t		[]
			Y	ears	acti	ve								Мо	onth	s ac	tive				
18/ 19	19/ 20	20/ 21	21/ 22	22/ 23	23/ 24	24/ 25	25/ 26		27/ 28	А	М	J	J	A	s	0	N	D	J	F	М
App by																[b					
Pro	by [Modsenoid Conservators] Approvar date [15/06/18] Phonty [Should]																				
1.																					
Det																					
	 To keep a record of Odanata seen on the site. Detailed project description To record damselfly species and abundance when carrying out BMS transects and record on the monitoring form. Transfer new species seen on site onto species list. Send odanata information to BMS. Receive ad-hoc sightings from the visiting public and record new species on site species list. To forward notable or rare odanata species seen to the Norfolk Biodiversity Information Service (NBIS). 																				
Pro	ject	map	/plai	าร																	
INS	ERT	BMS	MAP	S																	
Lin	ks to	ado	litior	nal ir	nforr	natic	on														
	<u>)://dra</u> ://ww			<u>.org.ı</u> .uk/	u <u>k/</u>																

Pro	ject	ref c	ode	R	466/0	1]		Pro	ojec	t title	0	Grassh	noppe	er spe	cies	list					
Bri	ef de	escri	ptio	า																	
Red	cord	sight	ings	of gr	assh	oppe	ers a	nd m	aint	ain a	site	speci	es lis	st.]							
Pro lea		WS	S]	Deliv	vered	d by		1VV, N	/OL	S, GF		Budg code	et		[]		Bı £s	Idge	t	[]
			Y	ears	acti	ve								Mo	onth	s act	tive				
18/ 19	19 20 21 22 23 24 25 26 27 28 A M J J A S O N D J F M Approved Mousehold Conservators Approval date 15/06/18 Priority Should															М					
Ap by	Approved Mousehold Conservators Approval date 15/06/18 Priority Should															I]					
Pro	y Mousehold Conservators Approval date [15/06/18] Priority [Should]																				
[1.]	Project aims To keep a record of grasshoppers seen on the site.																				
Def	aileo	d pro	ject	des	cript	ion															
	2. F 3. T	onto s Recei	specie ve ac ward	es list I-hoc nota	t. sight ble of	ings f r rare	from ⁻ gras	the vi	sitin	g publ	ic ar	ers see nd reco specie	ord ne	ew sp	ecies	s on s	site sp	pecies	s list.	seer	l
Pro	ject	map	/pla	ns																	
[]																					
Lin	ks to	o ado	ditio	nal ir	nforr	natic	on														
http	://ww	<u>w.nbi</u>	is.org	<u>.uk/</u>																	

Pro	ject	ref c	ode	R	466/0	2		Pro	ojec	t title	0	Cricket	s spe	ecies	list						
Bri	ef de	scri	ptior	ı																	
Red	cord	sight	ings	of cr	icket	s an	d ma	intair	nas	site sp	ecie	es list.]								
Pro lea		WS	S]	Deliv	vered	d by	N	1VV, \	/OL	S, GF		Budg code	et		[]		Bu £s	Idge	t	[]
			Y	ears	acti	ve								Mo	onth	s act	ive				
18/ 19	9 20 21 22 23 24 25 26 27 28 A M J J A S O N D J F M Approved by Mousehold Conservators Image: Approval date Image: Approval date																				
Ap by	Approved Mousehold Conservators Approval date 15/06/18 Priority Should																				
Pro	y [Mousehold Conservators] Approval date [15/06/18] Phority [Should]																				
[1.]	Project aims To keep a record of crickets seen on the site.																				
Def	aileo	d pro	ject	des	cript	ion															
	 Detailed project description 1. To record and keep an up to date list of crickets seen on the site. Transfer new species seen onto species list. 2. Receive ad-hoc sightings from the visiting public and record new species on site species list. 3. To forward notable or rare grasshopper and cricket species seen to the Norfolk Biodiversity Information Service (NBIS). 																				
Pro	oject	map	/pla	ns																	
[
Lin	ks to	o ado	litio	nal ir	nforr	natic	on														
http	://ww	w.nbi	s.org	<u>.uk/</u>																	

Pro	oject	ref o	code	RA	482/0	01]		Pro	oject	title	S	t Jame	es Hi	ll Bur	nblet	bee T	rans	ect Si	urvey	,]	
Bri	ef de	escri	ptior	ו																	
Re	cord,	Fau	na: C	Collec	ct Da	ita, o	ther	inver	tebra	ate, s	urve	y.]									
Pro lea		WS	S]	Deliv	/ered	d by		1W, \	/OLS	S.]		Budge ode	et		[]		Βι £s	Idge	t	[]
			Y	ears	activ	ve								Мс	onth	s act	tive				
18/ 19	19 20 21 22 23 24 25 26 27 28 A M J J A S O N D J F Approved ov Mousehold Conservators Approval date 15/06/18 Priority Should															М					
Ap by	19 20 21 22 23 24 25 26 27 28 A M J J A S O N D J F A Approved Mousehold Conservators															1]					
Pro	oject	aim	5																		
Mor	by [Mousehold Conservators] Approval date [15/06/18] Priority [Should]																				
Det	aileo	d pro	oject	des	cript	ion															
	2. (3. T	Collat	e and ward	d inpu	it dat	e onte	o Bee	walk	surv	ey on	line re	n St Ja ecordi rds to	ng fo	rms.	k Bio	odivei	rsity I	nform	atior	ı Serv	ice
Pro	oject	map	/plai	ns																	
St]	Jame	s Hill	Bum	blebe	e tra	nsect	t surv	ey ma	ар												
Lin	ks to	o ado	ditio	nal ir	nforr	natio	on														
			is.org		g.uk/	, 															

Pro	ject	ref o	ode	RA	\92/0	1		Pro	ojec	t title	•	NBMP	Bat	Field	Trar	sect	Surve	ey			
Brie	ef de	escri	ptior	า																	
Coll	lect o	data,	faun	na, ba	ats, s	urve	y.]														
Pro lead		WS	S]	Deliv	/ered	d by	N	/W, \	/OL	. [Budge code	et		[]		Bı £s	udge	t	[]
			Y	ears	activ	ve								Mo	onth	s ac	tive				
18/ 19	19/ 20	20/ 21	21/ 22	22/ 23	23/ 24	24/ 25	25/ 26	26/ 27	27/ 28	А	М	J	J	А	s	0	Ν	D	J	F	М
App by	orov	ed	Μοι	usehc	old Co	onser	vator	s]		Арр	rova	l date		15/0	06/18	3]	Prior	ity	S	Should	t
Pro	ject	aim	S																		
	1. 3	Surve	y, mo	onitor	and	recor	d bat	spec	ies.												
Det	aileo	d pro	oject	des	cript	ion															
	2. (Collat	e and	d inpu	it data	a onto	o NB		nline	reco	rding	form. sity Inf	orm	ation	Serv	ice (I	NBIS)				
Pro	ject	map	/plai	ns																	
IBat	Surv	/ey T	ranse	ect Ma	ар																
Lin	ks to	o ado	ditio	nal ir	nforr	natic	on														
			is.org bats.o		k/Su	rveys	.asp	x													

lead WS Delivered by MW, CON. code £s Years active Months active 18/ 19 20/ 20 21/ 21 22/ 22 23/ 23 24/ 25 25/ 26 27/ 27 28/ 28 A M J J A S O N D Approved by Mousehold Conservators Approval date 15/06/18 Priority Project aims 1. Survey, monitor and record bat species using bat boxes J J A S O N D Detailed project description Important description Important description Important description Important description Important description Important description																					
Bri	ef de	escri	ptior	۱																	
Co	llect	data,	faun	ia, ba	ats, s	surve	у.														
		WS	6]	Deliv	vere	d by	N	1W, C	CON	.]			et						t]
Brief description Collect data, fauna, bats, survey. MW, CON. Budget code Budget £s Proj lead WS Delivered by MW, CON. Budget code Budget £s Years active Months active Months active Budget £s State State 18/ 19/ 20/ 21 21/ 22 23/ 24 25/ 26 26/ 27 28/ A M J J A S O N D J F Approved by Mousehold Conservators Approval date 15/06/18 Priority Shouth Project aims 1. Survey, monitor and record bat species using bat boxes Image: Survey and make mit box repairs every 4 years. Image: Survey and make mit box repairs every 4 years. Image: Survey and make mit box repairs every 4 years. Image: Survey and make mit box repairs every 4 years. 2. To forward bat species seen to the Norfolk Biodiversity Information Service (NBIS). Image: Survey and make mit box repairs every 4 years.																					
			-			-				А	М	J	J	А	s	ο	N	D	J	F	М
	prov	ed	Μοι	useho	old Co	onser	vator	s		Appr	ova	l date	•	15/0	06/18]	Prior	ity	S	hould	1]
Pro	oject	aim	5																		
[1. 5	Surve	y, mo	onitor	and	recor	d bat	spec	ies u	ising t	bat b	oxes									
Det	taile	d pro	oject	des	cript	ion															
							or wi	th a b	at ha	andlin	g lice	ense, o	carry	out a	bat l	oox s	urvey	and	mak	e min	or
							en to	the N	lorfo	lk Bio	diver	sity In	forma	ation	Servi	ce (N	IBIS)				
Pro	oject	map	/plai	ns																	
Ba	t Box	Loca	tion N	Иар																	
Lin	ks to	o ado	litio	nal ir	nforr	natio	on														
	<u>)//\</u> ://ww				0m/1	ff-sc	hwe	gler-l	bat-	box-	with	-built	-in-w	<u>ood</u>	en-r	ear-	pane	<u>el</u>			


Pro	ject	ref c	ode	RF	-03			Pro	oject	t title	H	eathe	r cov	er an	d qua	ality r	nonit	oring]		
Brie	ef de	scri	ptior	۱																	
Col	lect o	data,	vege	etatic	on, m	onito	or, He	eathe	er												
Pro lea	lect data, vegetation, m j WS Delivered Years activ Years activ 19/ 20/ 21/ 22/ 23/ 20 21 22 23 24 Mousehold Co ject aims 1. To implement the Hig making visual assess through site meetings ailed project descript 1. To manage heath invasive gorse ar heather seeds in 2. By year 10 of the This should inclu of degenerate sta				d by		1VV, V	/OL,	, COI			et						t	[]	
			Y	ears	activ	ve								Мс	onth	s act	tive				
18/ 19	d Years active Years active 19/ 20/ 21/ 22/ 23/ 24 proved Mousehold Co oject aims 1. To implement the Hig making visual assess through site meetings				24/ 25	25/ 26	26/ 27	27/ 28	A	М	J	J	А	S	0	N	D	J	F	М	
App by	Mousehold Co oject aims 1. To implement the Hig						vator	s		Арр	roval	date		15/0)6/18]	Prior	ity	M	ust	
Pro	d Years activ Years activ 19/ 20/ 21/ 22/ 23/ 24 proved Mousehold Con oject aims 1. To implement the High making visual assess through site meetings through site meetings through site meetings through site meetings through site meetings additional assess through site meetings through site meetings additional assess through a set assess through a set assess through a set assess through a set as a set																				
Code Example a code Years active Years active Months active 18/19/19/20/21/22/23/24/25/26/27/28 A M J J A S O N D J Approved by Mousehold Conservators Approval date 15/06/18 Priority M Project aims Image: Colspan="6">Image: Colspan="6">Approval date Image: Colspan="6">Image: Colspan="6">Image: Colspan="6">Image: Colspan="6">Image: Colspan="6">Image: Colspan="6">Image: Colspan="6">Approval date Mousehold Conservators Approval date Image: Colspan="6">Image: Colspan="6" Image: Colspan		s and ken, llow	sent.																		
r					ΙΑΡ																
					/// (I																
Lin	ks to	ado	litio	nal ir	nforr	natio	on														

Pro	ject	ref c	ode	R	-16			Pro	oject	t title	T	ree Sp	pecie	s list]						
Bri	ef de	escri	ptior	ì																	
Col	lect I	Data,	, tree	, shr	ub, li	ist sp	ecie	s.]													
Pro lea	oj d	WS	S]	Deliv	/ere	d by		1W G	iP,V	OLS.		Budge ode	et		[]		Bu £s	Idge	t	[]
			Y	ears	acti	ve								Мс	onth	s act	tive				
18/ 19	19/ 20	20/ 21	21/ 22	22/ 23	23/ 24	24/ 25	25/ 26	26/ 27	27/ 28	A	М	J	J	А	s	0	N	D	J	F	М
Ap by	orov	ed	Μοι	isehc	old Co	onser	vator	s		Appr	oval	date		15/0)6/18]	Prior	ity	S	hould	I]
Pro	ject	aims	5																		
[1.]	٦	Гo ke	ep a I	recor	d of t	rees (growi	ng or	the	site.											
Det	aileo	d pro	oject	des	cript	ion															
	2. F	specie Recei	es list ve ad	I-hoc	sight	ings f	from	the vi	siting	g publ	ic an	ng on t d reco Norfoll	rd ne	w sp	ecies	s on s	site sp	ecies	s list.		
Pro	ject	map	/plai	าร																	
[
Lin	ks to	o ado	ditior	nal ir	nforr	natic	n														
http	://ww	w.nbi	is.org	.uk/																	

Pro	ject	ref c	ode	R	-22/0	2		Pro	ojec	t title	N	lustar	d Gla	de flo	ower	surve	∋y				
Bri	ef de	escri	ptior	า																	
Col	lect o	data,	othe	er vas	scula	r pla	nts, s	surve	ey.												
		ws	6]	Deliv	vere	d by		1W, \	/OL]			et		[]				t	[]
	Collect data, other vascular plants, survey. Budget code Budget code Budget £s I Projlead WS Delivered by MW, VOL Budget code I Budget £s I Years active Years active Months active 19/19/20/21 22/21 22/23 24/25 26/27 27/28 A M J J A S O N D J F M Approved by Mousehold Conservators Approval date 15/06/18 Priority Should Should I Detailed project description																				
			-	-						A	м	J	J	Α	s	ο	N	D	J	F	М
	orov	ed	Μοι	usehc	old Co	onser	vator	s]		Арр	rova	date		15/0)6/18] F	Prior	ity	S	hould	
Pro	ject	aims	8																		
1.	٦	To rea	cord f	lowe	r spe	cies g	Irowir	ng on	the	site.											
Det	aileo	d pro	ject	des	cript	ion															
												Pond (Norfolk								NBIS)	
Pro	ject	map	/plai	ns																	
[
Lin	ks to	o ado	litior	nal ir	nforr	natic	on														
http	://ww	w.nbi	s.org	.uk/																	

Pro	ject	ref o	code	RF	-22/0	3		Pro	ojec	t title	S	St Jame	es H	ill flov	ver tr	anse	ct su	rvey			
Bri	ef de	escri	ptior	ı																	
Col	lect	data,	othe	er vas	scula	r pla	nts, s	surve	ey.												
Pro lea		WS	5]	Deliv	/ered	d by		1VV, N	/OL			Budge code	et		[]		Bı £s	udge	t]
			Ye	ears	activ	ve								Мо	onth	s ac	tive				
18/ 19	19/ 20	20/ 21	21/ 22	22/ 23	23/ 24	24/ 25	25/ 26	26/ 27	27/ 28	A	м	J	J	Α	s	0	Ν	D	J	F	М
App by	orov	ed	Μοι	isehc	old Co	onser	vator	s]		Арр	rova	l date		15/0	06/18		Prior	ity	S	houl	1
Pro	ject	aim	5																		
1.	1	Fo ree	cord f	lower	r spe	cies g	Irowir	ng on	the	site.											
Det	aileo	d pro	oject	des	cript	ion															
												ı St Jar Norfolk			sity Ir	nform	ation	Serv	ice (I	NBIS)	
Pro	ject	map	/plai	าร																	
St J	ames	s Hill	wildfl	ower	trans	ect s	urvey	/ map).												
Lin	ks to	o ado	ditior	nal ir	nforr	natic	on														
http	://ww	w.nb	is.org	<u>.uk/</u>																	

Proj	ect	ref c	ode	RF	-66			Pro	oject	t title	F	ungi S	peci	es Lis	st						
Brie	f de	scri	ptior	1																	
Colle	ect D	Data,	, fung	gi.]																	
Proj lead		WS	S]	Deliv	/ere	d by		1W,V	OL,0	GP			et				Bu £s	Idge	t	[]
			Ye	ears	acti	ve								Мс	onth	s act	tive				
18/ 19	19/ 20	20 21 22 23 24 25 26 27 28 A M J J roved Mousehold Conservators Approval date ect aims Approval date To keep a record of Fungi species on the site. iled project description To record and keep an up to date list of Fungi on the site. To Receive ad-hoc sightings from the visiting public and record						J	A	S	0	N	D	J	F	М					
App by	rove	description ct Data, fungi. WS Delivered by MW,VOL,GP Years active 9' 20' 21' 22' 23' 24' 25' 26' 27' A oved Mousehold Conservators Apple ot t aims Mousehold Conservators Apple ot t aims To keep a record of Fungi species on the site Ied project description To record and keep an up to date list of Fung Receive ad-hoc sightings from the visiting put To forward notable or rare Butterfly species st (NBIS).			Appr	oval	date		15/0)6/18]	Prior	ity	S	hould	1]					
Proj	ect	aims	S																		
[1.]	Т	o ke	ep a i	recor	d of F	ungi	spec	ies o	n the	site.											
1	. T 2. F 3. T	o rec Recei o for	cord a ve ad ward	and k I-hoc	eep a sight	an up tings f	from	the vi	siting	g publ	ic and	d reco	rd ne	w sp	ecies	on s	site sp	pecies	s list.		list.
Proj	ect	map	/plar	าร																	
[I																					
ſ					nforr	natio	on														



Obj	Presc	Heading	Code	Sub code	Proj code	Project	18/19	19/20	20/21	21/22	22/23	23/24	24/25	25/26	27/28
A	A1	Administration	AF Financial planning and recording	AF00 Finance, general	01	PREPARE ANNUAL BUDGET	x	х	x	х	x	х	х	х	x
А	A1	Administration	AF Financial planning and recording	AF00 Finance, general	02	BUDGET MONITORING	x	х	х	х	x	х	х	х	х
А	A5	Administration	AI Inspections and audits	AI00 Implement inspection, monitoring site integrity	01	GREEN FLAG AWARD		х	х	х	x	х	х	x	x
В	B9	Administration	AI Inspections and audits	AI30 Implement inspection, site safety	01	ANNUAL SITE SAFETY INSPECTION		х	x	х	x	х	х	x	x
В	B9	Administration	AI Inspections and audits	AI30 Implement inspection, site safety	02	TREE SAFETY INSPECTION	x	х	x	х	х	х	х	х	x
В	B9	Administration	AI Inspections and audits	AI30 Implement inspection, site safety	03	RISK ASSESSMENT		х	x	x	x	х	х	х	x
A	A1	Administration	AP Planning, plan preparation and revision	AP20 Prepare / revise plan, management plans	01	NEW MANAGEMENT PLAN								х	x
A	A1	Administration	AP Planning, plan preparation and revision	AP20 Prepare / revise plan, management plans	02	MANAGEMENT PLAN REVIEW	x	x	x	х	x	х	х	х	x
A	A1	Administration	AP Planning, plan preparation and revision	AP60 Prepare plan, annual work	01	ANNUAL WORK PROGRAMME	x	x	x	х	x	х	х	х	x
A	A1	Administration	AP Planning, plan preparation and revision	AP60 Prepare plan, annual work	02	ANNUAL WORK PROGRAMME MONITORING	x	х	x	х	x	х	х	х	x
A	A1	Administration	AP Planning, plan preparation and revision	AP80 Convene meeting, Site Management Committee / advisory group	01	MOUSEHOLD CONSERVATORS MEETING	x	x	x	x	x	х	х	х	x
A	A1	Administration	AP Planning, plan preparation and revision	AP80 Convene meeting, Site Management Committee / advisory group	02	MOUSEHOLD CONSERVATORS MANAGEMENT SUB GROUP MEETING	x	x	x	х	x	х	х	х	x
А	A2	Administration	AP Planning, plan preparation and revision	AP80 Convene meeting, Site Management Committee / advisory group	03	MOUSEHOLD CONSERVATORS ITINERANT	x	x	x	x	x	х	х	х	х
A	A4	Administration	AP Planning, plan preparation and revision	AP21 Prepare / revise plan, strategic planning	04	SIGNAGE AND INTERPRETATION STRATEGY					x				
A	A4	Administration	AP Planning, plan preparation and revision	AP21 Prepare / revise plan, strategic planning	05	ACCESS HUBS						х			
В	B6	Administration	AP Planning, plan preparation and revision	AP21 Prepare / revise plan, strategic planning	01	ACCESS MANAGEMENT INFRASTRUCTURE PLAN			x						
В	B6	Administration	AP Planning, plan preparation and revision	AP50 Prepare / revise plan, safety	01	VEHICLE ON SITE POLICY	х								
В	B7	Administration	AP Planning, plan preparation and revision	AP21 Prepare / revise plan, strategic planning	02	BENCH AND SEAT PROVISION		х							
В	B8	Administration	AP Planning, plan preparation and revision	AP21 Prepare / revise plan, strategic planning	03	VOLUNTEER STRATEGY							х		

Obj	Presc	Heading	Code	Sub code	Proj code	Project	18/19	19/20	20/21	21/22	22/23	23/24	24/25	25/26	27/28
В	B9	Administration	AP Planning, plan preparation and revision	AP50 Prepare / revise plan, safety	02	TREE SAFETY INSPECTION POLICY		х							
А	A1	Administration	AR Reports and general correspondence	AR01 Prepare report, project review, new projects	05	BRITANNIA CAR PARK REVIEW				х					
А	A1	Administration	AR Reports and general correspondence	AR20 Prepare report, annual progress	01	MOUSEHOLD CONSERVATORS ANNUAL REPORT	х	х	x	х	х	х	х	х	х
А	A1	Administration	AR Reports and general correspondence	AR60 Prepare report, other	00	MOUSEHOLD CONSERVATORS PROJECT APPROVAL AND RECORDING	х	х	x	х	х	х	х	х	х
A	A1	Administration	AR Reports and general correspondence	AR60 Prepare report, other	01	MOUSEHOLD CONSERVATORS QUARTERLY MANAGEMENT UPDATE	x	x	x	x	x	х	х	х	х
A	A1	Administration	AR Reports and general correspondence	AR60 Prepare report, other	02	MOUSEHOLD CONSERVATORS QUARTERLY BUDGET MONITORING REPORT	x	x	x	x	x	х	х	х	х
A	A1	Administration	AR Reports and general correspondence	AR60 Prepare report, other	03	MOUSEHOLD CONSERVATORS ANNUAL WORK PROGRAMME REPORT	x	x	x	x	x	х	х	х	х
А	A1	Administration	AR Reports and general correspondence	AR60 Prepare report, other	04	MOUSEHOLD CONSERVATORS PRECEPT REPORT	x	x	x	х	x	x	х	x	х
А	A3	Administration	AR Reports and general correspondence	AR01 Prepare report, project review, new projects	01	CAR PARK SURFACING REVIEW								x	
В	B4	Administration	AR Reports and general correspondence	AR01 Prepare report, project review, new projects	01	FORMAL AND INFORMAL SPORTS PROVISION REVIEW			x						
В	B5	Administration	AR Reports and general correspondence	AR01 Prepare report, project review, new projects	02	PUBLIC TOILET PROVISION REVIEW				х					
В	B7	Administration	AR Reports and general correspondence	AR01 Prepare report, project review, new projects	04	SEAT AND BENCH SPONSORSHIP SCHEME	x								
В	B1	Administration	AS Site and species safeguard, law enforcement & admin.	AS00 Protect site, legal action	00	LEGAL ENFORCEMENT ACTION	x	x	x	x	x	x	х	x	х
В	B1	Administration	AS Site and species safeguard, law enforcement & admin.	AS10 Protect site, visitor permit system	01	LICENCES AND PERMITS	x	x	x	х	x	x	х	x	х
А	A2	Administration	AT Training and management	AT00 Training and management, general	04	BEST PRACTICE VISITS	x	х	x	х	х	x	х	x	х
А	A3	Administration	AT Training and management	AT00 Training and management, general	01	STAFF 1:1s	х	х	x	х	х	х	х	х	х
A	A3	Administration	AT Training and management	AT00 Training and management, general	02	STAFF APPRAISAL	х	х	x	x	х	x	х	x	х
A	A3	Administration	AT Training and management	AT00 Training and management, general	03	STAFF DEVELOPMENT PLANS	x	x	x	x	x	x	х	x	x
А	A3	Administration	AT Training and management	AT40 Liaise / supervise staff / contractors	01	CONTRACT MONITORING/IMPROVEMENT NORWICHNORSE ENVIRONMENTAL	х	х	x	х	х	х	х	х	х

Obj	Presc	Heading	Code	Sub code	Proj code	Project	18/19	19/20	20/21	21/22	22/23	23/24	24/25	25/26	27/28
A	A3	Administration	AT Training and management	AT40 Liaise / supervise staff / contractors	02	CONTRACT MONITORING/IMPROVEMENT NPS NORWICH	x	x	x	x	x	х	х	х	х
A	A3	Administration	AT Training and management	AT40 Liaise / supervise staff / contractors	03	CONTRACT MONITORING EXTERNAL CONTRACTORS	x	x	x	x	x	х	х	х	x
В	B3	Administration	AT Training and management	AT00 Training and management, general	05	SAFEGUARDING CHILDREN AND VULNERABLE ADULTS	x	x	x	x	x	х	х	х	x
G	G1	Administration	AT Training and management	AT00 Training and management, general	06	VOLUNTEER DEVELOPMENT	x	x	x	x	x	х	х	х	x
G	G1	Administration	AT Training and management	AT50 Liaise / supervise volunteers	02	CORPORATE VOLUNTEERING	x	x	x	x	x	х	х	х	x
G	G1	Administration	AT Training and management	AT50 Liaise / supervise volunteers	01	GENERAL	x	x	x	x	x	x	х	х	х
G	G1	Administration	AT Training and management	AT50 Liaise / supervise volunteers	03	MOUSEHOLD DEFENDERS	х	x	x	х	х	х	х	х	х
G	G1	Administration	AT Training and management	AT50 Liaise / supervise volunteers	04	MOUSEHOLD HEATH MOUSKETEERS	x	x	x	х	х	x	х	х	x
G	G1	Administration	AT Training and management	AT50 Liaise / supervise volunteers	05	тсч	х	х	x	х	х	х	х	х	х
F	F1	Management	MC Manage cultural features	MC03 Manage cultural features, eathwork, by felling/cutting	02	ST WILLIAMS' CHAPEL - SCRUB/TREE REMOVAL	x	x	x	x	х	x	х	х	x
F	F1	Management	MC Manage cultural features	MC03 Manage cultural features, eathwork, by mowing	01	ST WILLIAMS' CHAPEL - VEGETATION REMOVAL	x	x	x	х	х	x	х	х	х
F	F2	Management	MC Manage cultural features	MC50 Manage cultural features, historic building structure	02	WORLD WAR II MEMORIAL PLAQUE	х	x	x	х	х	х	х	х	х
F	F3	Management	MC Manage cultural features	MC70 Manage cultural features, industrial archaeological	01	OLD QUARRIES	х	x	x	х	х	х	х	х	х
F	F3	Management	MC Manage cultural features	MC70 Manage cultural features, industrial archaeological	02	TRAM TRACK	х	x	x	х	х	х	х	х	х
F	F3	Management	MC Manage cultural features	MC81 Manage cultural features, historical landscape, felling/cutting	01	VIEW FROM MOTTRAM MEMORIAL	x	x	x	x	x	x	х	x	х
F	F3	Management	MC Manage cultural features	MC81 Manage cultural features, historical landscape, felling/cutting	02	BEECH DRIVE	х	x	x	х	х	х	х	х	х
F	F3	Management	MC Manage cultural features	MC81 Manage cultural features, historical landscape, felling/cutting	03	CAVALRY TRACK	х	x	x	х	х	x	х	х	х
с	C1	Management	ME Manage site infrastructure	ME01 Boundary structures	01	GATES, FENCING AND BARRIERS	х	x	x	х	х	х	х	х	х
С	C1	Management	ME Manage site infrastructure	ME01 Boundary structures	02	BOLLARDS	x	x	x	х	х	x	х	х	х

Obj	Presc	Heading	Code	Sub code	Proj code	Project	18/19	19/20	20/21	21/22	22/23	23/24	24/25	25/26	27/28
С	C1	Management	ME Manage site infrastructure	ME02 Other structures	01	BENCHES/SEATS/PICNIC BENCHES	x	x	x	x	х	х	х	х	x
с	C2	Management	ME Manage site infrastructure	ME04 Remove rubbish / maintain litter bins	01	LITTER PICKING	х	x	x	х	х	х	х	х	х
с	C2	Management	ME Manage site infrastructure	ME04 Remove rubbish / maintain litter bins	02	LITTER BINS	х	x	х	х	х	х	х	х	х
с	C2	Management	ME Manage site infrastructure	ME04 Remove rubbish / maintain litter bins	03	FLY TIPPING	х	х	х	х	х	х	х	х	х
С	C8	Management	ME Manage site infrastructure	ME12 Site buildings, maintain / improve	01	REMOVE GRAFFITI	х	x	x	x	х	х	х	х	x
С	C9	Management	ME Manage site infrastructure	ME12 Site buildings, maintain / improve	02	BANDSTAND CLEANING	x	x	x	x	x	х	х	х	х
С	C9	Management	ME Manage site infrastructure	ME12 Site buildings, maintain / improve	03	BANDSTAND MAINTENANCE	x	x	x	x	x	х	х	х	x
С	C3	Management	ME Manage site infrastructure	ME14 Site buildings, maintain / improve toilets	01	TOILET CLEANING	x	x	x	x	x	х	х	х	х
с	C3	Management	ME Manage site infrastructure	ME14 Site buildings, maintain / improve toilets	02	TOILETS MAINTENANCE - PROGRAMMED	x	x	x	x	x	х	х	х	х
с	C3	Management	ME Manage site infrastructure	ME14 Site buildings, maintain / improve toilets	03	TOILETS MAINTENANCE - REACTIVE	x	x	x	х	x	x	х	x	x
с	C4	Management	ME Manage site infrastructure	ME41 Provide / maintain paths	01	MAIN PATHS	x	x	x	x	x	х	х	х	x
с	C4	Management	ME Manage site infrastructure	ME41 Provide / maintain paths	02	SECONDARY PATHS	x	x	x	x	x	х	х	х	х
с	C4	Management	ME Manage site infrastructure	ME41 Provide / maintain paths	03	CYCLEWAYS AND ACCESS FOR ALL	x	x	x	x	x	х	х	х	х
с	C5	Management	ME Manage site infrastructure	ME44 Provide / maintain car parks	02	CAR PARK SURFACING	x	x	x	x	x	x	х	х	х
с	C5	Management	ME Manage site infrastructure	ME44 Provide / maintain car parks	01	CYCLE STANDS	x	x	x	x	x	х	х	х	х
с	C6	Management	ME Manage site infrastructure	ME70 Provide / maintain staff facilities, general	01	WARDEN OFFICE ACCOMMODATION	x	x	x	х	х	x	х	х	х
с	C6	Management	ME Manage site infrastructure	ME70 Provide / maintain staff facilities, general	02	WARDEN OFFICE ACCOMMODATION OPTIONS APPRAISAL			x						
F	F2	Management	ME Manage site infrastructure	MC50 Manage cultural features, historic building structure	03	BAND STAND	х	x	x	х	х	x	х	х	х
F	F2	Management	ME Manage site infrastructure	MC50 Manage cultural features, historic building structure	04	MOTTRAM MEMORIAL	x	x	x	х	х	x	х	х	х

Obj	Presc	Heading	Code	Sub code	Proj code	Project	18/19	19/20	20/21	21/22	22/23	23/24	24/25	25/26	27/28
F	F2	Management	ME Manage site infrastructure	MC50 Manage cultural features, historic building structure	01	PAVILION	x	x	x	x	x	х	х	х	х
н	H1	Management	ME Manage site infrastructure	ME06 Erect/maintain signs/interpretation boards	01	FINGER POSTS AND WAYMARKS	х	х	х	х	х	х	х	х	х
н	H1	Management	ME Manage site infrastructure	ME06 Erect/maintain signs/interpretation boards	02	GATE ACCESS RESTRICTIONS	х	x	х	х	х	х	х	х	х
н	H1	Management	ME Manage site infrastructure	ME06 Erect/maintain signs/interpretation boards	03	INFORMATION PANELS	х	х	х	х	х	х	х	х	х
н	H1	Management	ME Manage site infrastructure	ME06 Erect/maintain signs/interpretation boards	04	MOUSEHOLD HEATH WELCOME SIGNS	х	x	x	х	х	х	х	х	х
н	H2	Management	ME Manage site infrastructure	ME06 Erect/maintain signs/interpretation boards	05	NATURE TRAIL	х	x	x	х	х	х	х	х	х
Е	E1	Management	MH Manage habitat	MH00 Manage habitat, forest / woodland / scrub, by coppicing	01	COPPICE	х	x	x	х	x	х	х	х	х
Е	E1	Management	MH Manage habitat	MH03 Manage habitat, forest / woodland / scrub, aiding natural regeneration	01	NATURAL REGENERATION	х	x	x	х	х	х	х	х	х
Е	E1	Management	MH Manage habitat	MH04 Manage habitat, forest / woodland / scrub, maintaining ride/path/glade	01	GLADE MANAGEMENT, MAINTAIN	х	x	x	х	х	х	х	х	х
Е	E1	Management	MH Manage habitat	MH04 Manage habitat, forest / woodland / scrub, maintaining ride/path/glade	02	GLADE MANAGEMENT, CREATION	x	x	x	x	x	х	х	х	х
Е	E1	Management	MH Manage habitat	MH04 Manage habitat, forest / woodland / scrub, maintaining ride/path/glade	03	PAVILION FIRE BREAK	х	x	x	х	x	х	х	х	х
Е	E1	Management	MH Manage habitat	MH08 Manage habitat, forest / woodland / scrub, by managing dead wood	01	DEAD & DECAYING WOOD	х	x	x	х	х	х	х	х	х
Е	E2	Management	MH Manage habitat	MH12 Manage habitat, grassland, by mowing	01	MAINTAIN ACID GRASSLAND	х	x	x	х	х	х	х	х	х
Е	E2	Management	MH Manage habitat	MH14 Manage habitat, grassland, by scrub control	01	RESTORE ACID GRASSLAND	х	x	x	х	x	х	х	х	х
Е	E3	Management	MH Manage habitat	MH31 Manage habitat, heath, by scrub / tree control	01	SCRUB & TREE REMOVAL	х	x	x	х	x	х	Х	х	х
E	E3	Management	MH Manage habitat	MH35 Manage habitat, heath, by cultivation to acc leaching	01	HUMUS STRIPPING	x	x	x	x	x	х	х	х	x
E	E3	Management	MH Manage habitat	MH39 Manage habitat, heath, by other activities	01	BRACKEN REMOVAL	x	x	x	х	x	х	х	х	х
E	E3	Management	MH Manage habitat	MH39 Manage habitat, heath, by other activities	03	COMMON GORSE REMOVAL	x	х	x	х	х	х	х	х	х
E	E3	Management	MH Manage habitat	MH39 Manage habitat, heath, by other activities	02	ROTATIONAL CUTTING COMMON GORSE	x	x	x	x	x	х	х	х	x

Obj	Presc	Heading	Code	Sub code	Proj code	Project	18/19	19/20	20/21	21/22	22/23	23/24	24/25	25/26	27/28
E	E4	Management	MH Manage habitat	MH60 Manage habitat, open water / rivers, general	01	VINEGAR POND	х	x	x	х	x	x	х	x	x
E	E4	Management	MH Manage habitat	MH60 Manage habitat, open water / rivers, general	02	WILDLIFE POND	х	х	х	х	x	х	х	x	x
E	E5	Management	MH Manage habitat	MH29 Manage habitat, controlling invasive species, by other activities	01	LAUREL	х	х	х	х	x	x	х	x	x
E	E5	Management	MH Manage habitat	MH29 Manage habitat, controlling invasive species, by other activities	02	JAPANESE KNOTWWED	х	х	х	х	х	х	х	х	x
E	E5	Management	MH Manage habitat	MH29 Manage habitat, controlling invasive species, by other activities	03	HIMALAYAN BALSAM	х	х	x	х	x	х	х	x	х
Е	E5	Management	MH Manage habitat	MH29 Manage habitat, controlling invasive species, by other activities	04	SYCAMORE	х	х	x	х	x	х	х	x	х
E	E5	Management	MH Manage habitat	MH29 Manage habitat, controlling invasive species, by other activities	05	RHODODENDRON	x	x	x	x	x	х	х	x	х
Н	H4	Management	MI Information / education / interpretation / events	MI00 Inform stakeholders	01	OFF SITE SCHOOL TALKS	x	x	x	x	x	х	х	x	x
н	H3	Management	MI Information / education / interpretation / events	MI00 Inform stakeholders	02	WEBSITE	x	x	x	х	x	x	х	x	х
н	H3	Management	MI Information / education / interpretation / events	MI10 Inform visitors, onsite information	01	GENERAL INFORMATION SIGNS	х	х	х	х	х	х	х	х	x
н	H3	Management	MI Information / education / interpretation / events	MI10 Inform visitors, onsite information	02	GENERAL VISITOR ENQUIRIES	х	х	х	х	х	х	х	x	х
н	H3	Management	MI Information /	MI10 Inform visitors, onsite information	03	TEMPORARY MANAGEMENT SIGNS	х	х	х	х	х	х	х	x	х
н	H2	Management	MI Information / education / interpretation / events	MI20 Inform visitors, educational information	04	GEOLOGICAL TRAIL	х	х	х	х	х	x	х	х	х
н	H3	Management	MI Information / education / interpretation / events	MI20 Inform visitors, educational information	05	INTERPRETATIVE PANELS	х	х	х	х	х	x	х	х	х
н	H2	Management	MI Information / education / interpretation / events	MI20 Inform visitors, educational information	06	NATURE TRAIL	х	х	х	х	х	x	х	х	х
н	H2	Management	MI Information / education / interpretation / events	MI20 Inform visitors, educational information	07	BIODIVERSITY TRAIL	x	x	x	x	x	x	х	x	х
н	H6	Management	MI Information / education / interpretation / events	MI60 Provide/manage events	01	EVENTS	x	x	x	x	x	x	х	x	x
н	H6	Management	MI Information / education / interpretation / events	MI60 Provide/manage events	02	GUIDED WALKS PROGRAMME	x	x	x	x	x	x	х	x	x
В	B1	Management	ML Liasion with stakeholders	ML00 Liaise stakeholders, owners / occupiers	01	ZAKS RESTAURANT	x	x	x	х	x	x	х	x	х

Obj	Presc	Heading	Code	Sub code	Proj code	Project	18/19	19/20	20/21	21/22	22/23	23/24	24/25	25/26	27/28
В	B1	Management	ML Liasion with stakeholders	ML30 Liaise stakeholders, neighbours	01	BRITANNIA CAFÉ	х	x	x	х	х	х	х	х	х
В	B1	Management	ML Liasion with stakeholders	ML30 Liaise stakeholders, neighbours	02	RANGERS HOUSE	х	x	x	х	х	х	х	х	х
В	B1	Management	ML Liasion with stakeholders	ML40 Liaise stakeholders, local / national authorities	01	NORWICH AREA TRANSPORT STRATEGY	х	x	х	х	х	х	х	х	х
В	B1	Management	ML Liasion with stakeholders	ML40 Liaise stakeholders, local / national authorities	02	NORWICH CITY COUNCIL - AREA MANAGEMENT TEAM	х	x	x	х	х	х	х	х	х
В	B1	Management	ML Liasion with stakeholders	ML40 Liaise stakeholders, local / national authorities	03	NORWICH CITY COUNCIL - COMMUNITY ENABLING TEAM	x	x	x	x	x	х	х	х	х
В	B2	Management	ML Liasion with stakeholders	ML60 Liaise stakeholders, emergency services	01	NORFOLK CONSTABULARY	x	x	x	x	x	х	х	х	х
В	B2	Management	ML Liasion with stakeholders	ML60 Liaise stakeholders, emergency services	02	NORFOLK FIRE AND RESCUE SERVICE	x	x	x	x	x	х	х	х	х
В	B1	Management	ML Liasion with stakeholders	ML00 Liaise stakeholders, owners / occupiers	04	BRITISH GAS	x	x	x	x	x	х	х	х	х
F	F1	Management	ML Liasion with stakeholders	ML40 Liaise stakeholders, local / national authorities	05	HISTORIC ENGLAND	x	x	x	x	x	х	х	х	х
F	E3	Management	ML Liasion with stakeholders	ML40 Liaise stakeholders, local / national authorities	06	NATURAL ENGLAND	x	x	x	х	x	х	х	x	х
В	F1	Management	ML Liasion with stakeholders	ML40 Liaise stakeholders, local / national authorities	07	NORFOLK ARCHAEOLOGY SERVICE	x	x	x	x	x	х	х	х	х
G	G2	Management	ML Liasion with stakeholders	ML50 Liaise stakeholders, local community / groups	01	NORWICH FRINGE PROJECT	x	x	x	x	x	х	х	x	х
н	H5	Management	ML Liasion with stakeholders	ML70 Liaise stakeholders, media	01	PRESS	x	x	x	x	x	х	х	х	х
Н	H5	Management	ML Liasion with stakeholders	ML70 Liaise stakeholders, media	02	TV	x	x	x	x	x	х	х	х	х
С	C7	Management	MM Manage machinery and equipment	MM20 Acquire / maintain tools /equipment	00	TOOLS AND EQUIPMENT	x	x	x	x	x	х	х	х	х
В	B1	Management	MP Patrol	MP00 Patrol, boundaries	01	SITE PRESENCE	x	x	x	х	х	х	х	х	х
В	B1	Management	MP Patrol	MP00 Patrol, general	02	SITE BOUNDARIES AND HOTSPOTS	х	x	x	х	х	х	х	х	х
Е	E6	Management	MS Manage species	MS30 Manage species, mammal	01	BAT BOXES	х	x	x	х	х	х	х	х	х
E	E7	Recording	RA Record, fauna	RA06 Collect data, mammals, list species	01	MAMMALS SPECIES LIST	x	x	x	х	х	х	х	х	х

Obj	Presc	Heading	Code	Sub code	Proj code	Project	18/19	19/20	20/21	21/22	22/23	23/24	24/25	25/26	27/28
E	E7	Recording	RA Record, fauna	RA12 Collect data, birds, survey	01	CBC	х	х	х	x	x	х	х	х	х
E	E7	Recording	RA Record, fauna	RA16 Collect data, birds, list species	01	BIRDS SPECIES LIST	x	x	x	x	x	х	х	х	х
E	E7	Recording	RA Record, fauna	RA26 Collect data, herptiles, list species	01	REPTILES SPECIES LIST	x	x	х	x	x	х	х	х	х
Е	E7	Recording	RA Record, fauna	RA42 Collect data, Lepidoptera, survey	01	BUTTERFLY CONSERVATION SURVEY	x	x	x	x	x	х	х	х	х
E	E7	Recording	RA Record, fauna	RA44 Collect data, Lepidoptera, count / estimate / measure / census	01	MOTH TRAPPING	x	x	x	x	x	х	х	х	х
E	E7	Recording	RA Record, fauna	RA46 Collect data, Lepidoptera, list species	01	BUTTERFLY SPECIES LIST	x	x	x	x	x	х	х	х	х
E	E7	Recording	RA Record, fauna	RA46 Collect data, Lepidoptera, list species	02	MOTH SPECIES LIST	х	х	х	x	х	х	х	х	х
E	E7	Recording	RA Record, fauna	RA56 Collect data, Odonata, list species	01	DRAGONFLYSPECIES LIST	x	x	x	x	x	х	х	х	х
E	E7	Recording	RA Record, fauna	RA56 Collect data, Odonata, list species	02	DAMSEL FLY SPECIES LIST	x	x	х	x	x	х	х	х	х
Е	E7	Recording	RA Record, fauna	RA66 Collect data, Orthoptera, list species	01	GRASSHOPPER SPECIES LIST	x	x	x	x	x	х	х	х	х
Е	E7	Recording	RA Record, fauna	RA66 Collect data, Orthoptera, list species	02	CRICKET SPECIES LIST	x	x	x	x	x	х	х	х	х
E	E7	Recording	RA Record, fauna	RA76 Collect data, other insects, list species	01	SOLITARY BEES SPECIES LIST	x	x	x	x	x	х	х	х	х
E	E7	Recording	RA Record, fauna	RA76 Collect data, other insects, list species	02	SOLITARY WASPS SPECIES LIST	x	x	x	x	x	х	х	х	х
Е	E7	Recording	RA Record, fauna	RA82 Collect data, other invertebrates, survey	01	ST JAMES' HILL SOLITARY BEE & WASP SURVEY	x	x	x	x	x	х	х	х	х
E	E7	Recording	RA Record, fauna	RA92 Collect data, fauna, survey	01	NBMP BAT SURVEY	x	x	x	x	x	х	х	х	х
E	E7	Recording	RA Record, fauna	RA92 Collect data, fauna, survey	02	BAT BOX SURVEY	x	x	x	x	x	x	х	х	х
F	F4	Recording	RC Record cultural heritage	RC01 Collect data, archaeological	01	ST WILLIAMS CHAPEL	х	x	х	x	x	х	х	х	Х
F	F4	Recording	RC Record cultural heritage	RC10 Collect data, historic buildings	01	RANGERS HOUSE	х	х	х	х	х	х	х	х	Х
F	F4	Recording	RC Record cultural heritage	RC10 Collect data, historic buildings	02	PAVILION	x	х	х	x	x	x	х	x	х

Obj	Presc	Heading	Code	Sub code	Proj code	Project	18/19	19/20	20/21	21/22	22/23	23/24	24/25	25/26	27/28
F	F4	Recording	RC Record cultural heritage	RC20 Collect data, industrial archaeology	01	GENERAL	х	х	x	х	x	х	х	x	х
F	F4	Recording	RC Record cultural heritage	RC30 Collect data, historical landscapes	01	LANDSCAPE	х	х	х	х	х	х	х	x	х
Е	E8	Recording	RF Record, vegetation	RF22 Collect data, other vascular plants, survey	01	MUSTARD POND GLADE SURVEY	х	х	х	х	х	х	х	х	х
Е	E8	Recording	RF Record, vegetation	RF22 Collect data, other vascular plants, survey	02	ST JAMES' HILL SURVEY	х	х	x	х	х	х	х	х	х
Е	E8	Recording	RF Record, vegetation	RF03 Collect data, vegetation, monitor	01	HEATHER COVER AND QUALITY MONITORING	х	х	x	х	х	х	х	х	х
E	E8	Recording	RF Record, vegetation	RF16 Collect data, trees / shrubs, list species	01	TREE SPECIES LIST	x	x	x	x	x	х	х	x	х
E	E8	Recording	RF Record, vegetation	RF66 Collect data, fungi, list species	01	FUNGI SPECIES LIST	x	x	x	x	x	х	х	x	х
В	B1	Recording	RH Record, human interaction	RH35 Collect data, public use, trespass / theft / damage	01	ILLEGAL ACTIVITIES CRIME	x	x	x	x	x	x	х	x	х
В	B1	Recording	RH Record, human interaction	RH36 Collect data, public use, unplanned / undesirable activities	01	UNDESIRABLE ACTIVITY	x	x	x	x	x	x	х	x	х
В	B9	Recording	RH Record, human interaction	RH90 Collect data, other activities, general	01	CHEMICAL USE RECORDS	x	x	x	x	x	x	х	x	х
В	B9	Recording	RH Record, human interaction	RH90 Collect data, other activities, general	02	GOALPOST INSPECTIONS	x	x	x	x	x	x	х	x	х
G	G1	Recording	RH Record, human interaction	RH90 Collect data, other activities, general	05	VOLUNTEERS	x	x	x	x	x	x	х	x	х
н	H7	Recording	RH Record, human interaction	RH31 Collect data, public use, education	01	FOREST SCHOOLS	x	x	x	x	x	x	х	x	х
н	H7	Recording	RH Record, human interaction	RH31 Collect data, public use, education	02	ONSITE EDUCATIONAL VISTS	x	x	x	x	x	x	х	x	х
н	H7	Recording	RH Record, human interaction	RH90 Collect data, other activities, general	03	COUNCIL EVENTS	x	x	x	x	x	х	х	x	х
н	H7	Recording	RH Record, human interaction	RH90 Collect data, other activities, general	04	GUIDED WALKS PROGRAMME	х	х	x	х	x	х	х	х	х
н	H7	Recording	RH Record, human interaction	RH90 Collect data, other activities, general	02	WEBSITE USE	х	x	x	х	х	х	х	x	х
н	H3	Recording	RV Record, archive - general, photos, maps etc.	RV70 Create / manage GIS data	03	GIS DATA SETS	х	х	x	х	x	x	х	x	х