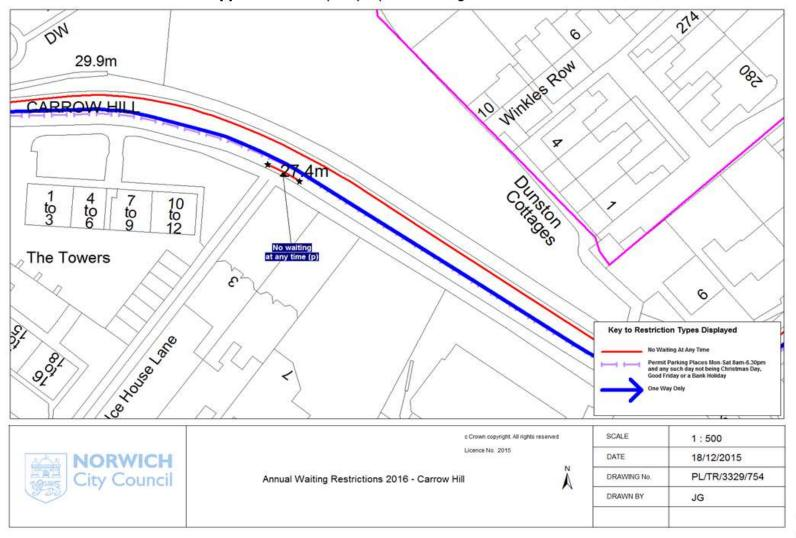
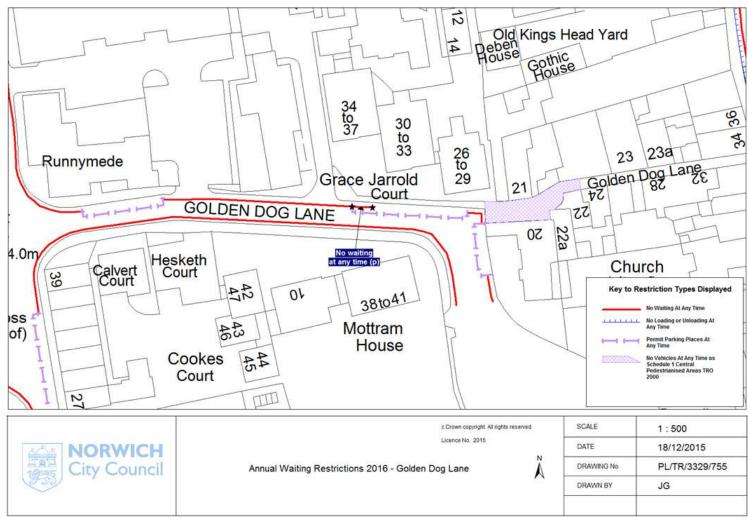


Appendix 2- Map of proposed changes to Barnard Road

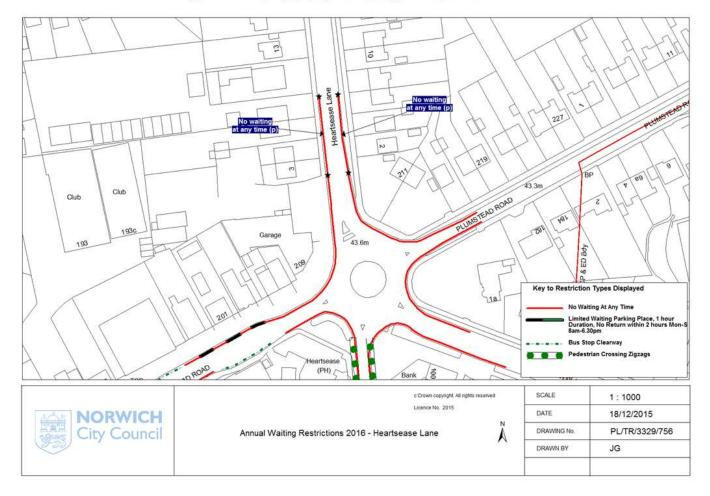


Appendix 3 - Map of proposed changes to Carrow Hill

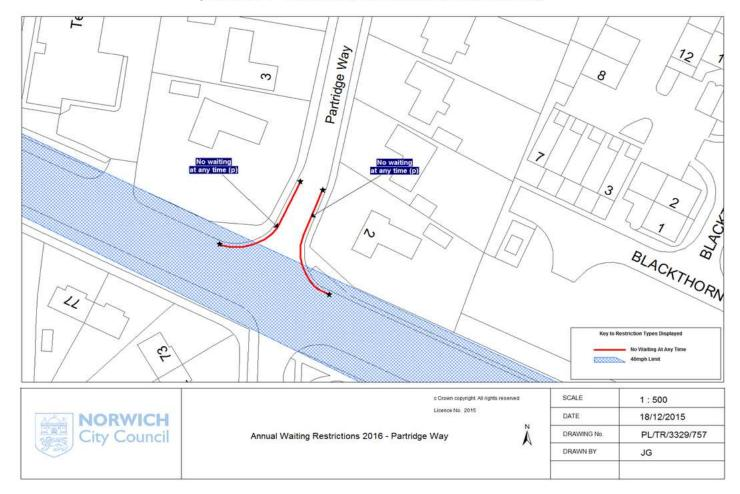


Appendix 4 - Map of proposed changes to Golden Dog Lane

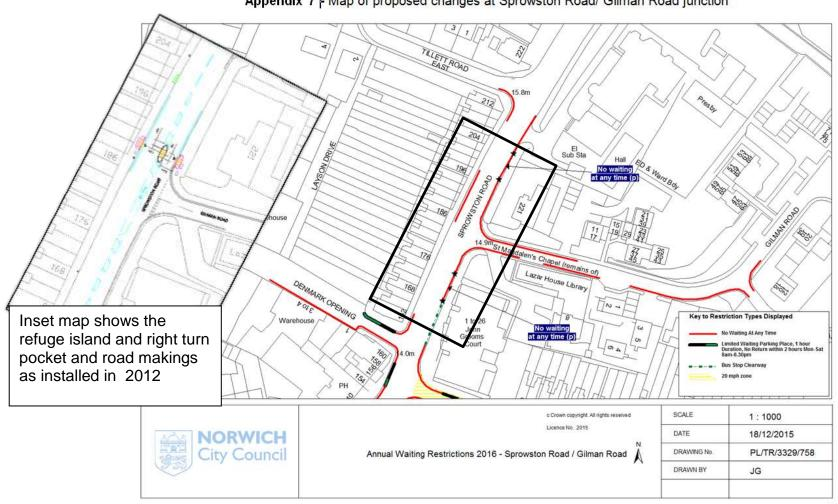
Page 9 of 15



Appendix 5 - Map of proposed changes to Heartsease Lane

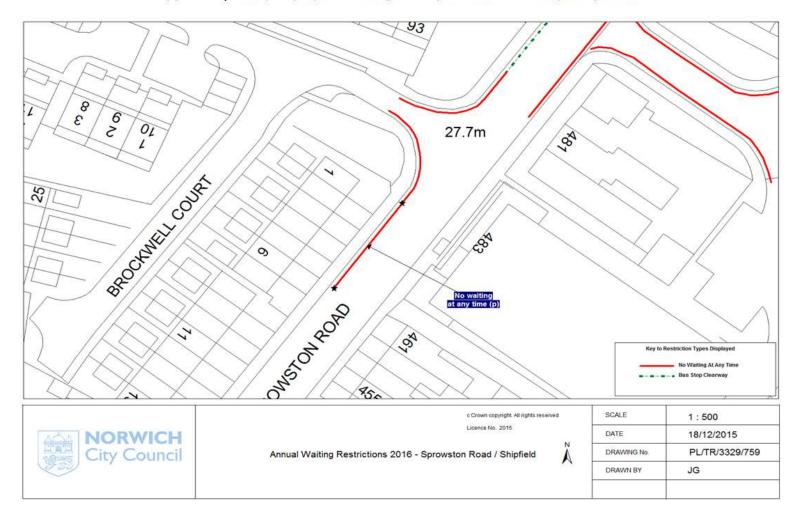


Appendix 6 - Map of proposed changes to Partridge Way

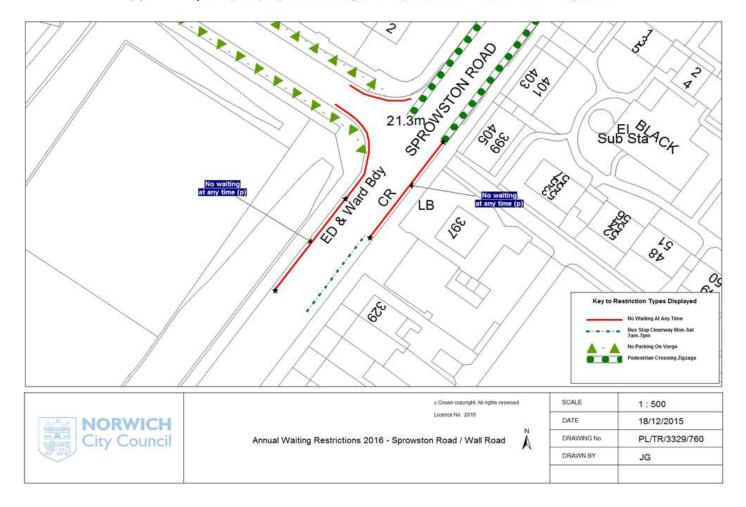


Appendix 7 - Map of proposed changes at Sprowston Road/ Gilman Road junction

10 110



Appendix 8 - Map of proposed changes at Sprowston Road/ Shipfield junction



Appendix 9 - Map of proposed changes at Sprowston Road/ Wall Road junction

